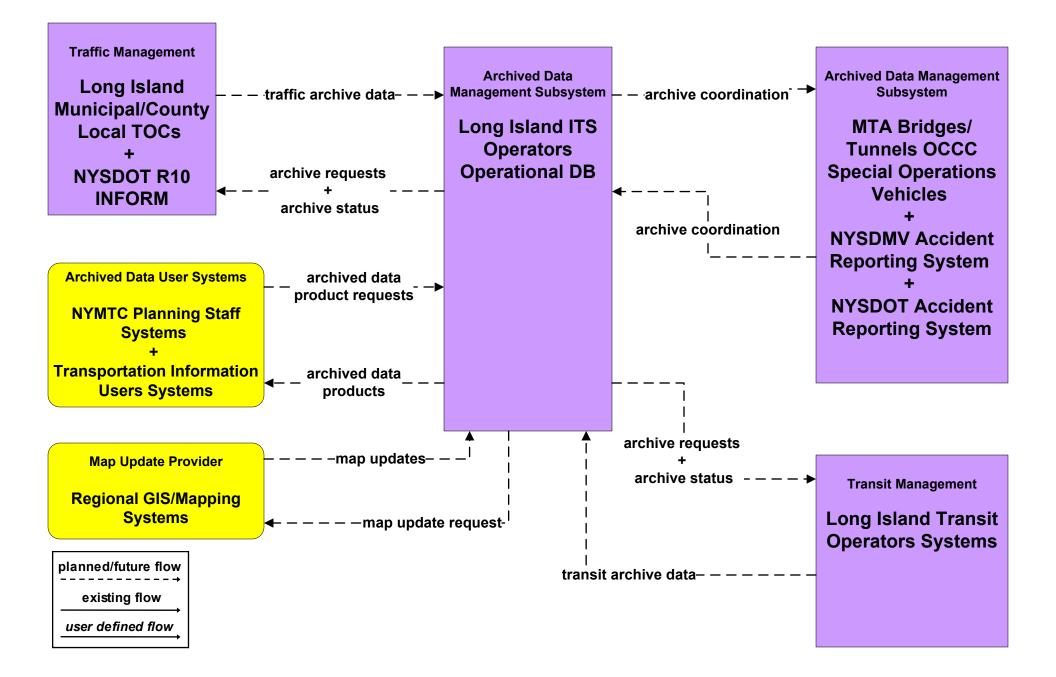
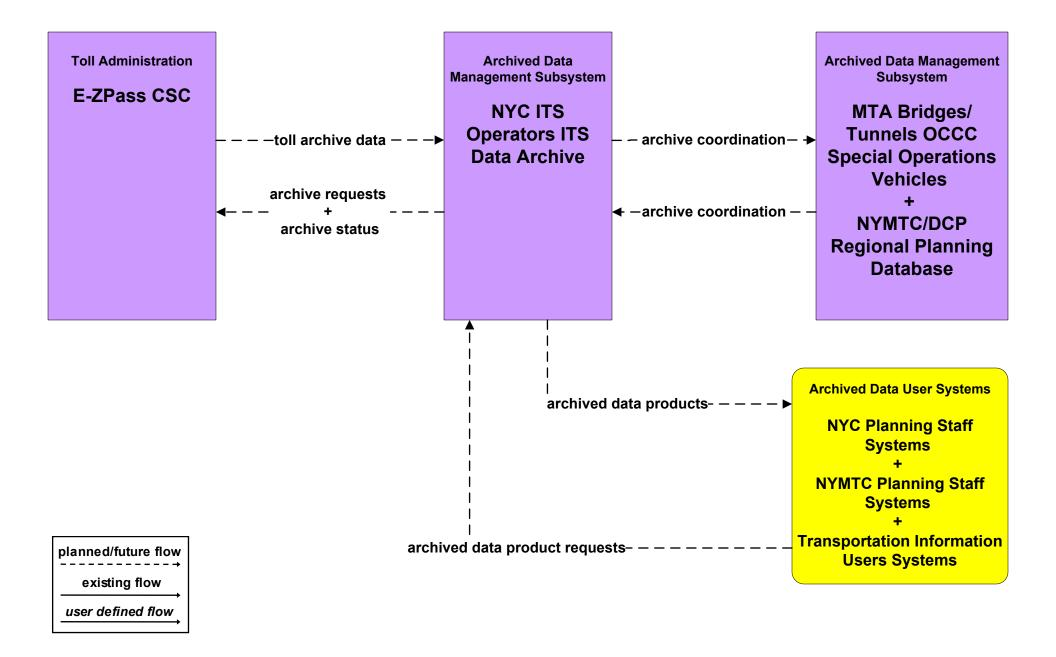
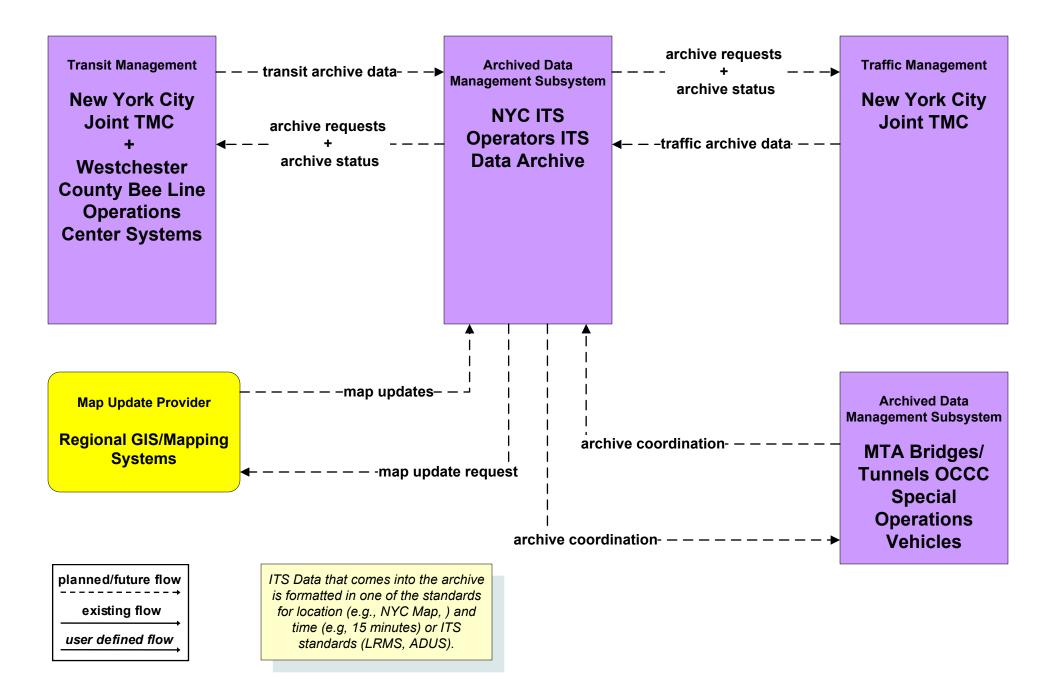
AD1 - ITS Data Mart Long Island



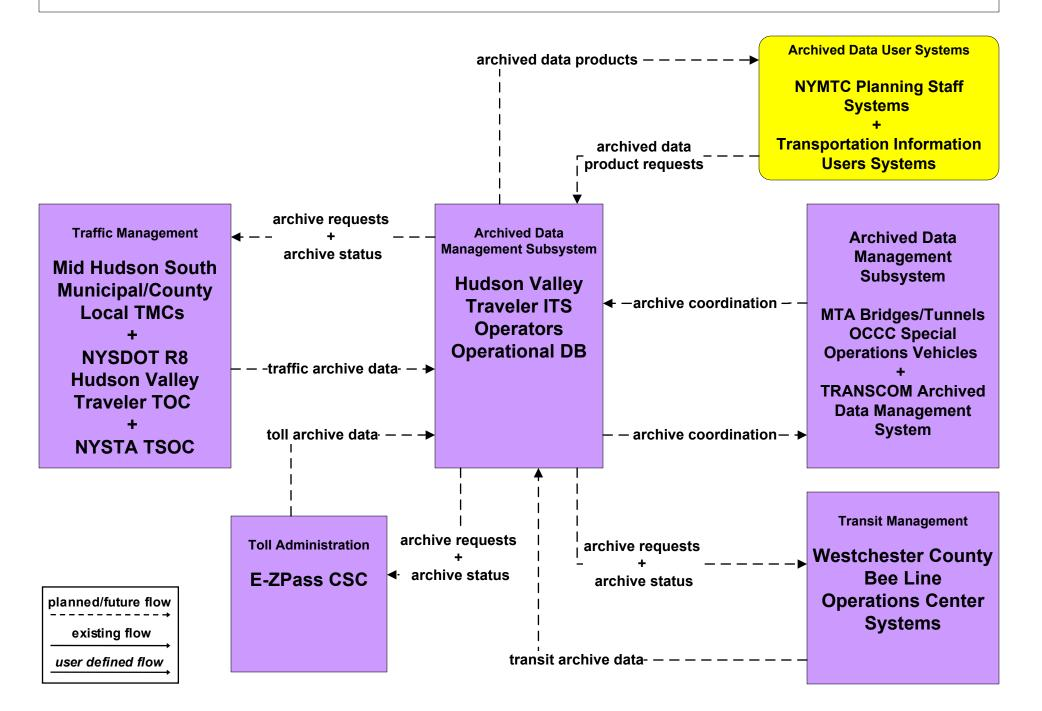
AD1 - ITS Data Mart New York City (1 of 2)



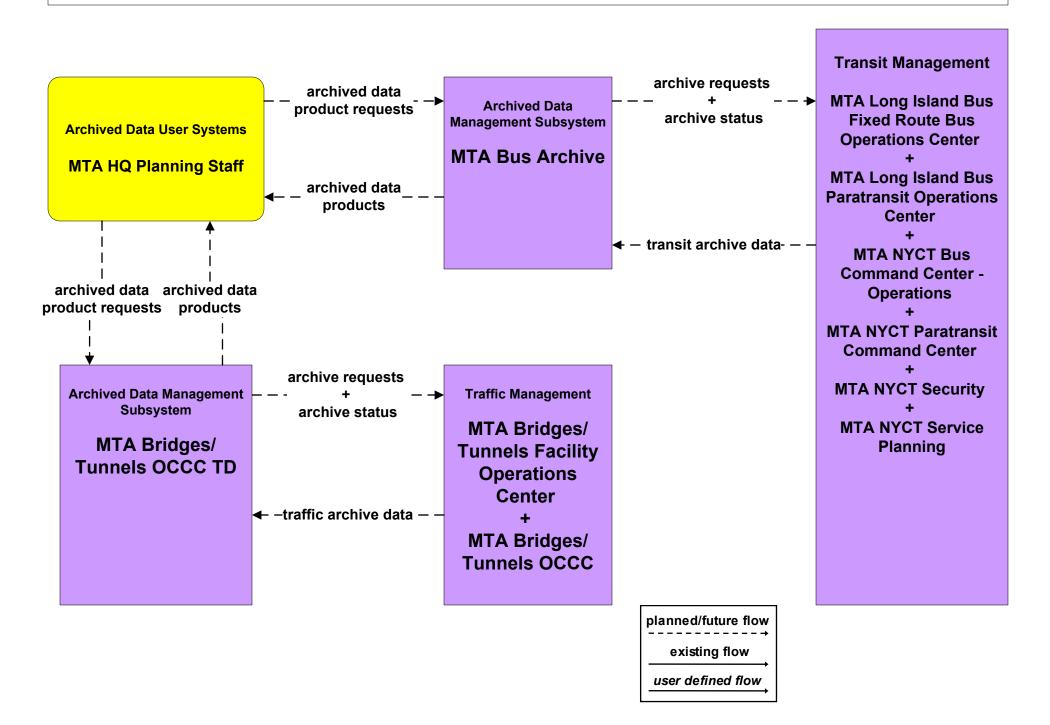
AD1 - ITS Data Mart New York City (2 of 2)



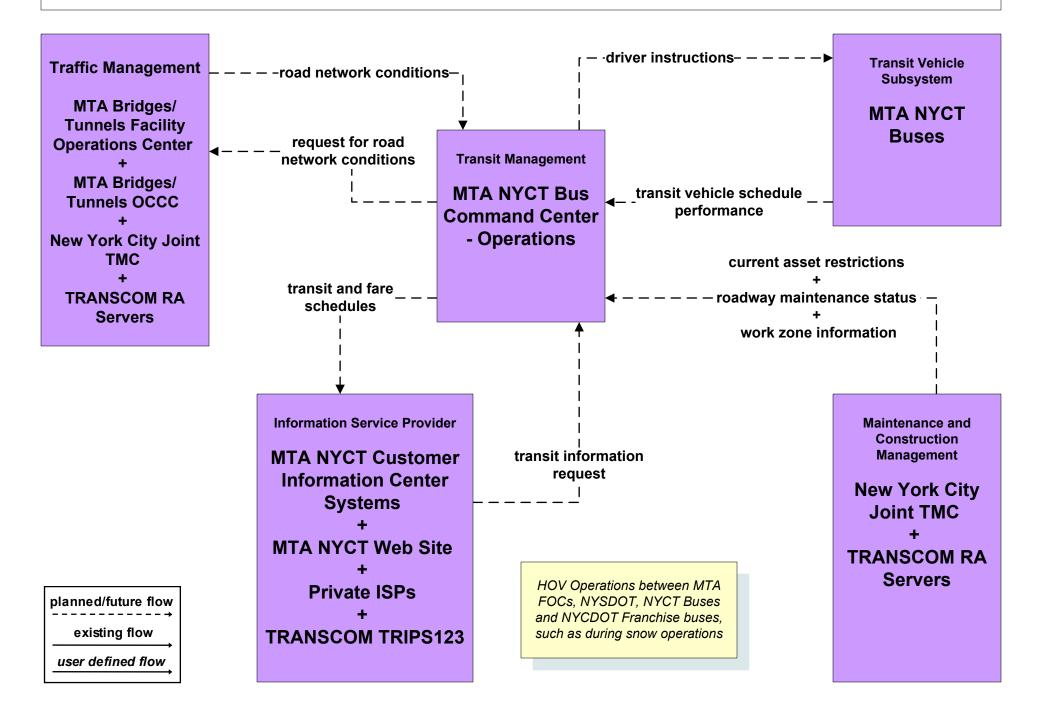
AD1 - ITS Data Mart Hudson Valley



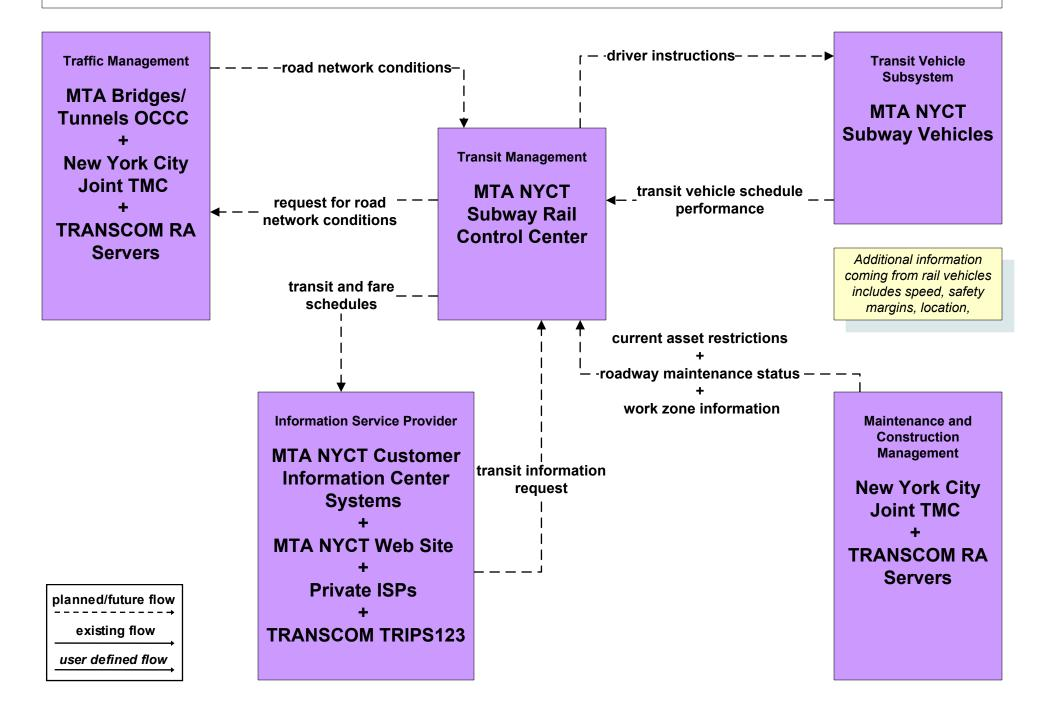
AD1 - ITS Data Mart MTA (1 of 2)



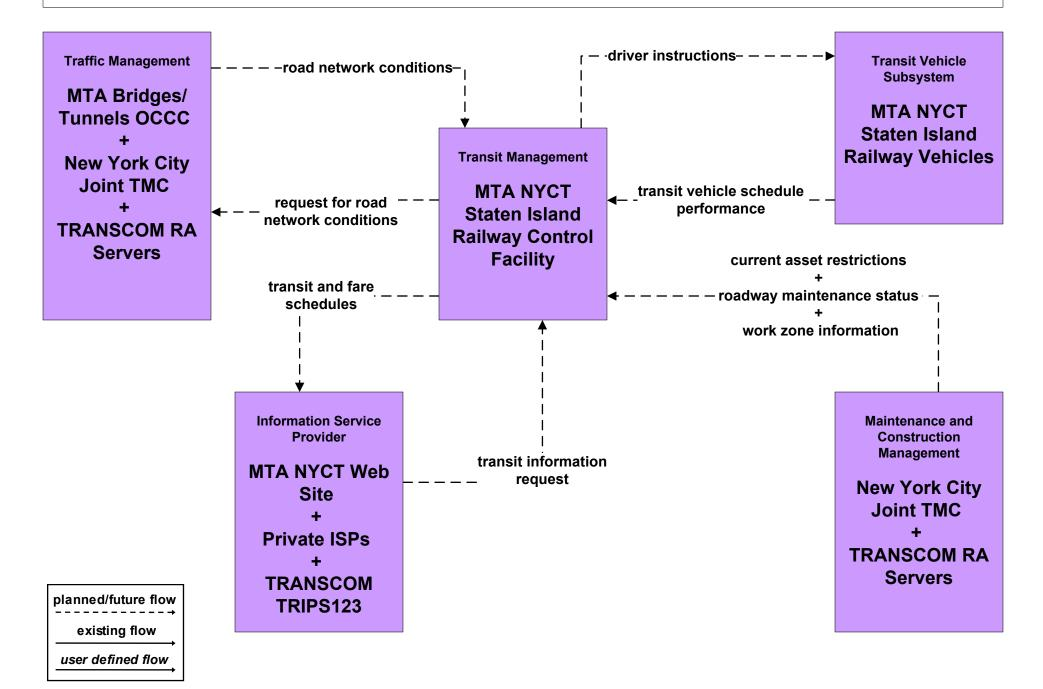
APTS2 - Transit Fixed-Route Operations MTA NYC Transit Bus (1 of 2)



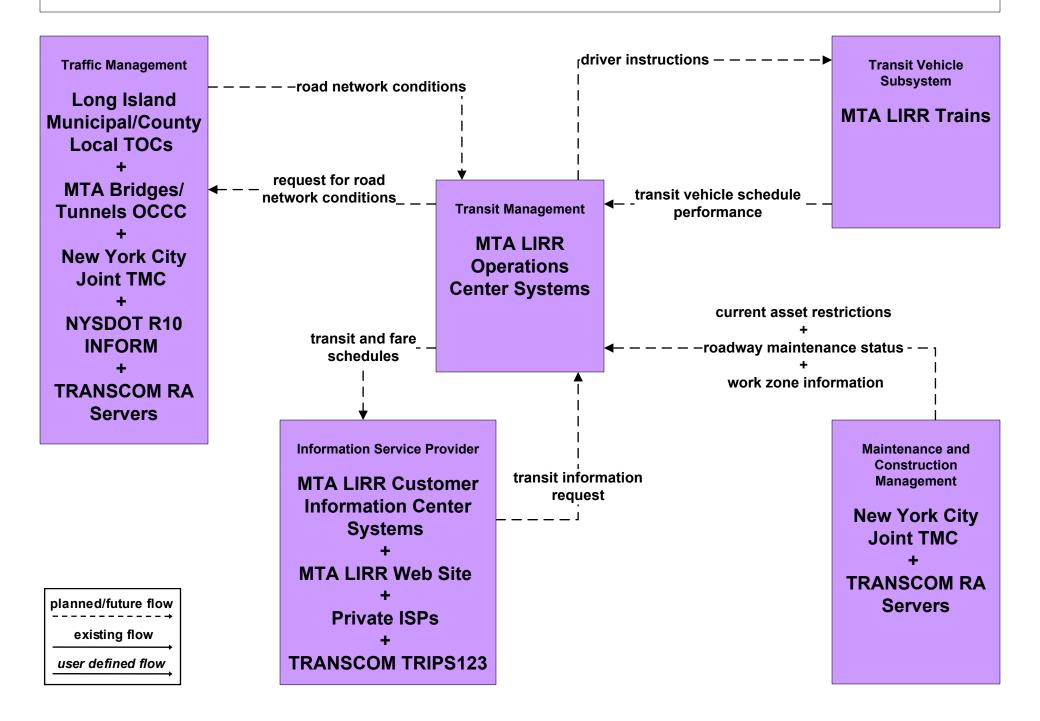
APTS2 - Transit Fixed-Route Operations MTA NYC Transit Subway (1 of 2)



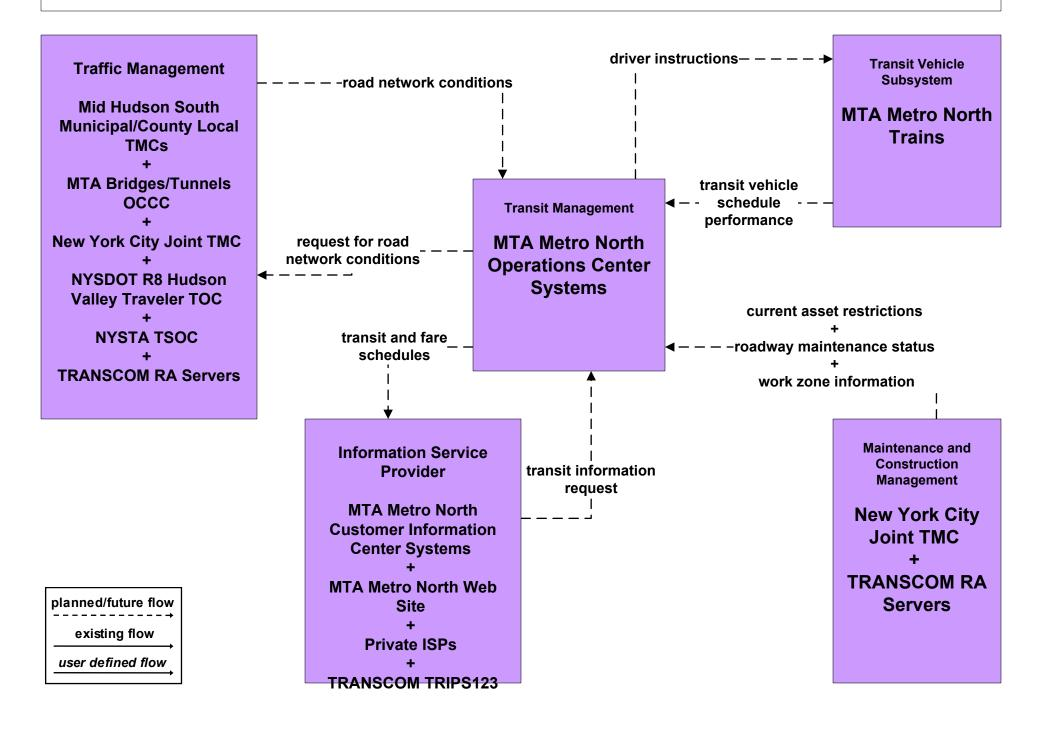
APTS2 - Transit Fixed-Route Operations MTA NYCT Staten Island Railway



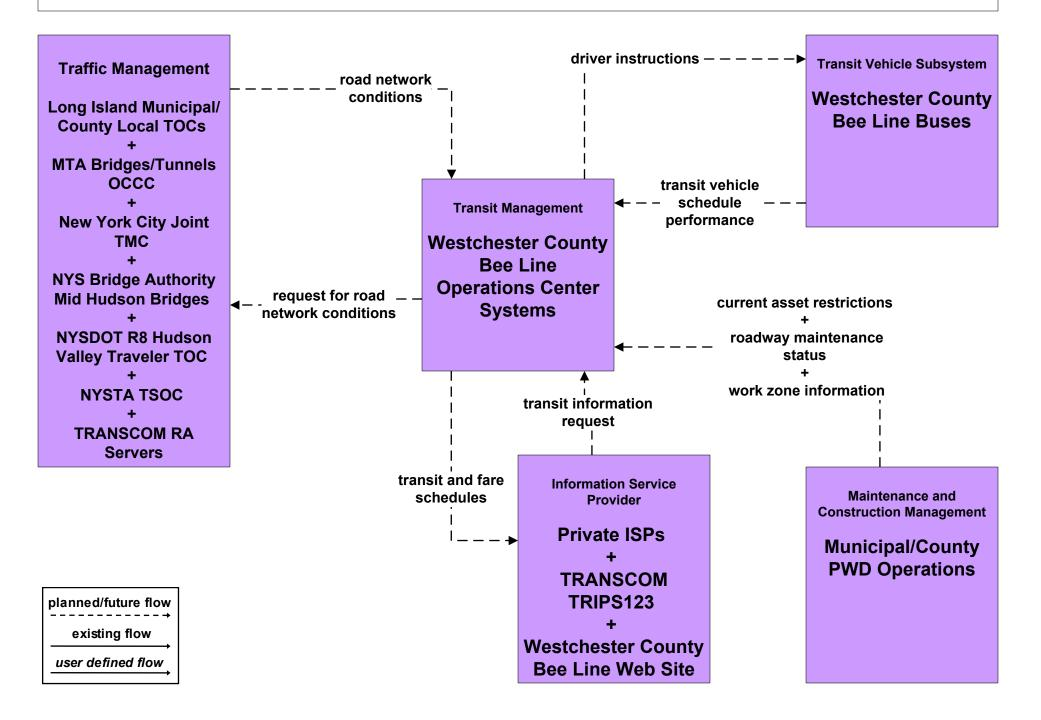
APTS2 - Transit Fixed-Route Operations MTA Long Island Rail Road



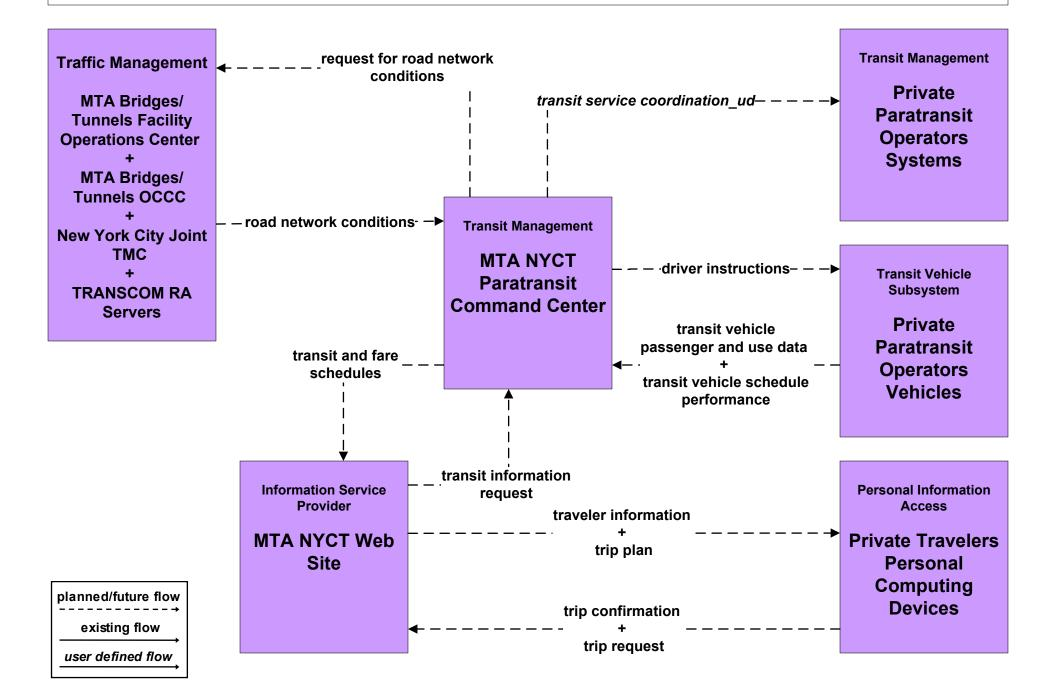
APTS2 - Transit Fixed-Route Operations MTA Metro North Railroad



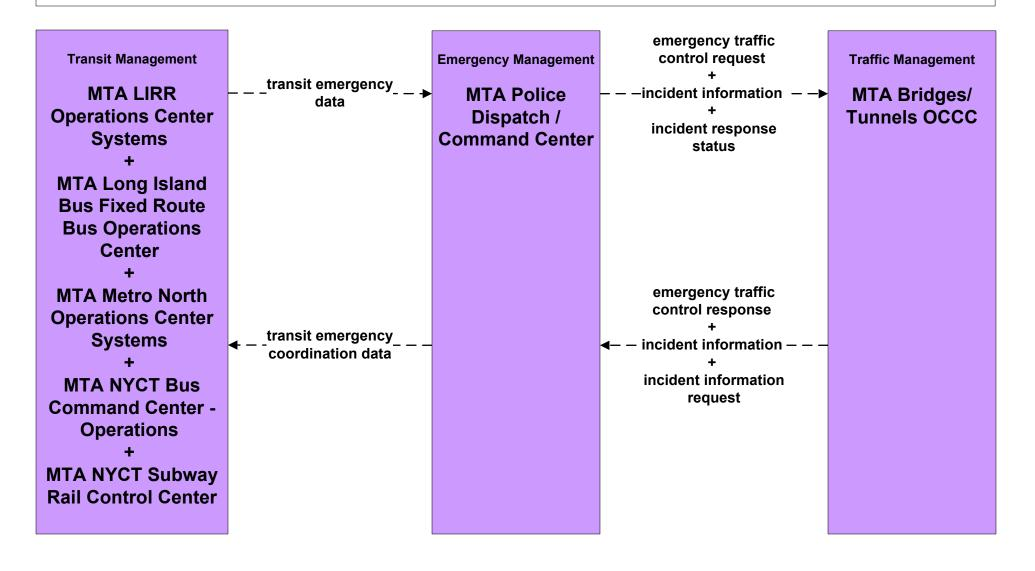
APTS2 - Transit Fixed-Route Operations Westchester County Bee Line



APTS3 - Demand Response Transit Operations MTA NYC Transit Paratransit

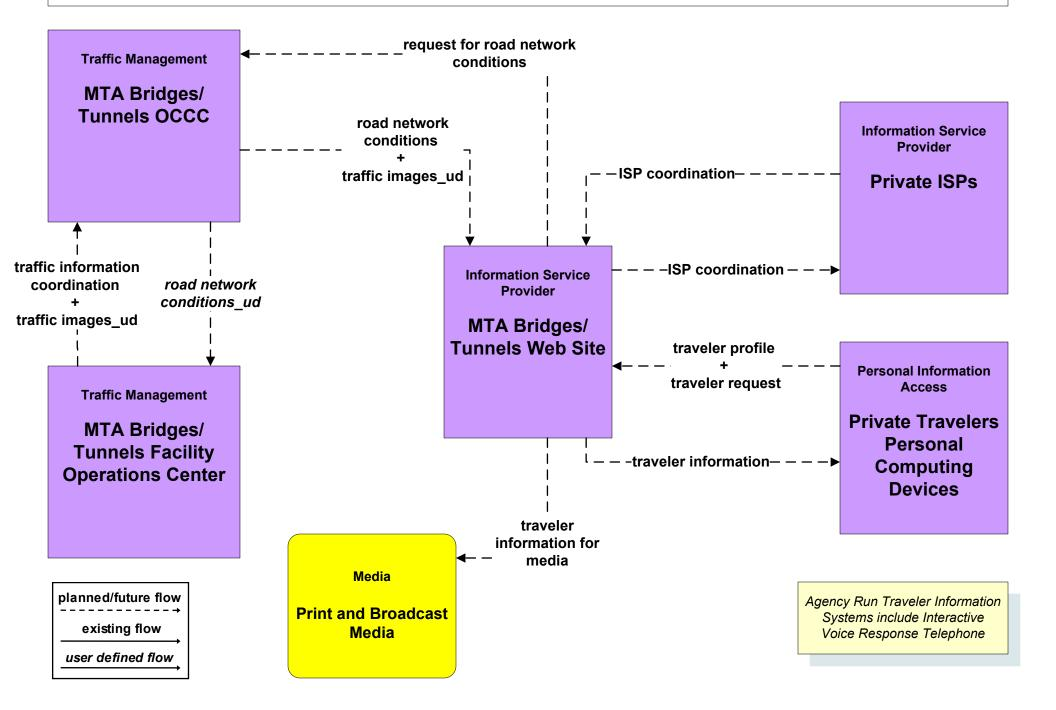


APTS5 - Transit Security MTA Police Dispatch / Command Center to Other MTA Command/Control Centers (1 of 3)

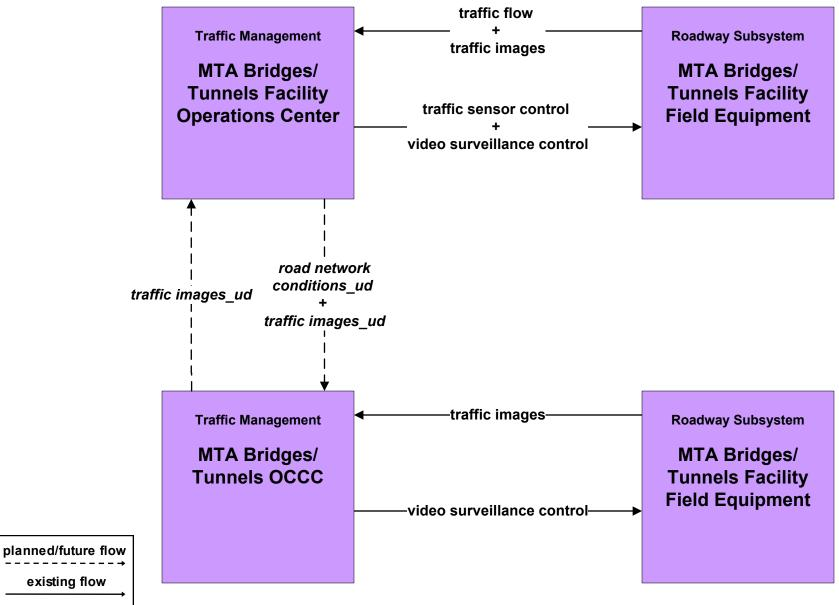


planned/future flow ______ existing flow ______ user defined flow

ATIS2 - Interactive Traveler Information MTA Bridges and Tunnels Traveler Information Systems (FUTURE)

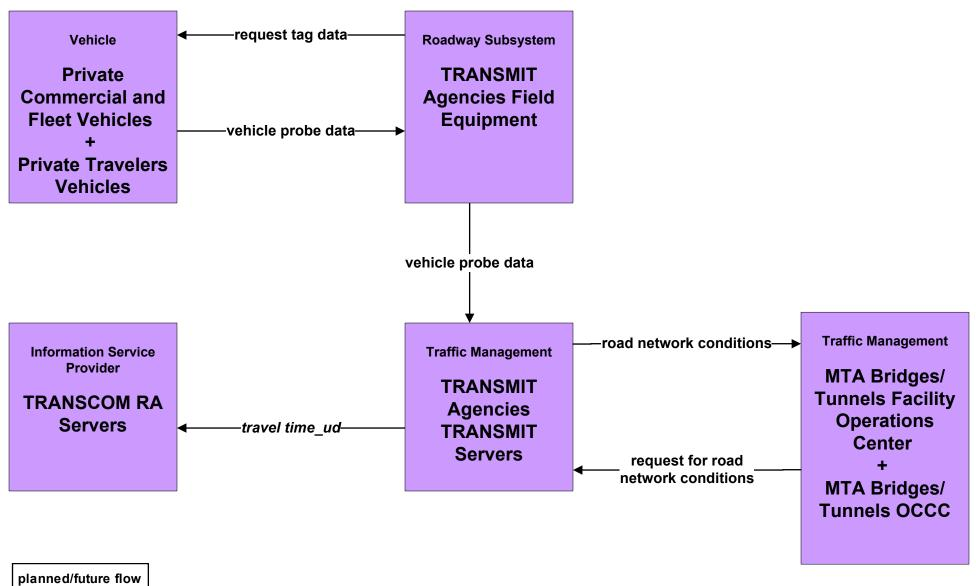


ATMS01 - Network Surveillance MTA Bridges and Tunnels



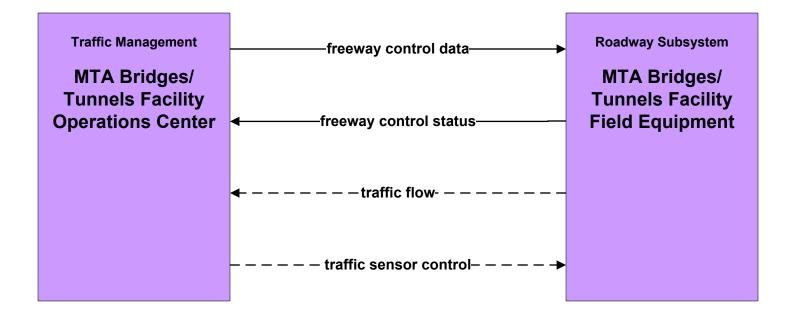
user defined flow

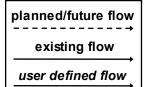
ATMS02 - Probe Surveillance MTA Bridges and Tunnels



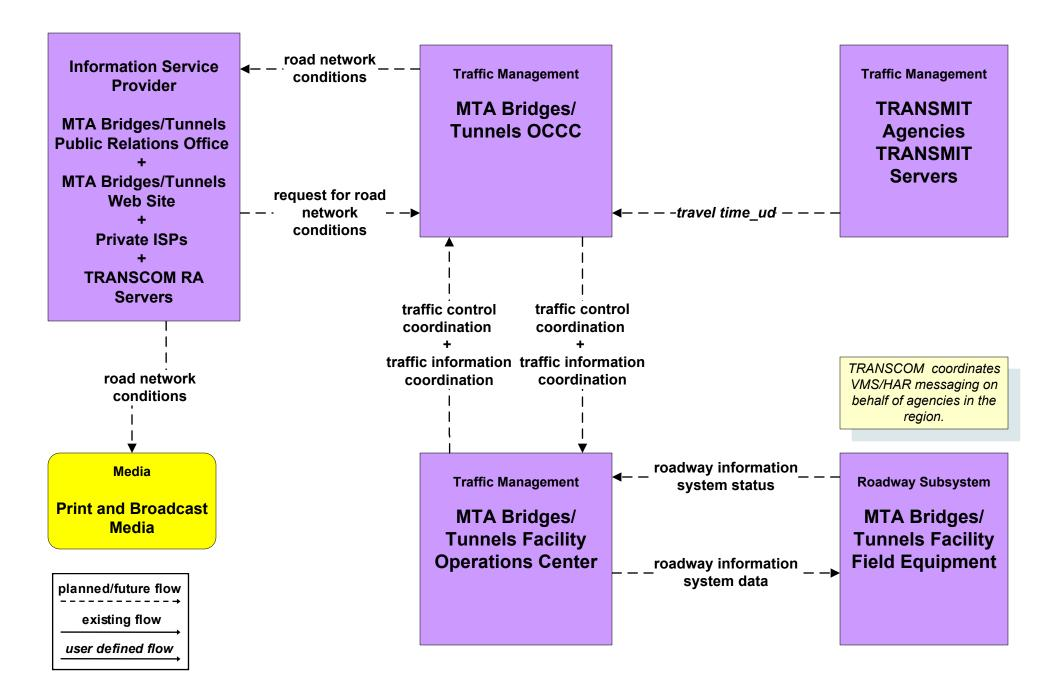
existing flow

user defined flow

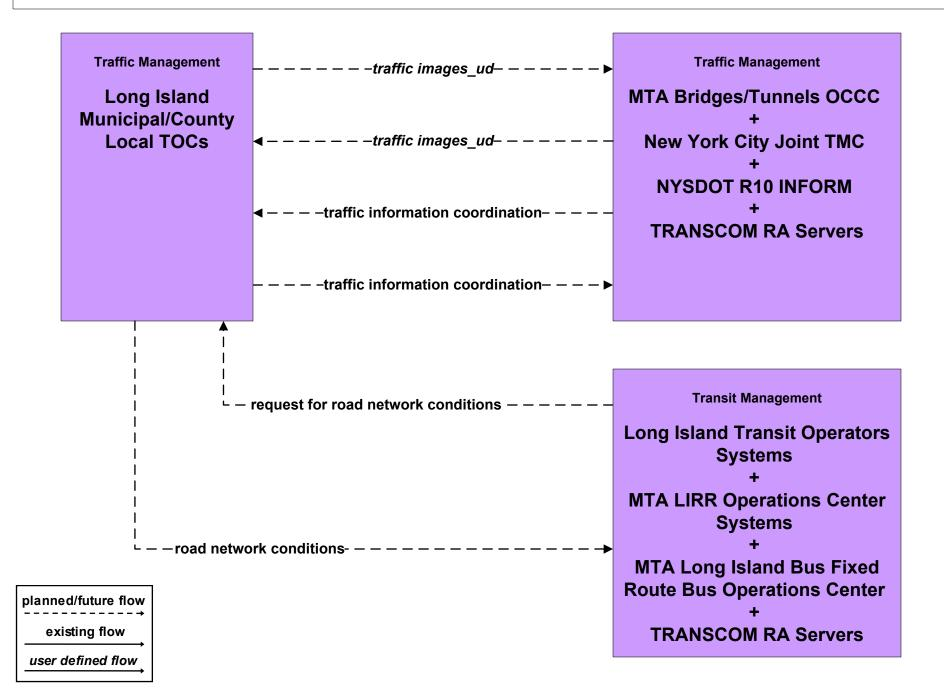




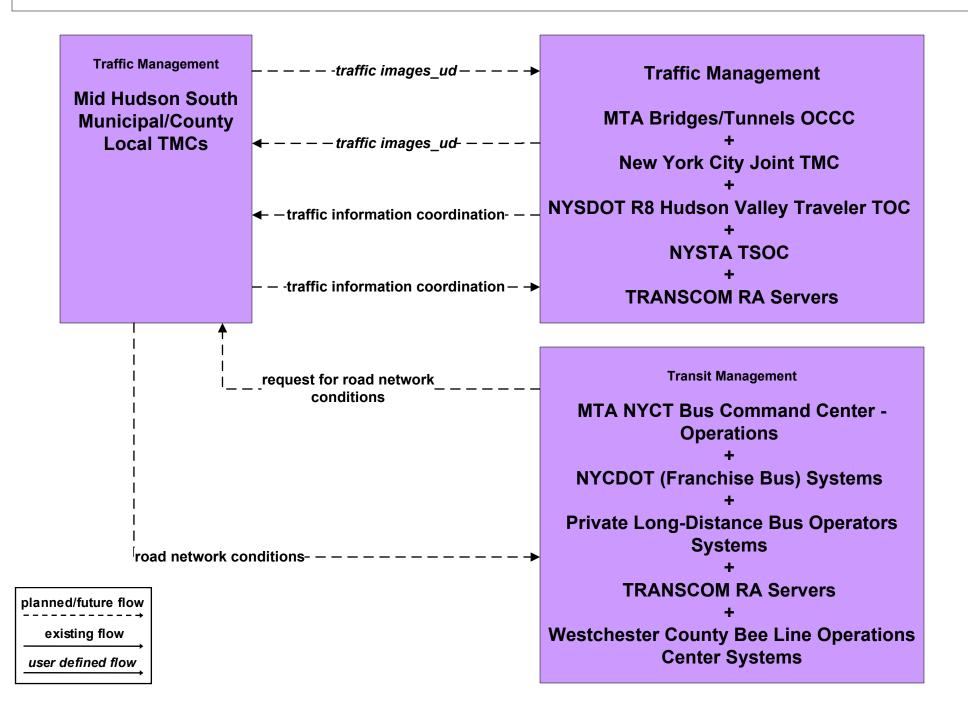
ATMS06 - Traffic Information Dissemination MTA Bridges and Tunnels

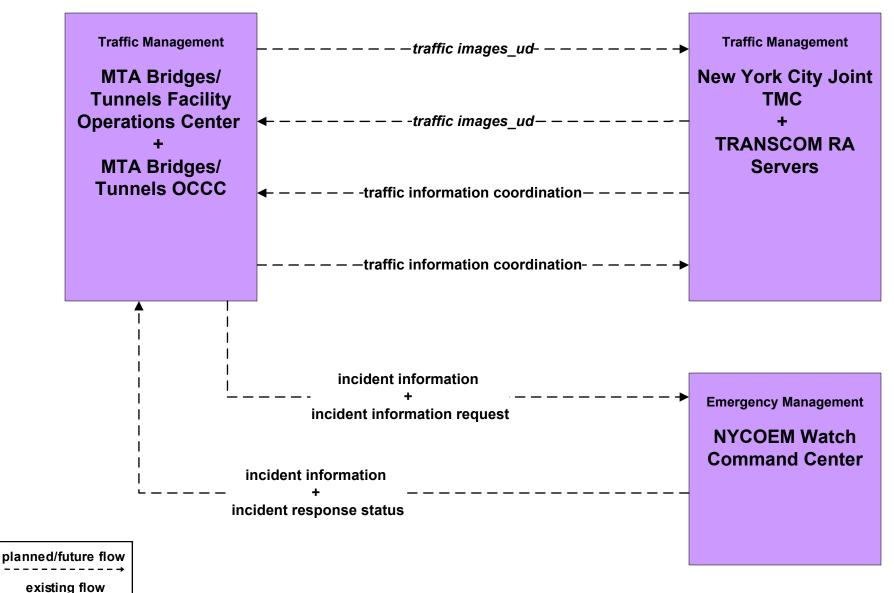


ATMS07 - Regional Traffic Control Long Island Municipal/County TMCs



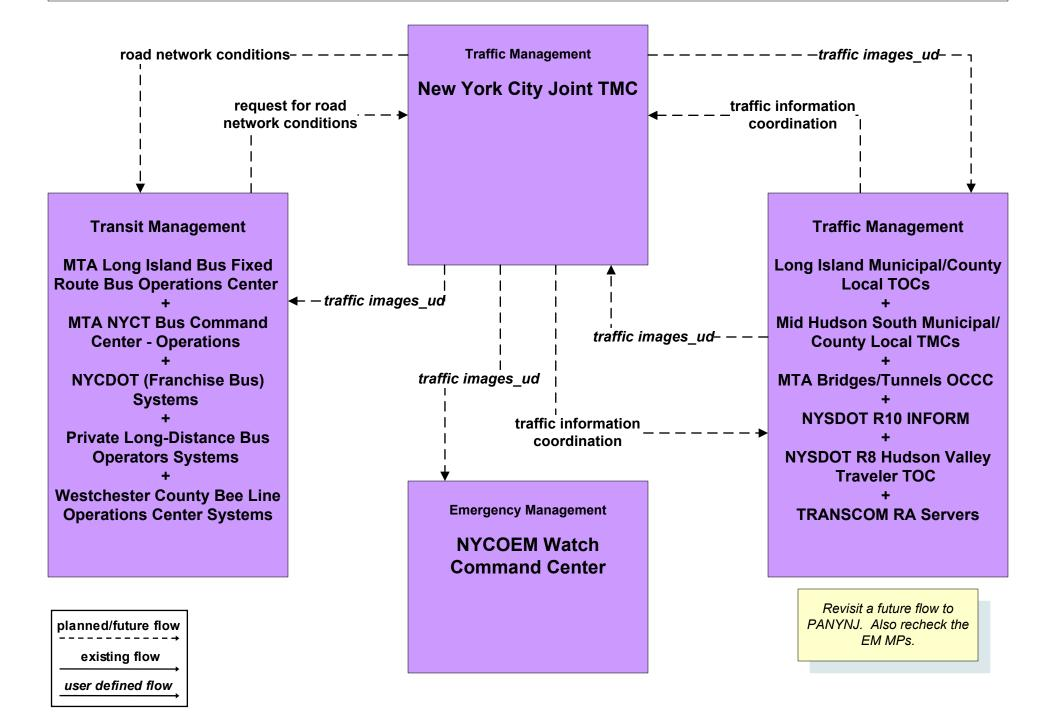
ATMS07 - Regional Traffic Control Mid Hudson South Municipal/County TMCs



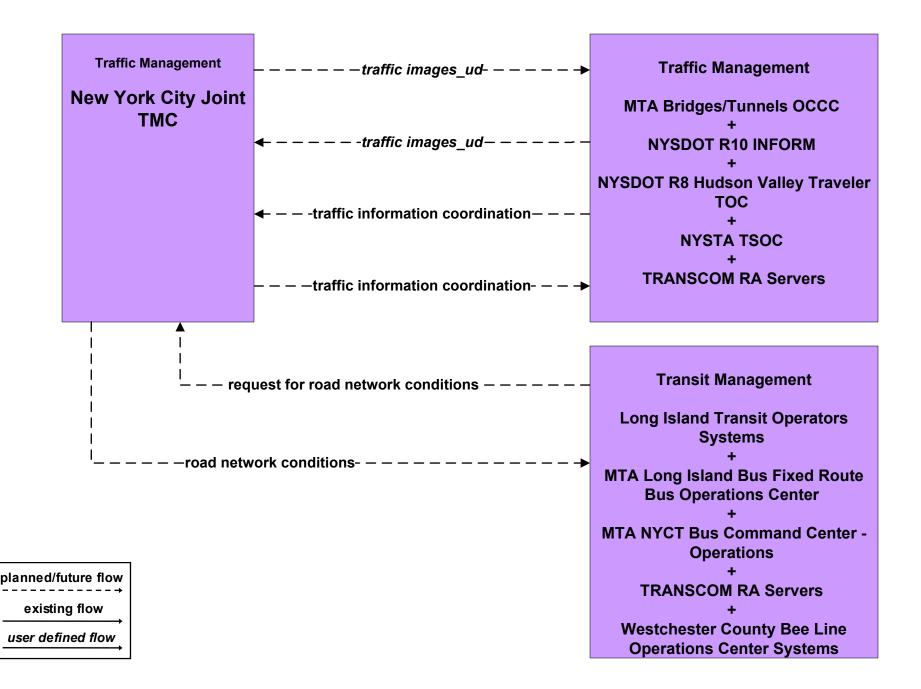


user defined flow

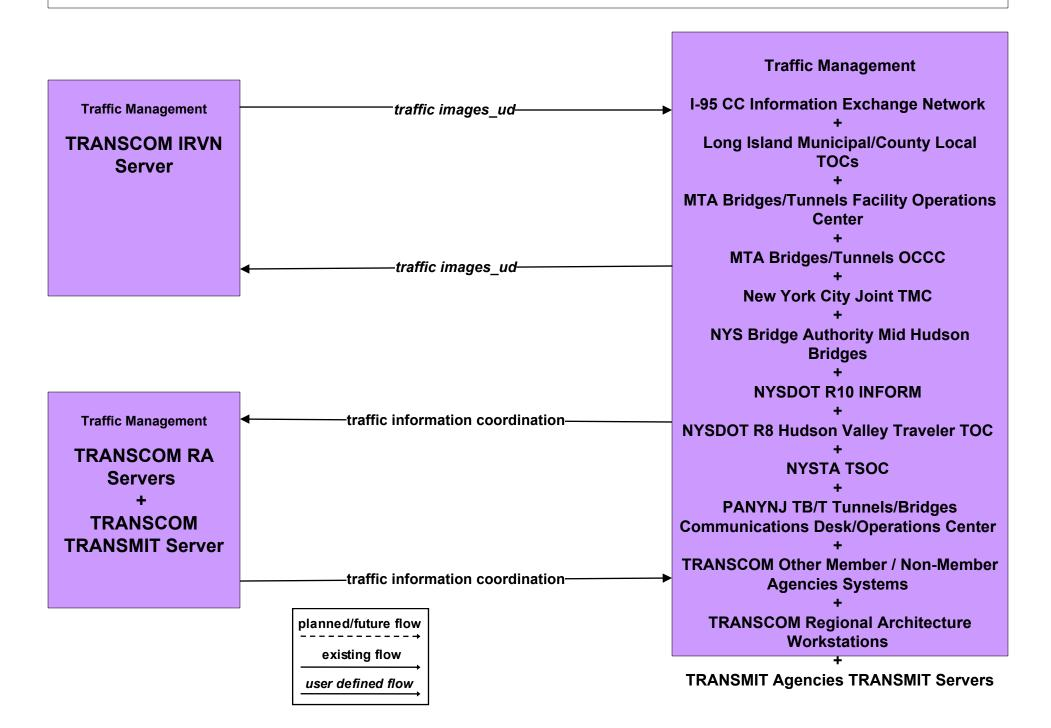
ATMS07 - Regional Traffic Control New York City Joint TMC (2 of 2)



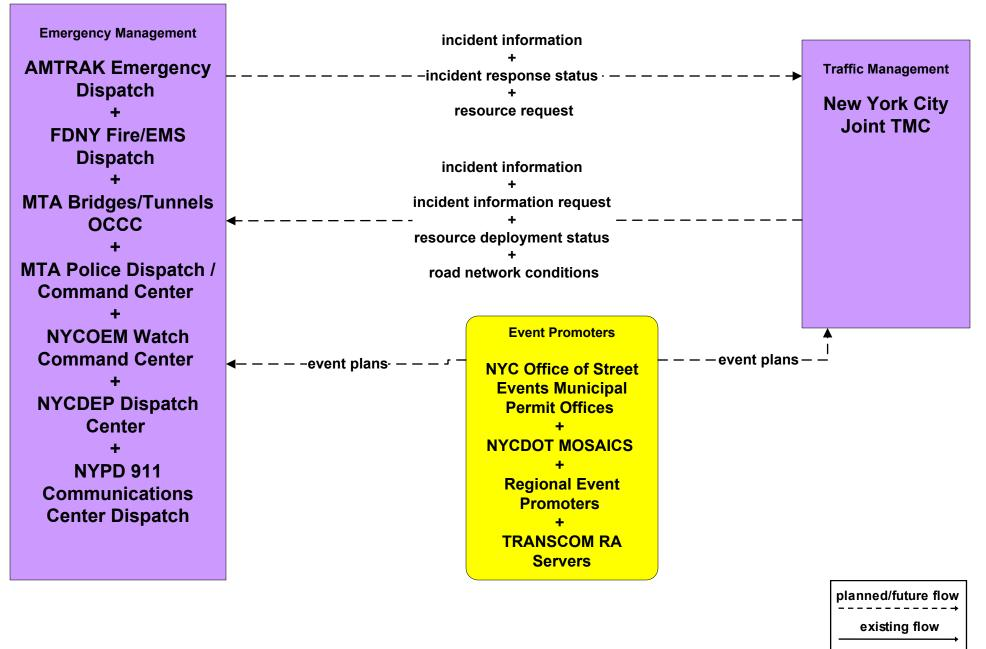
ATMS07 - Regional Traffic Control NYSDOT R11 New York City ATMS



ATMS07 - Regional Traffic Control TRANSCOM Operations Information Center

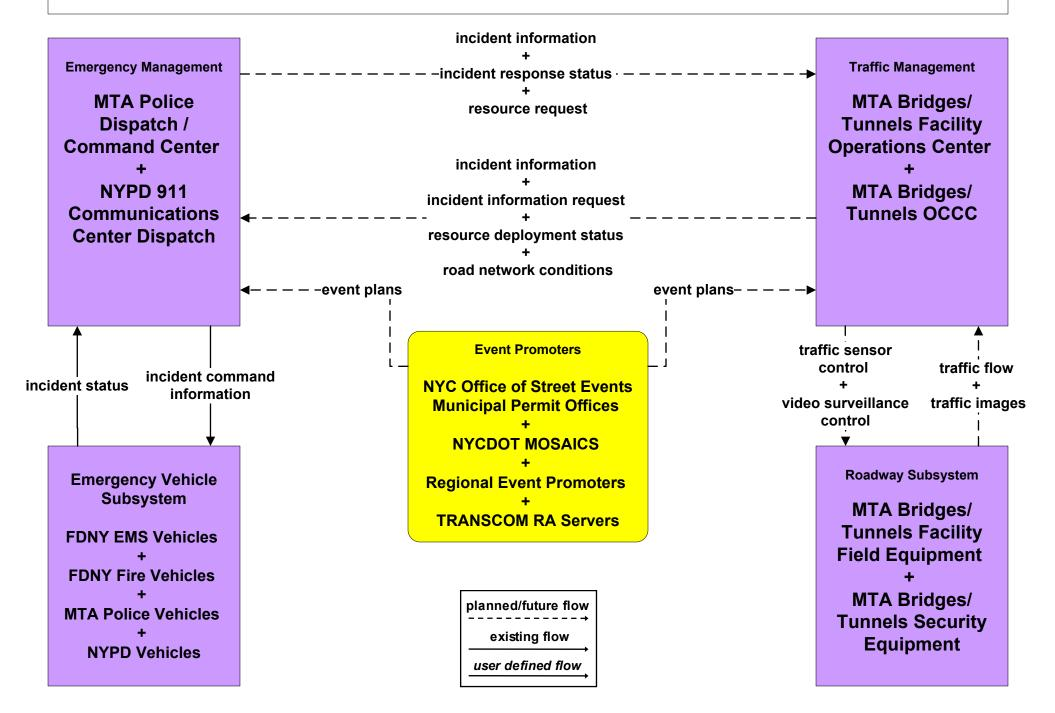


ATMS08 - Incident Management New York City Joint TMC (1 of 2)

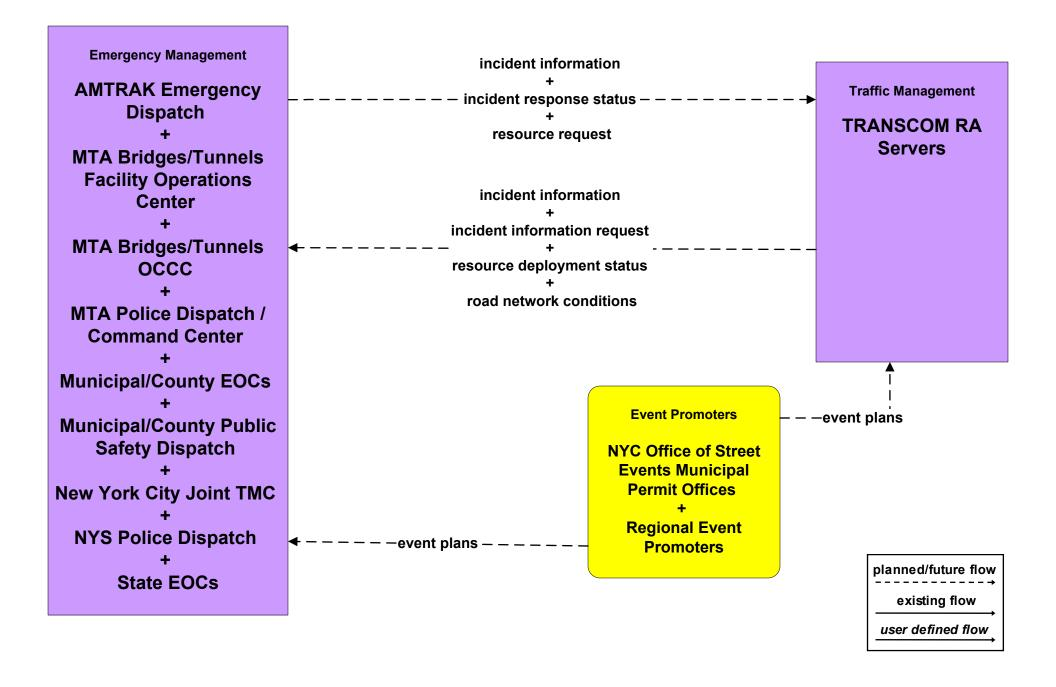


user defined flow

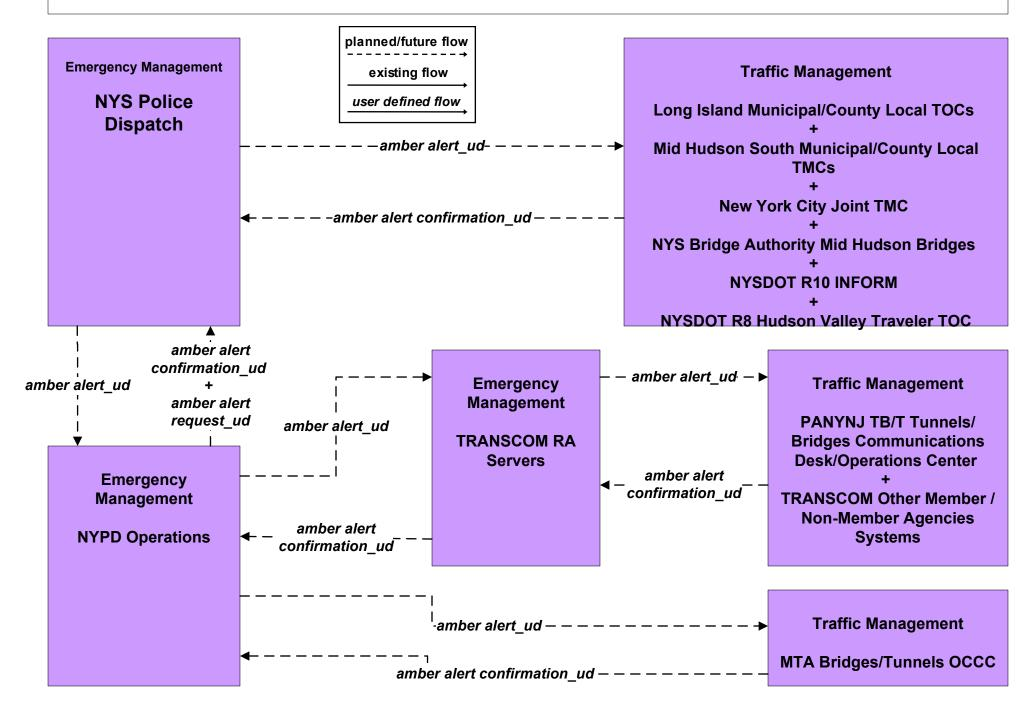
ATMS08 - Incident Management MTA Bridges and Tunnels

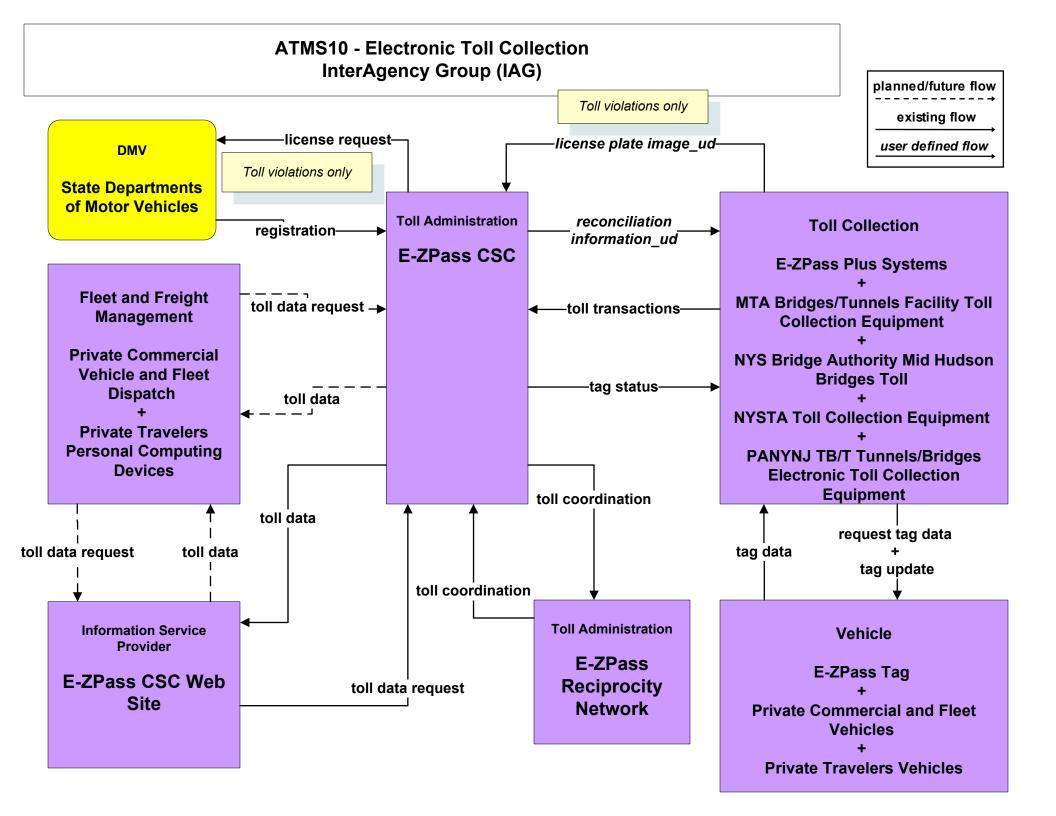


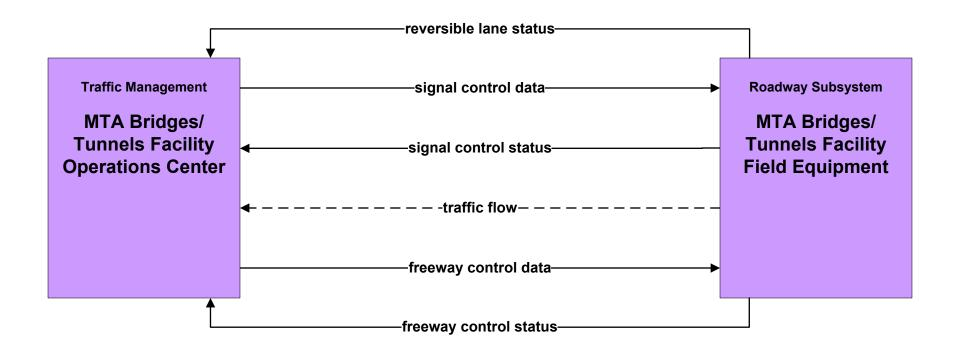
ATMS08 - Incident Management TRANSCOM OIC (1 of 3)

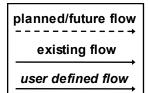


ATMS08 - Incident Management Amber Alert

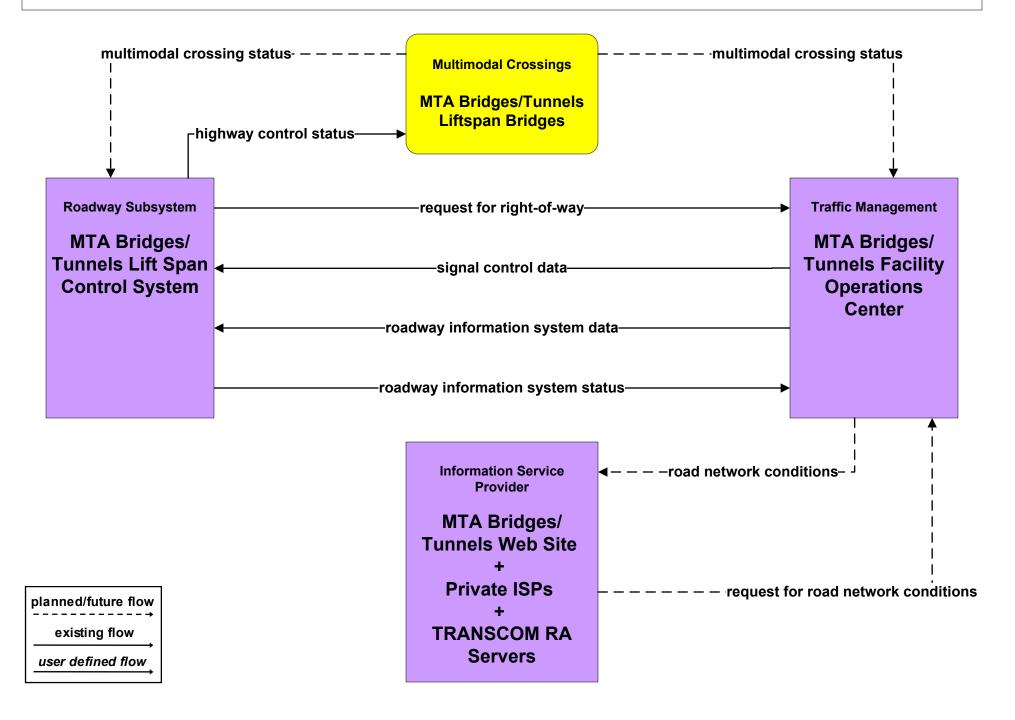




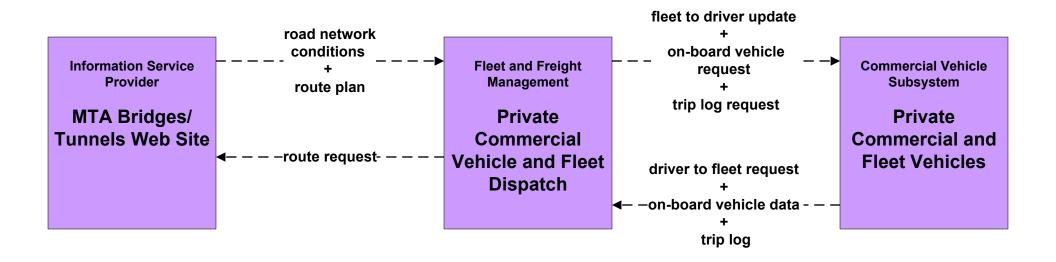


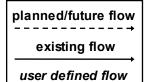


ATMS20 - Drawbridge Management MTA Bridges and Tunnels

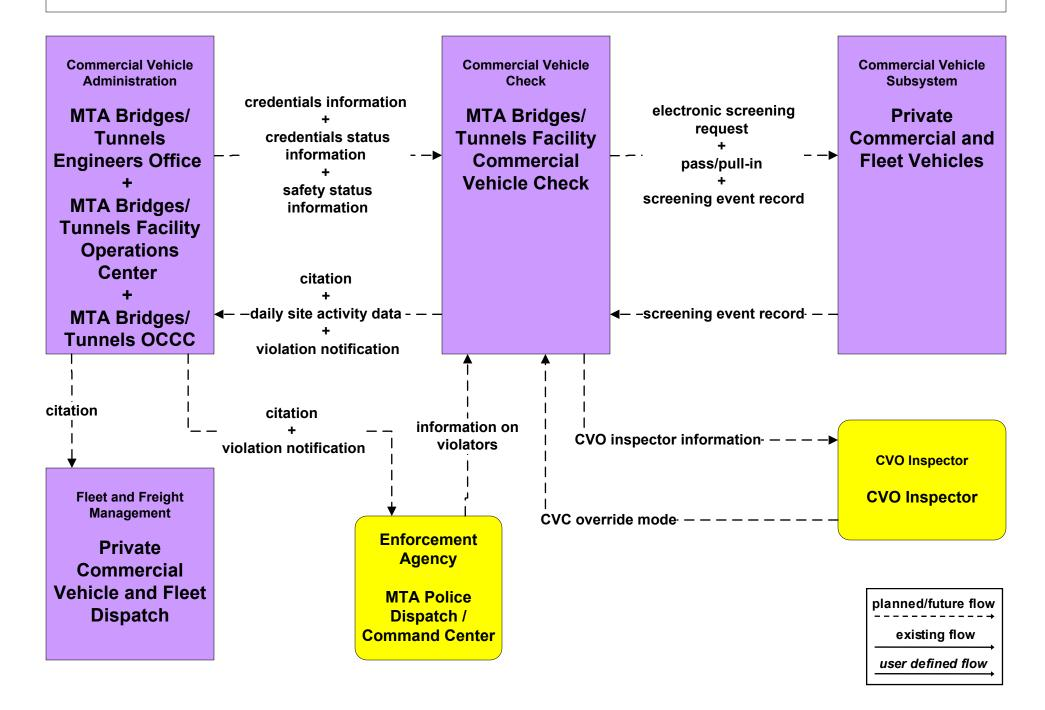


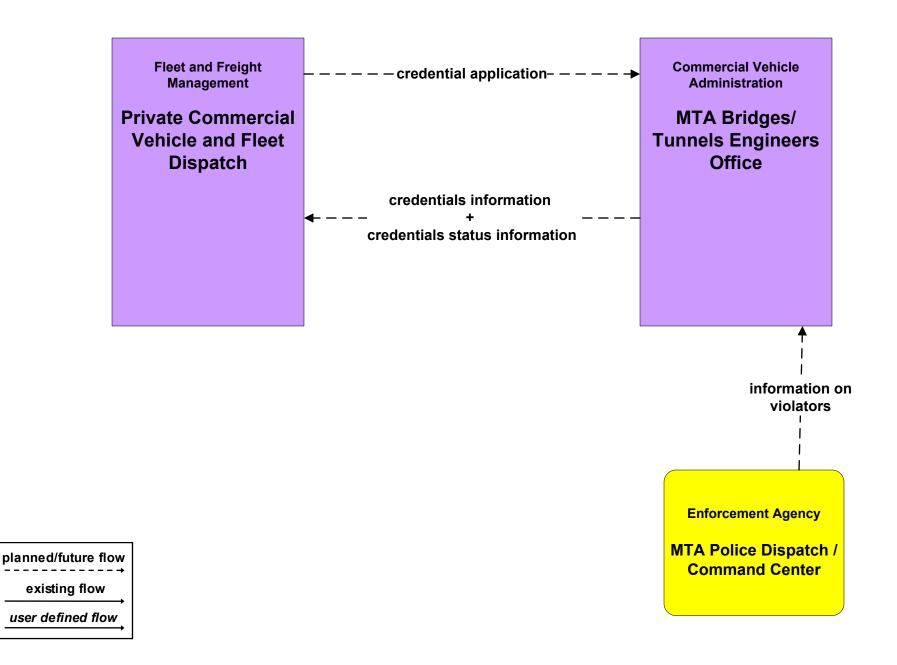
CVO01 - Fleet Administration MTA Bridges and Tunnels



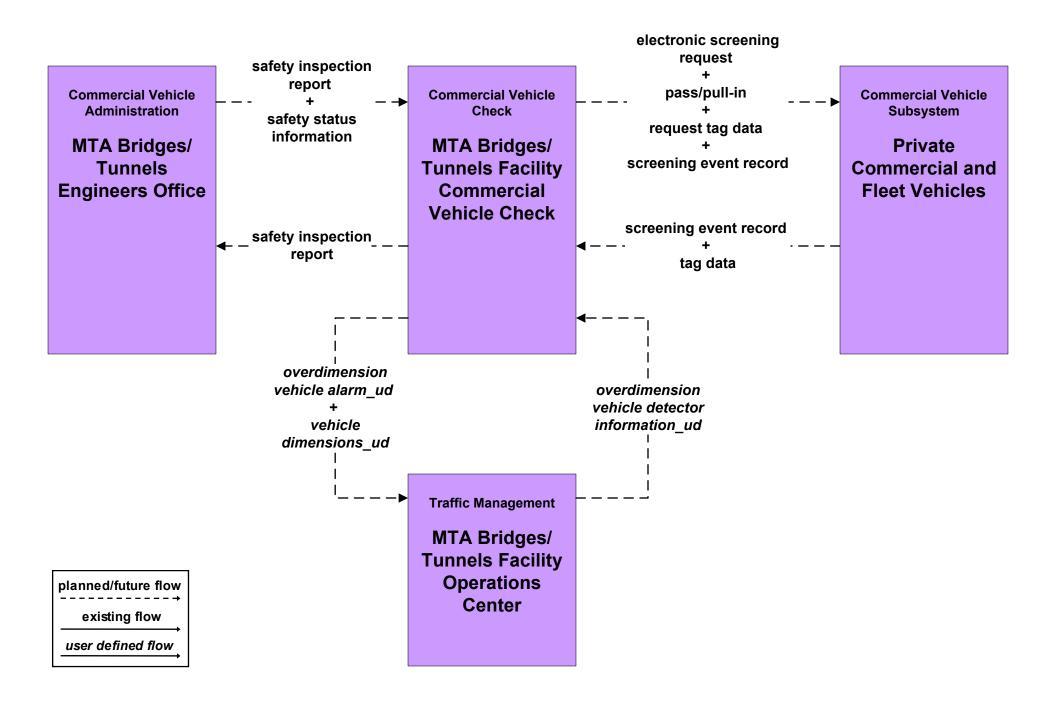


CVO03 - Electronic Clearance MTA Bridges and Tunnels

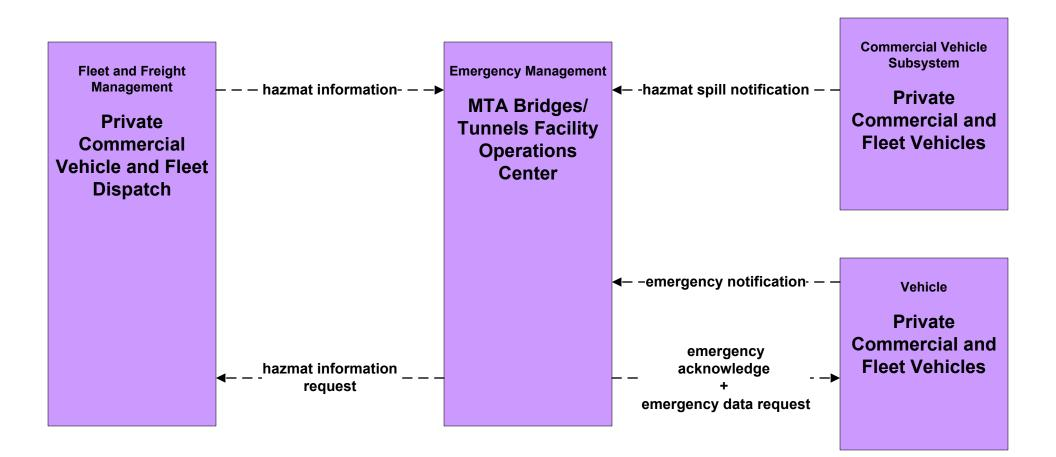


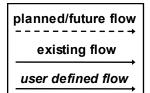


CVO06 - Weigh-In-Motion MTA Bridges and Tunnels Overdimension Vehicles

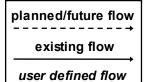


CVO10 - HAZMAT MTA Bridges and Tunnels

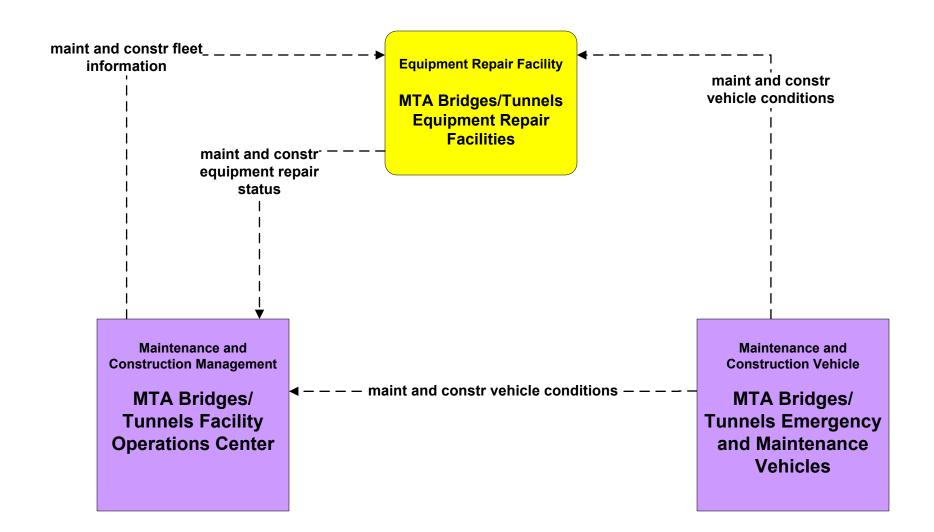


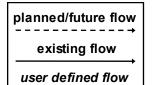




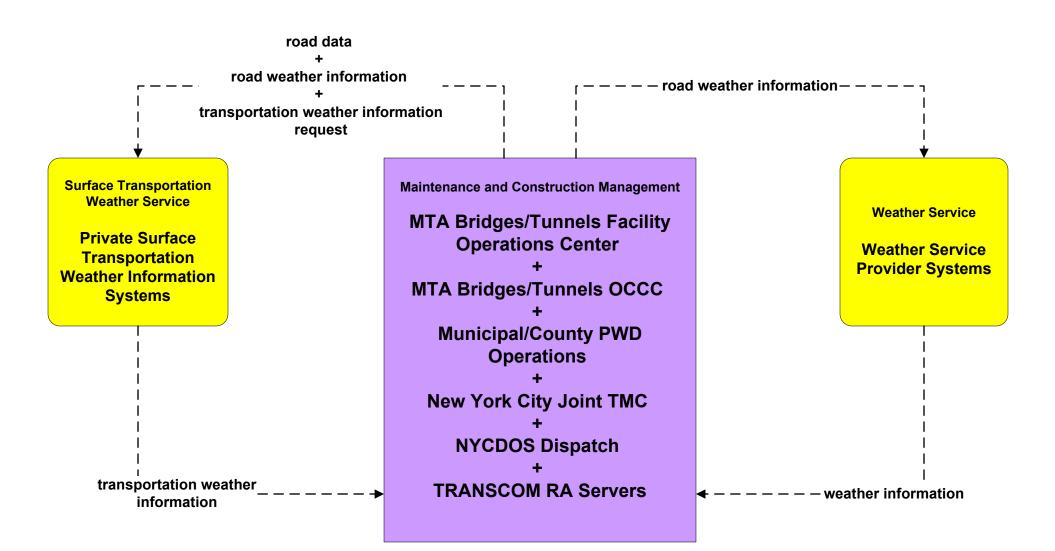


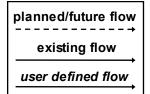
MC02 - Maintenance and Construction Vehicle Maintenance MTA Bridges and Tunnels

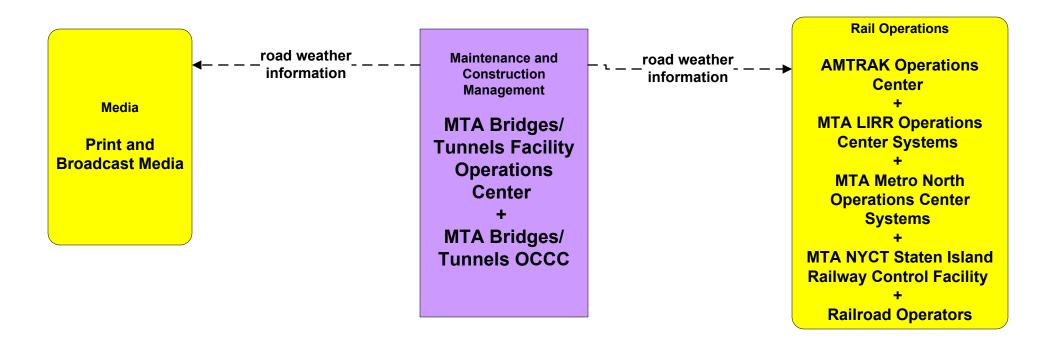


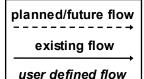


MC04 - Weather Information Processing and Distribution Private Surface Transportation and National Weather Service

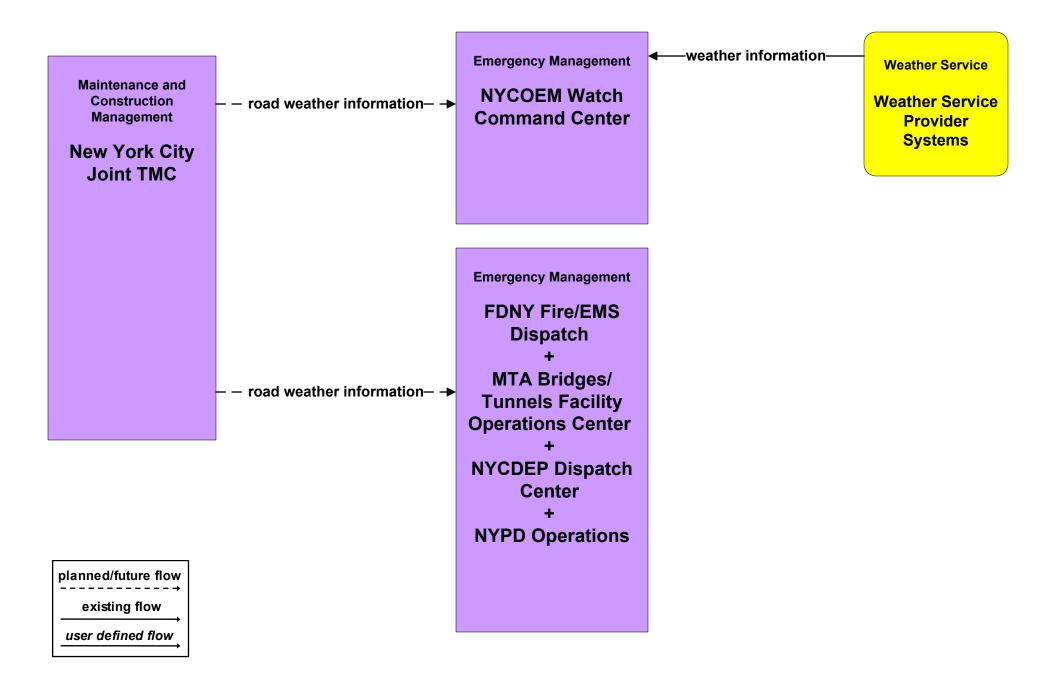


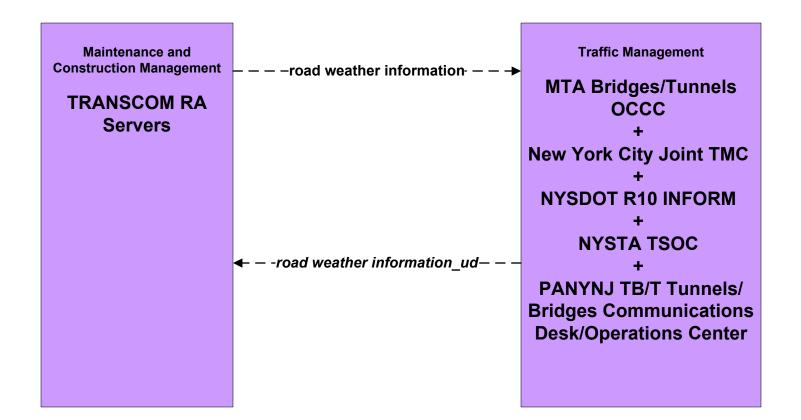






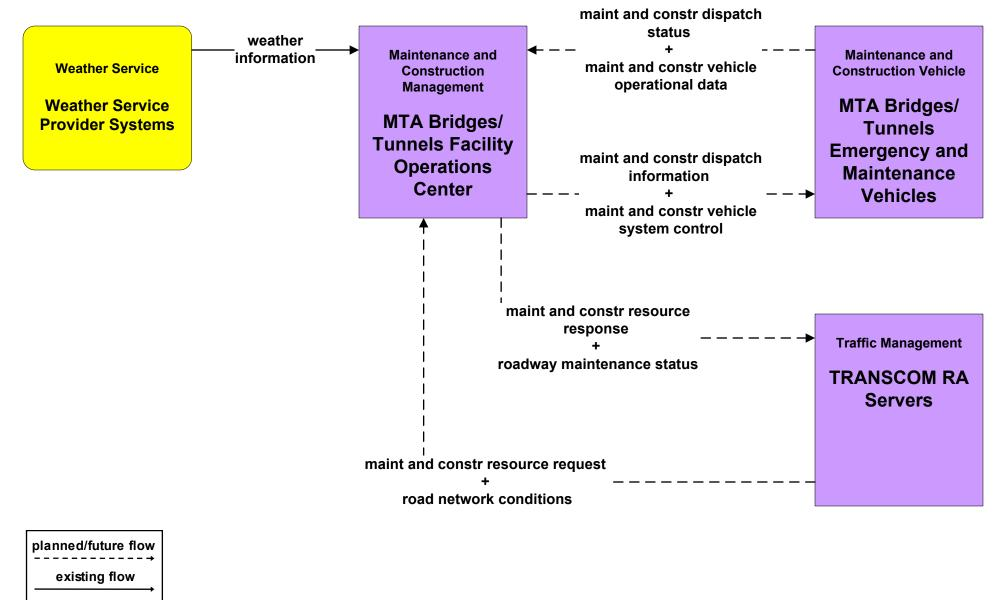
MC04 - Weather Information Processing and Distribution New York City Joint TMC (2 of 2)





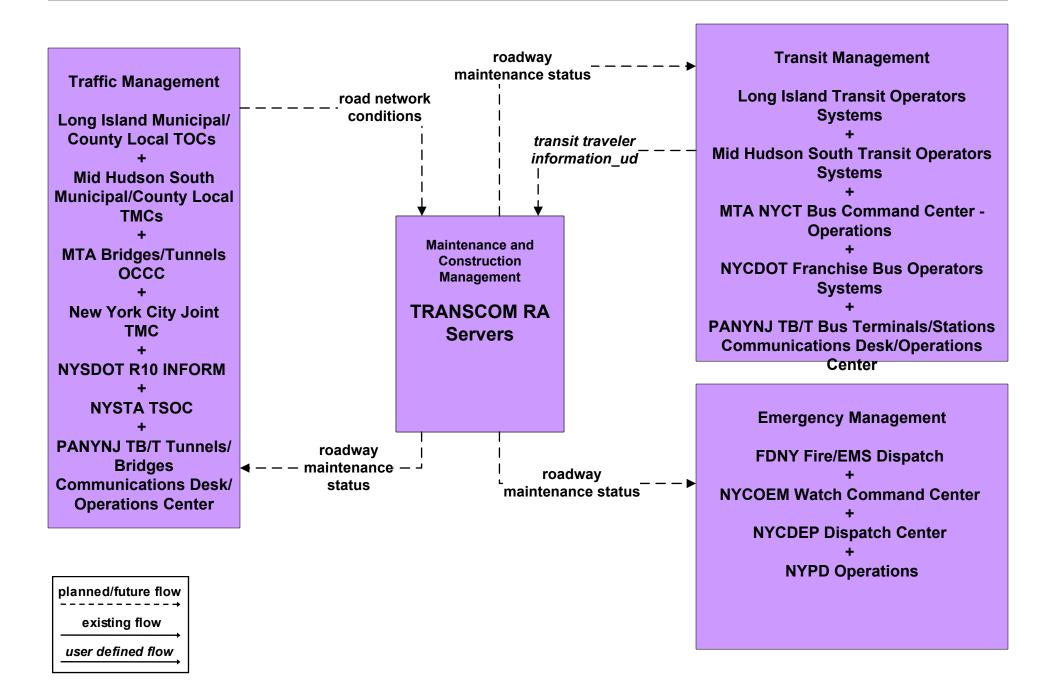
planned/future flow existing flow user defined flow

MC06 - Winter Maintenance MTA Bridges and Tunnels

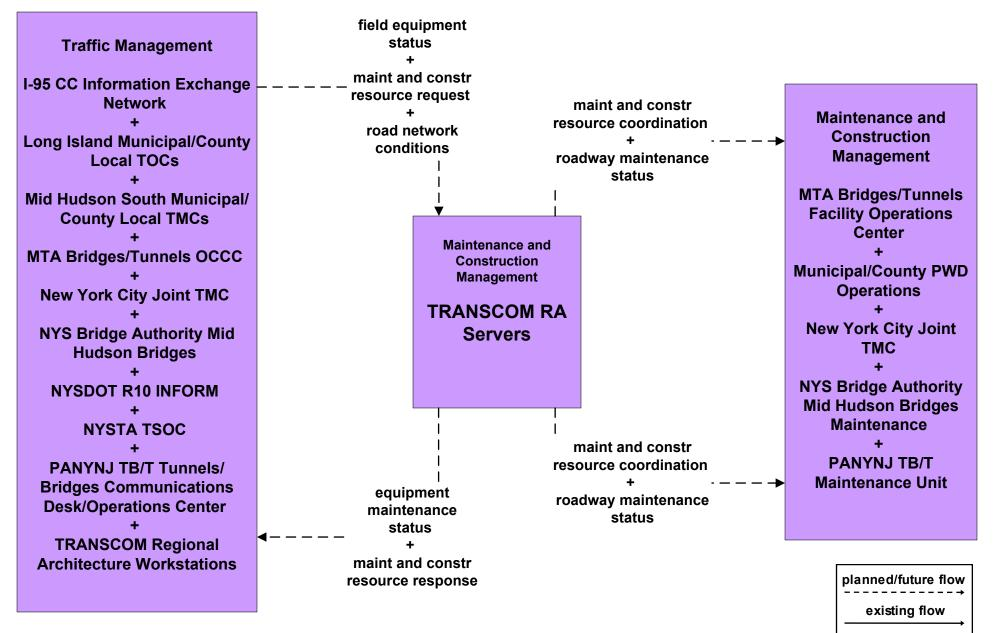


user defined flow

MC06 - Winter Maintenance TRANSCOM

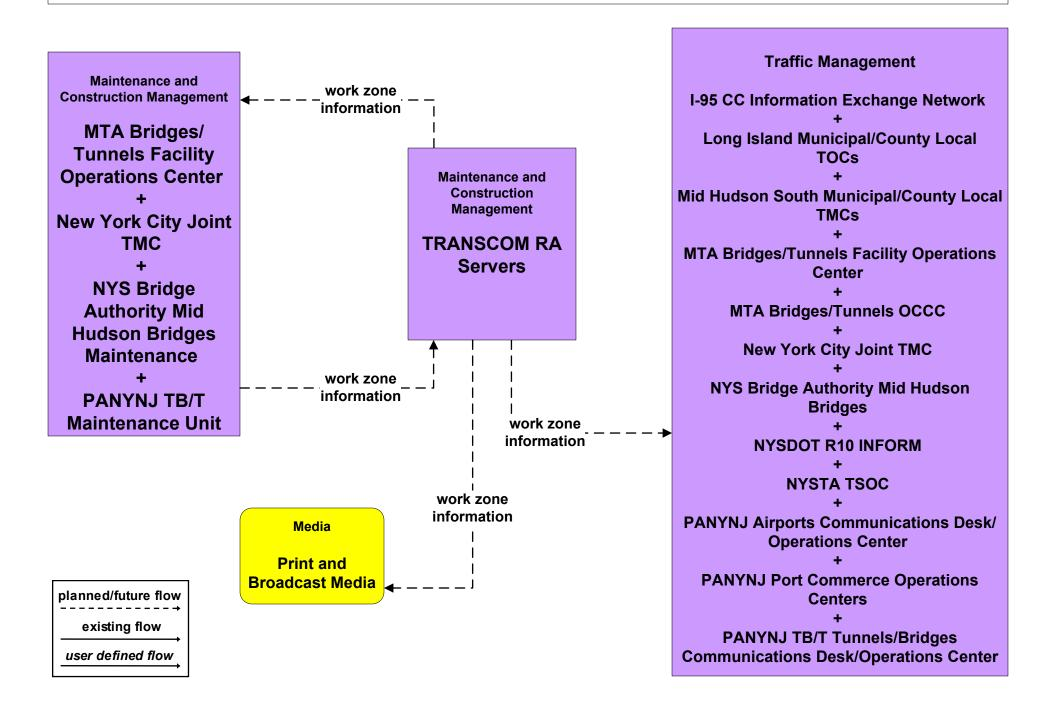


MC07 - Roadway Maintenance and Construction TRANSCOM

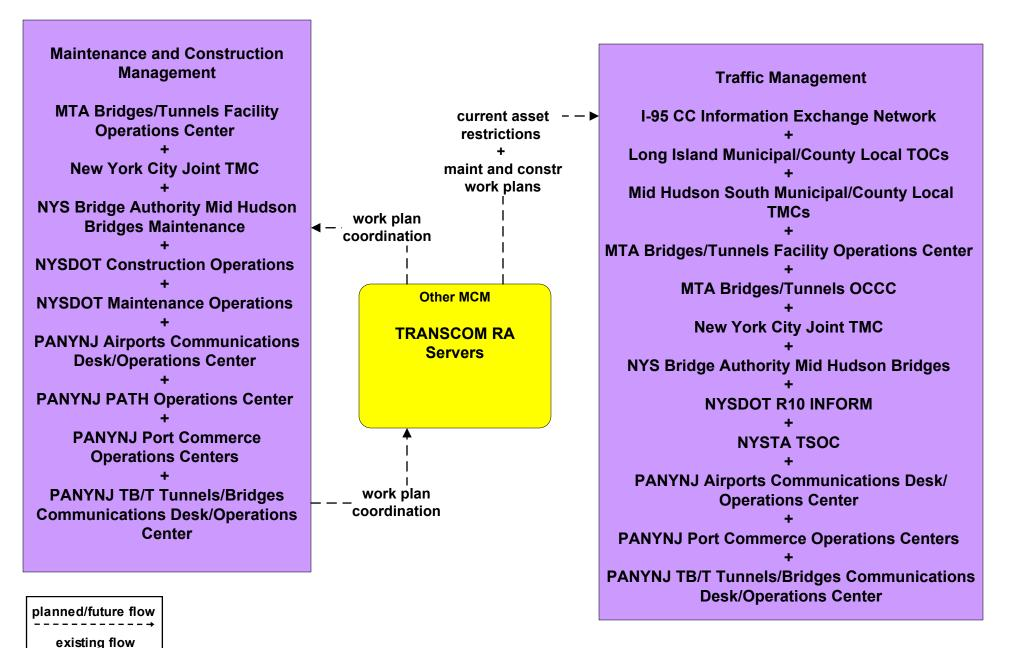


user defined flow

MC08 - Workzone Management TRANSCOM



MC10 - Maintenance and Construction Activity Coordination TRANSCOM



user defined flow