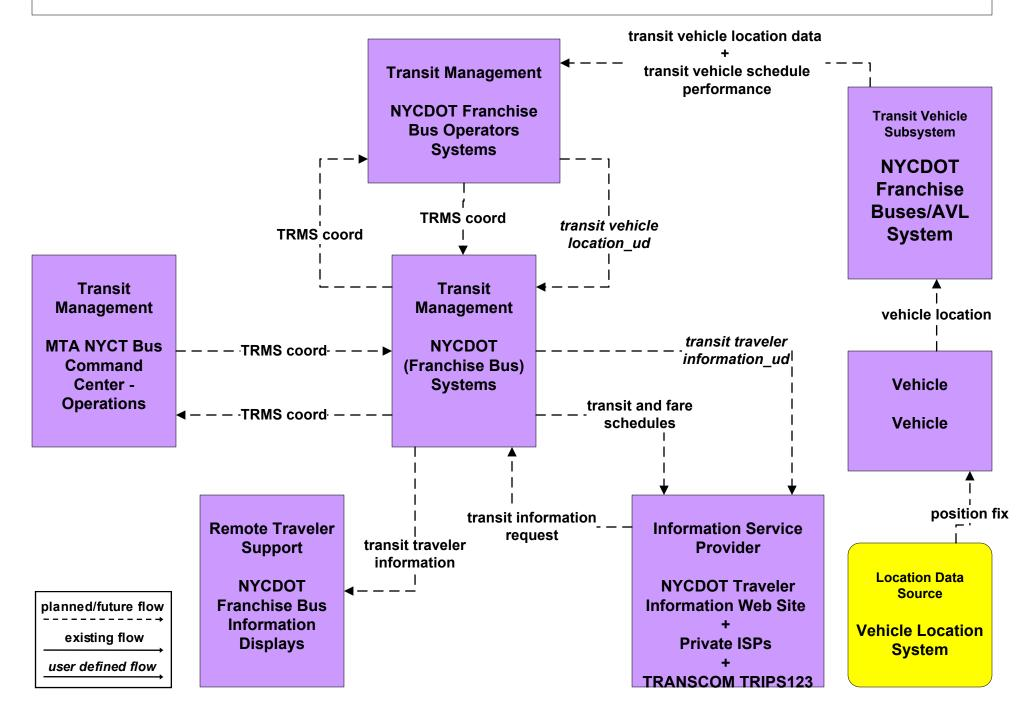
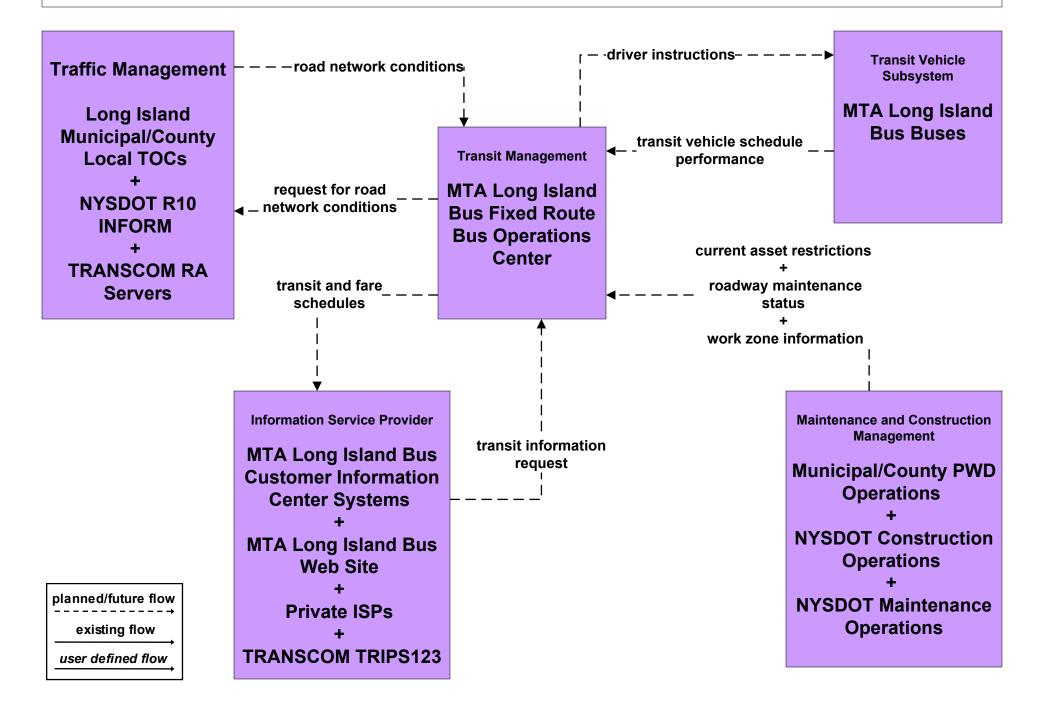
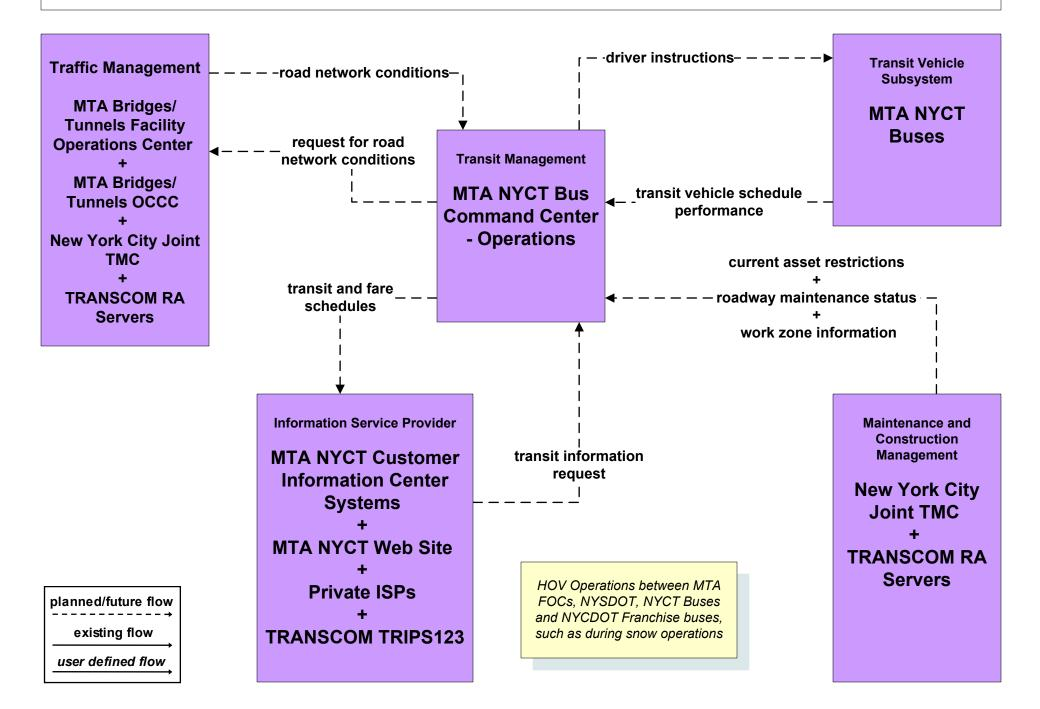
# APTS1 - Transit Vehicle Tracking NYCDOT Franchise Buses



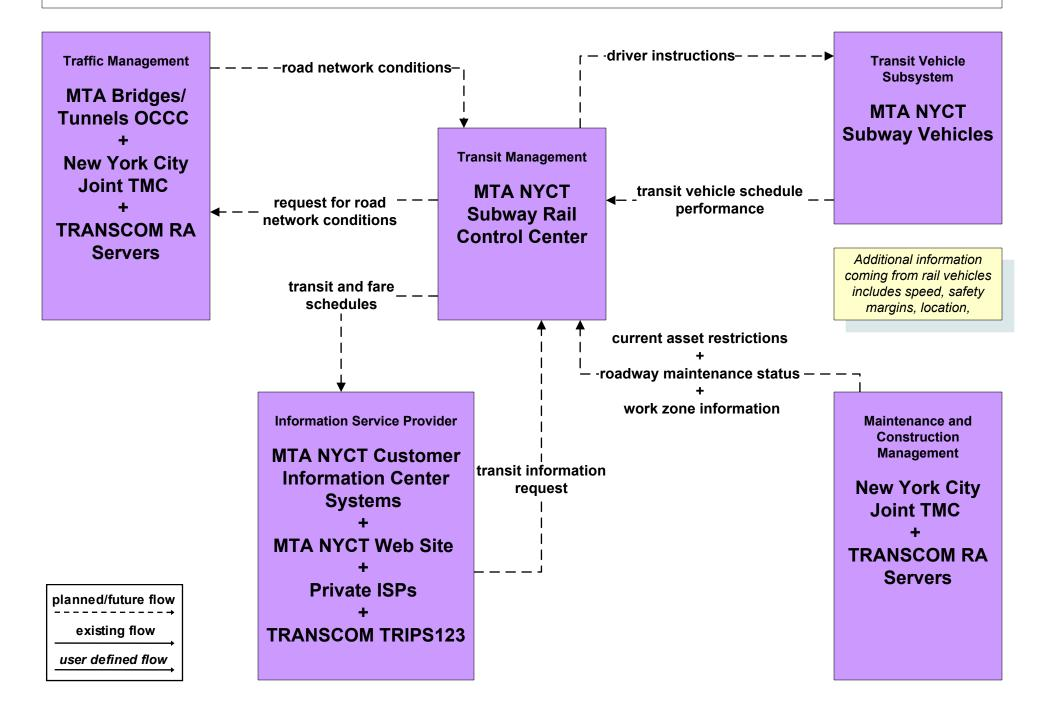
# APTS2 - Transit Fixed-Route Operations MTA Long Island Bus



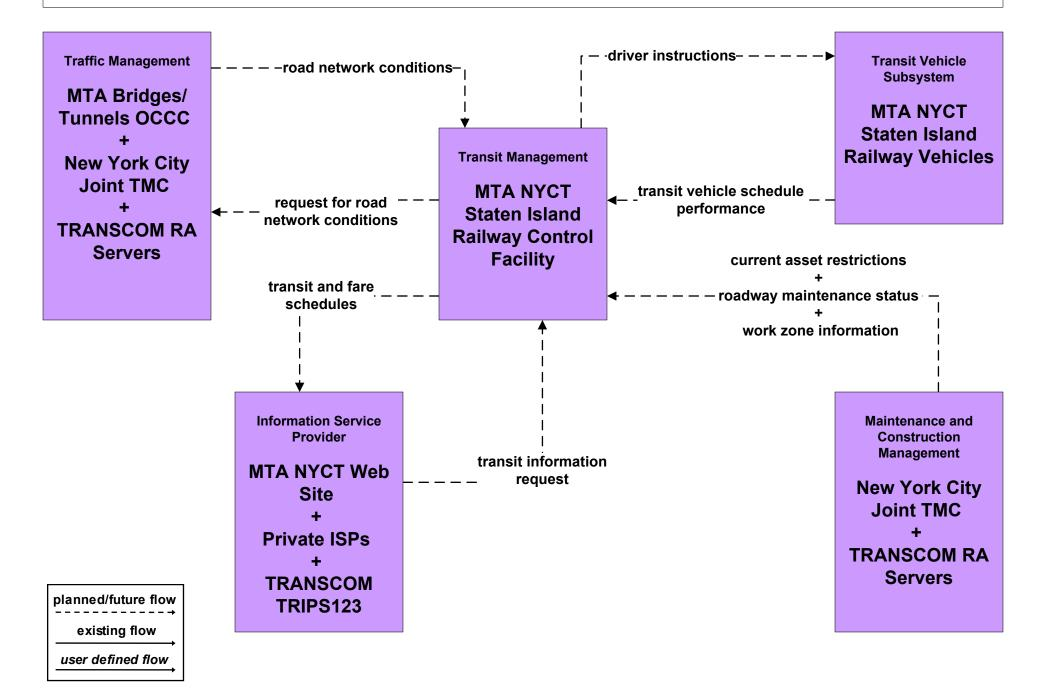
# APTS2 - Transit Fixed-Route Operations MTA NYC Transit Bus (1 of 2)



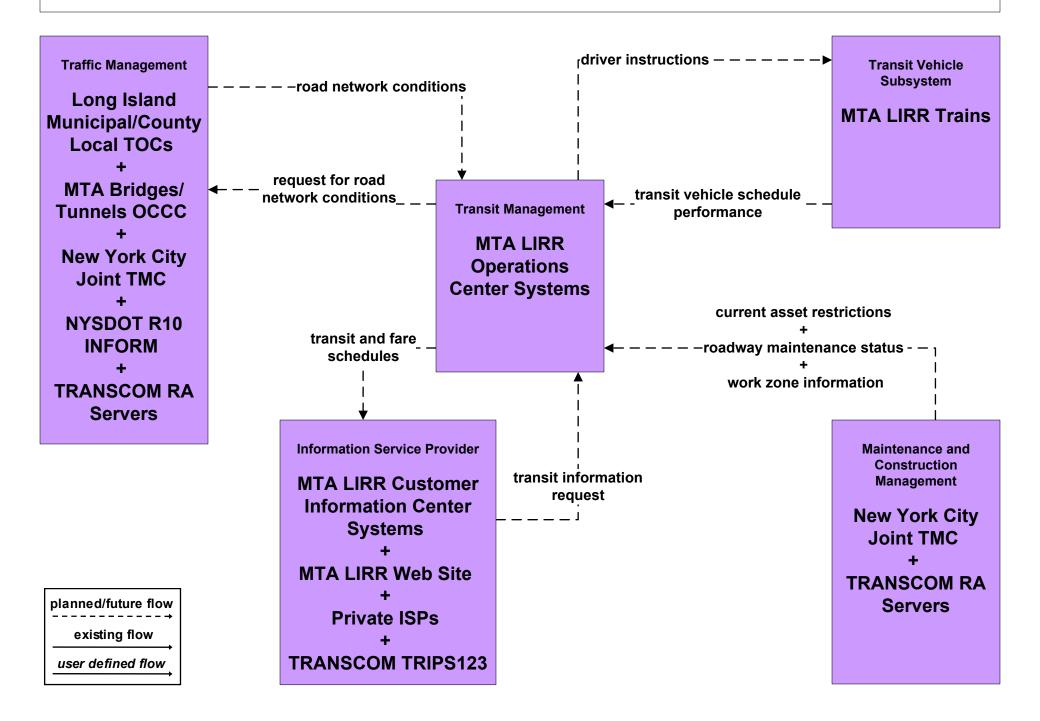
# APTS2 - Transit Fixed-Route Operations MTA NYC Transit Subway (1 of 2)



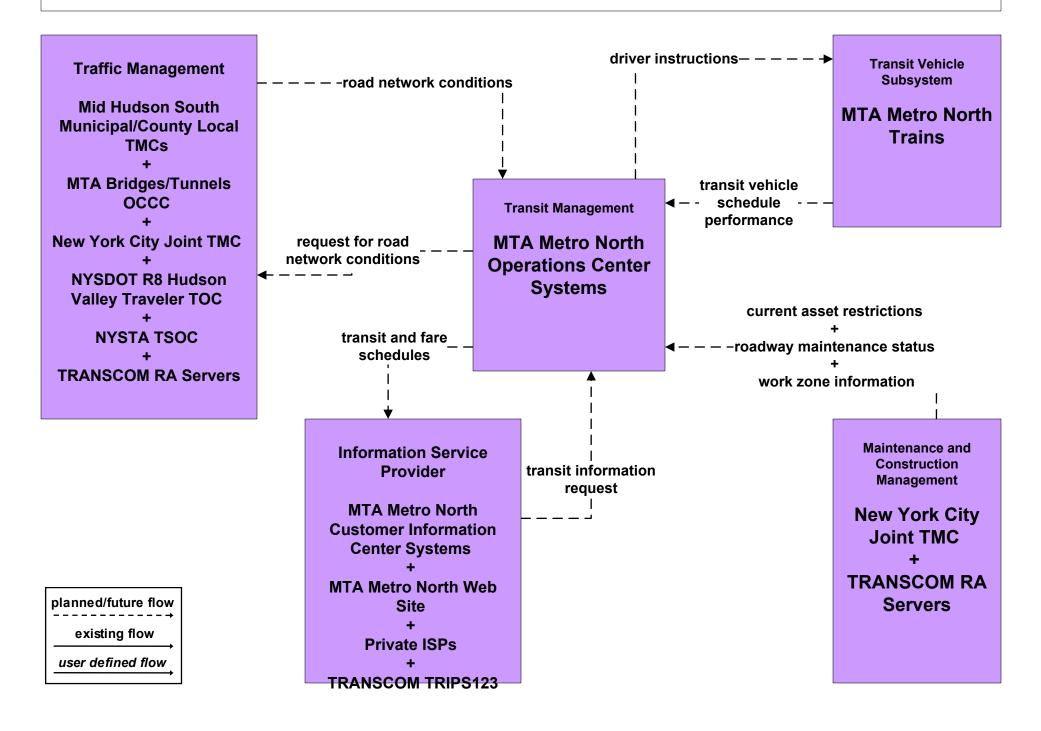
## APTS2 - Transit Fixed-Route Operations MTA NYCT Staten Island Railway



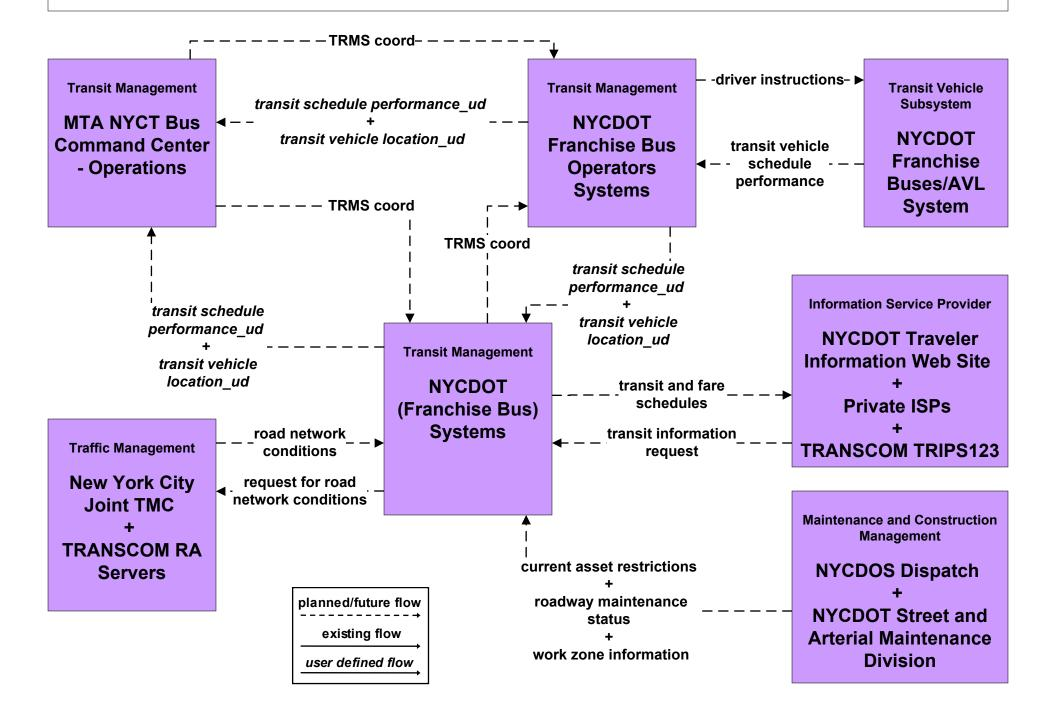
# APTS2 - Transit Fixed-Route Operations MTA Long Island Rail Road



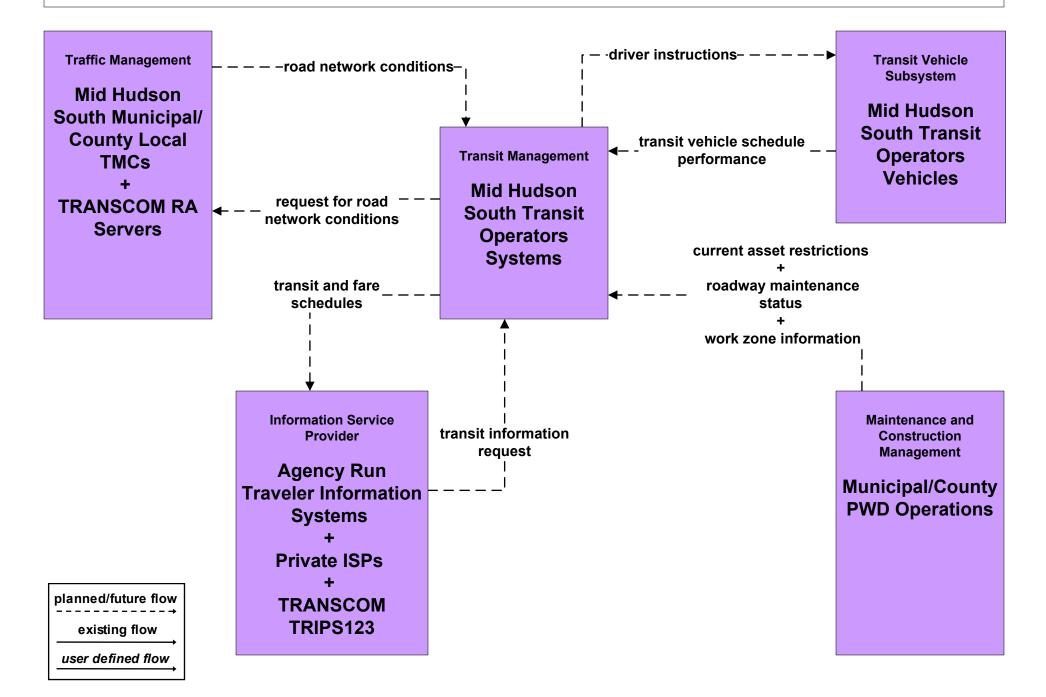
# APTS2 - Transit Fixed-Route Operations MTA Metro North Railroad



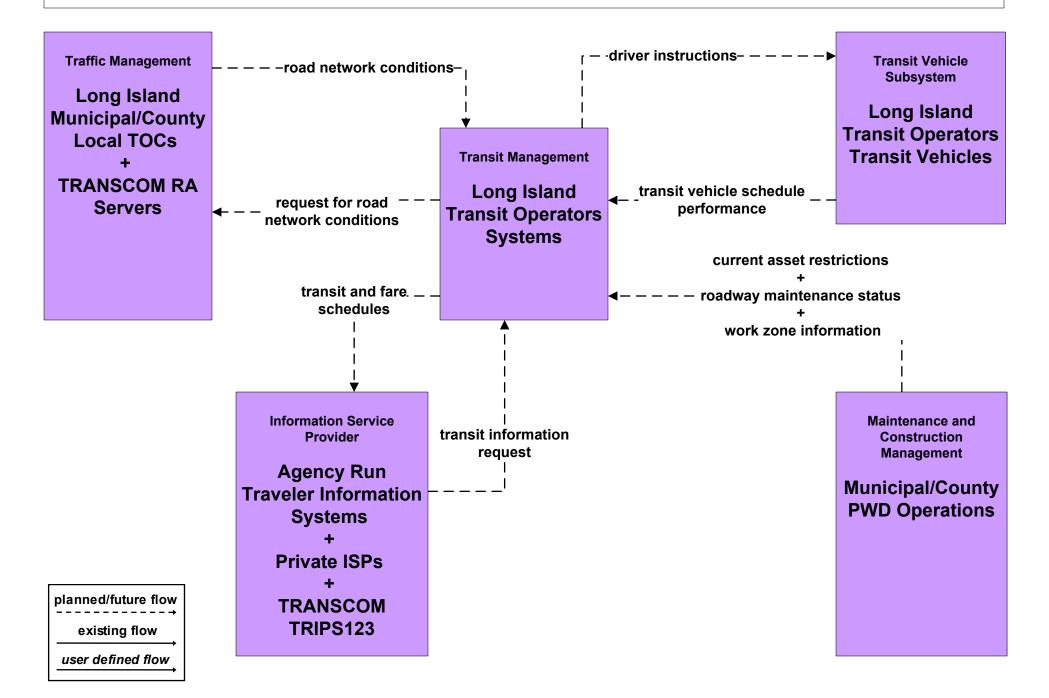
#### APTS2 - Transit Fixed-Route Operations NYCDOT Franchise Buses



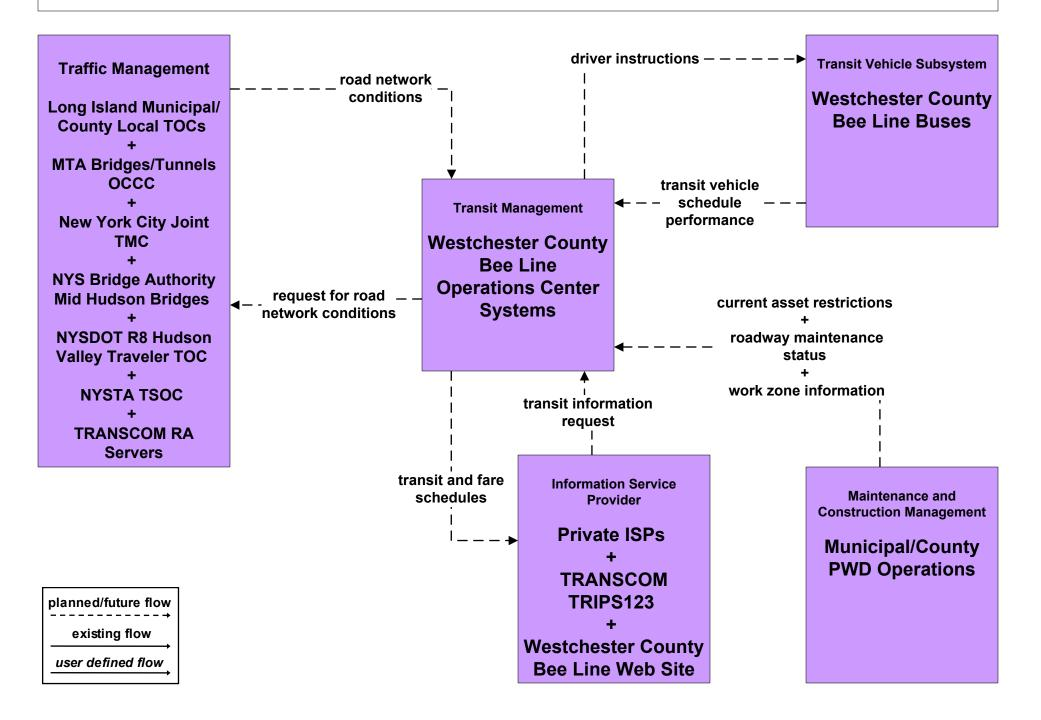
## APTS2 - Transit Fixed-Route Operations Mid Hudson South Operators Systems



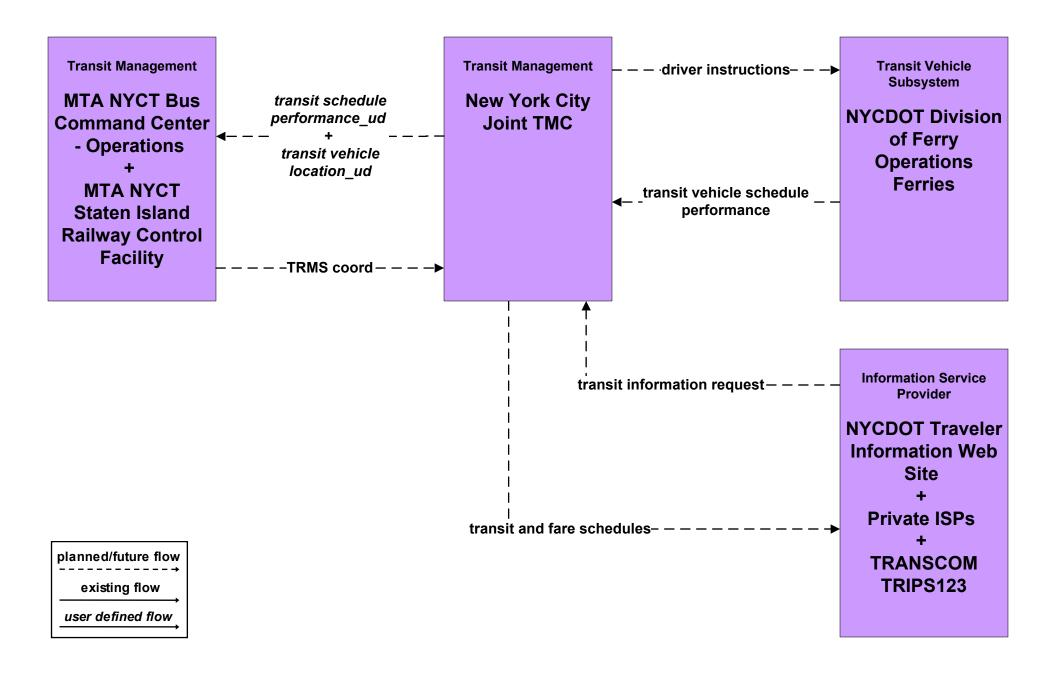
## APTS2 - Transit Fixed-Route Operations Long Island Transit Operators Systems



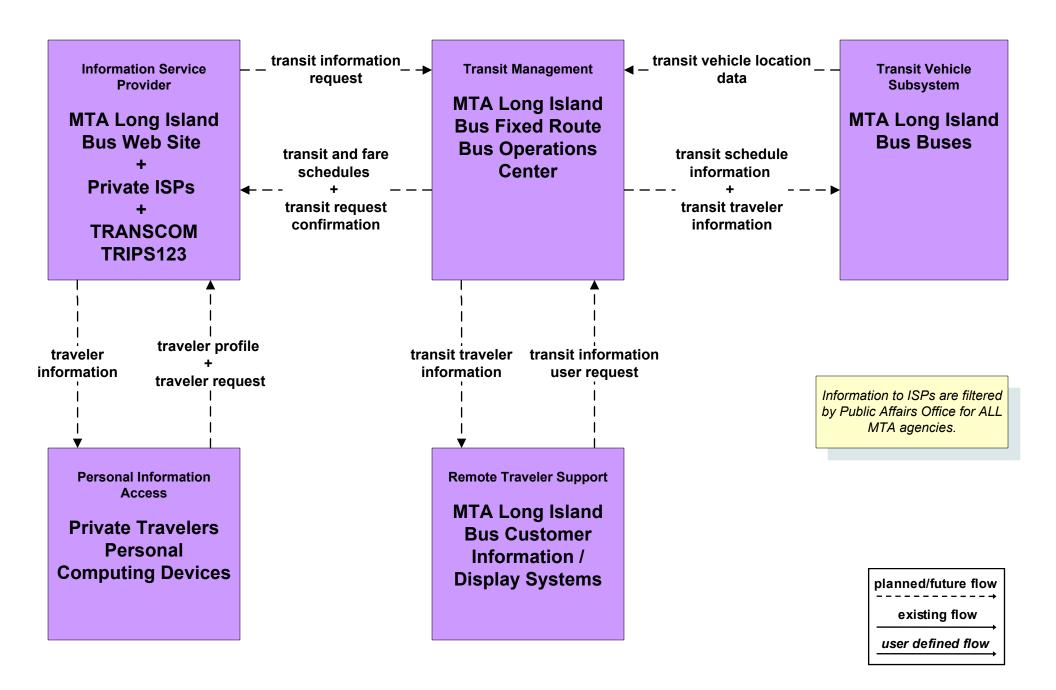
## APTS2 - Transit Fixed-Route Operations Westchester County Bee Line



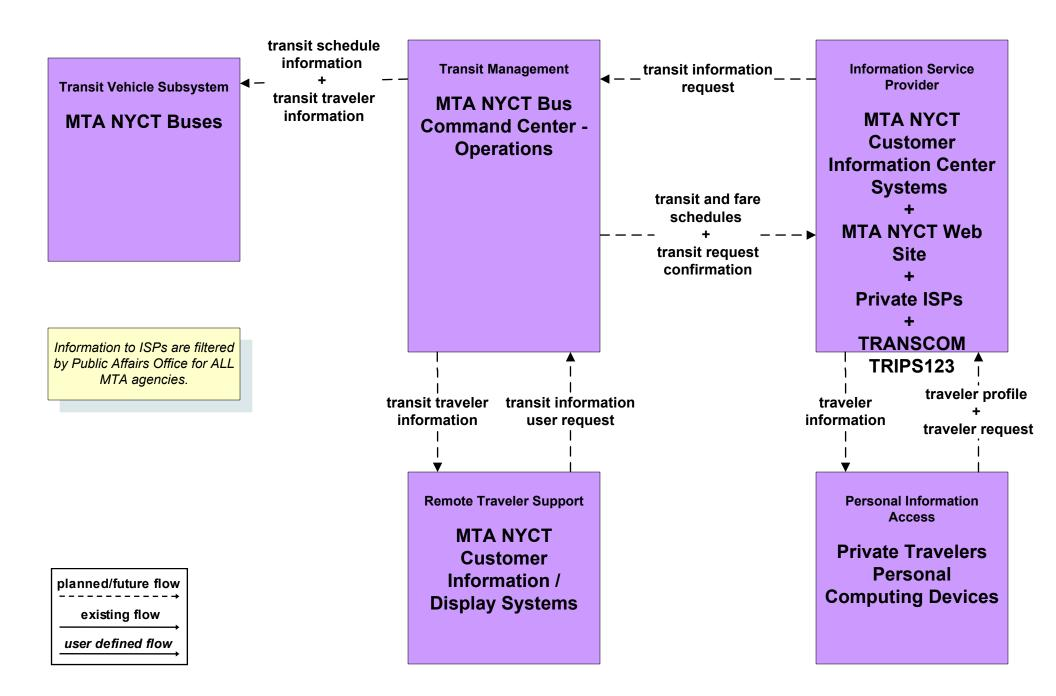
### APTS2 - Transit Fixed-Route Operations NYCDOT Division of Ferry Operations



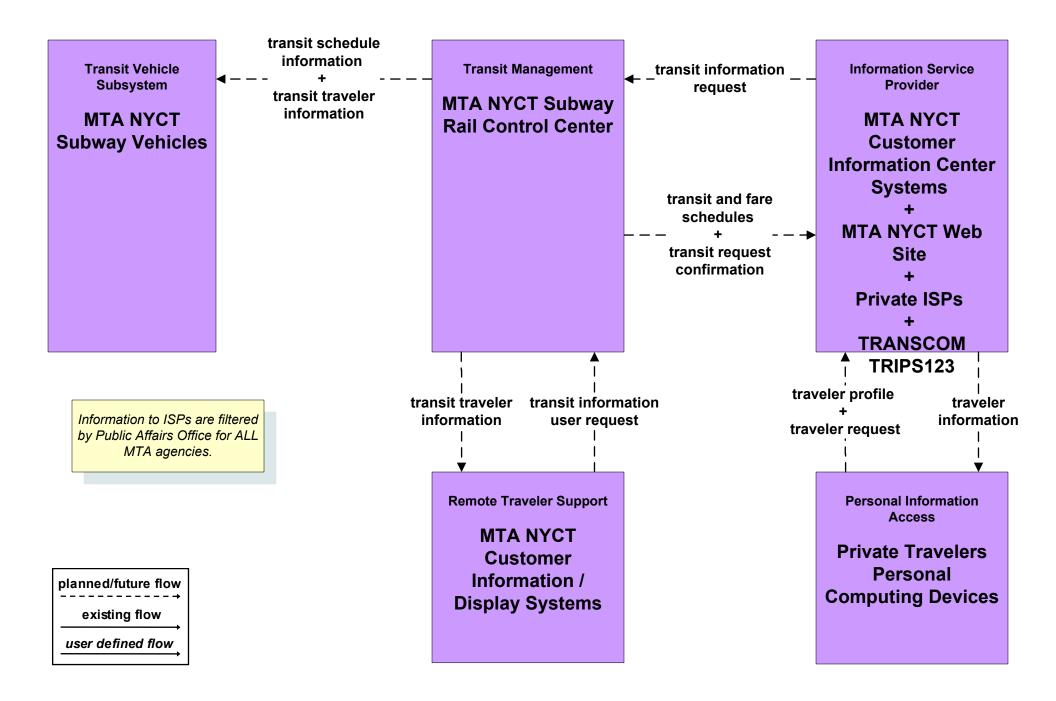
# APTS8 - Transit Traveler Information MTA Long Island Bus



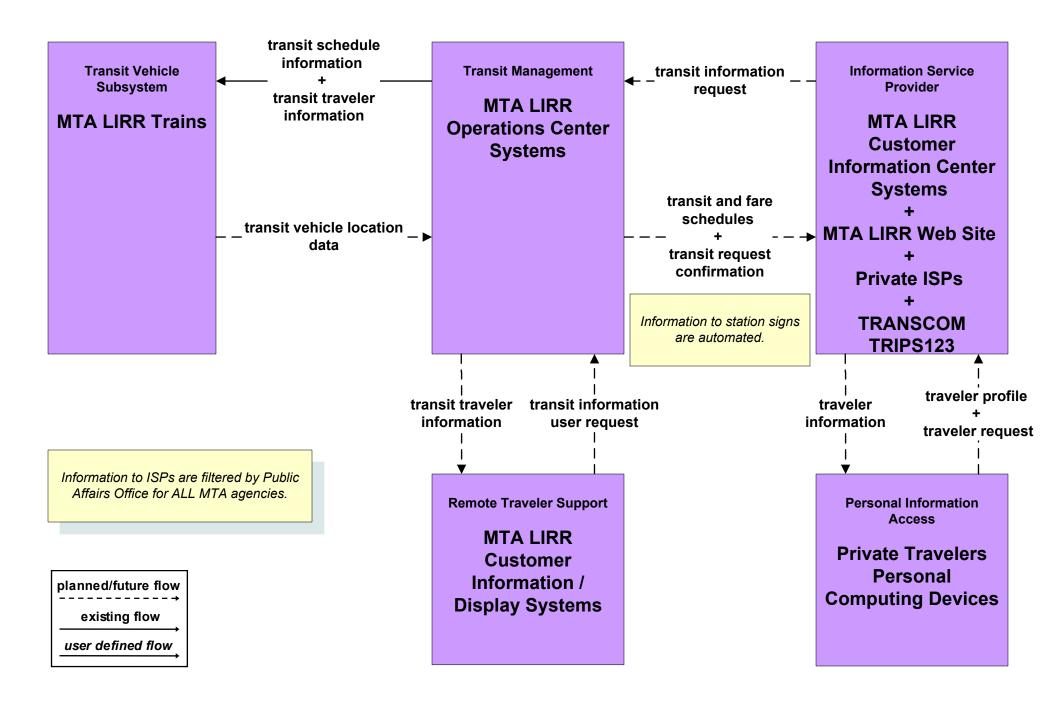
## APTS8 - Transit Traveler Information MTA NYC Transit Bus (1 of 2)



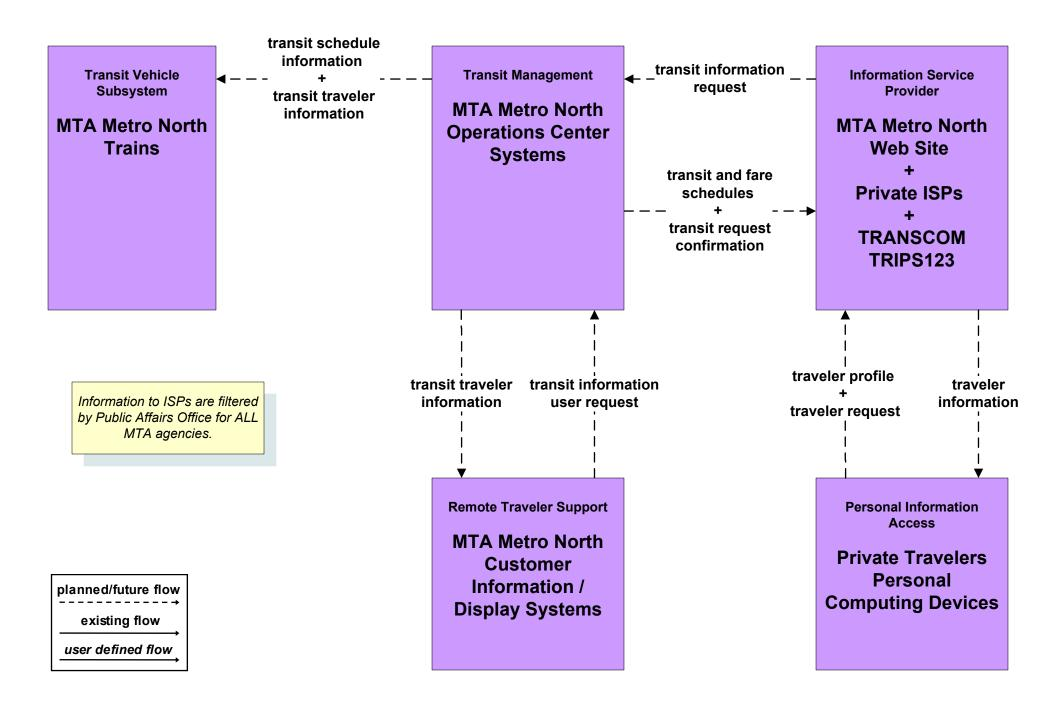
## APTS8 - Transit Traveler Information MTA NYC Transit Subway



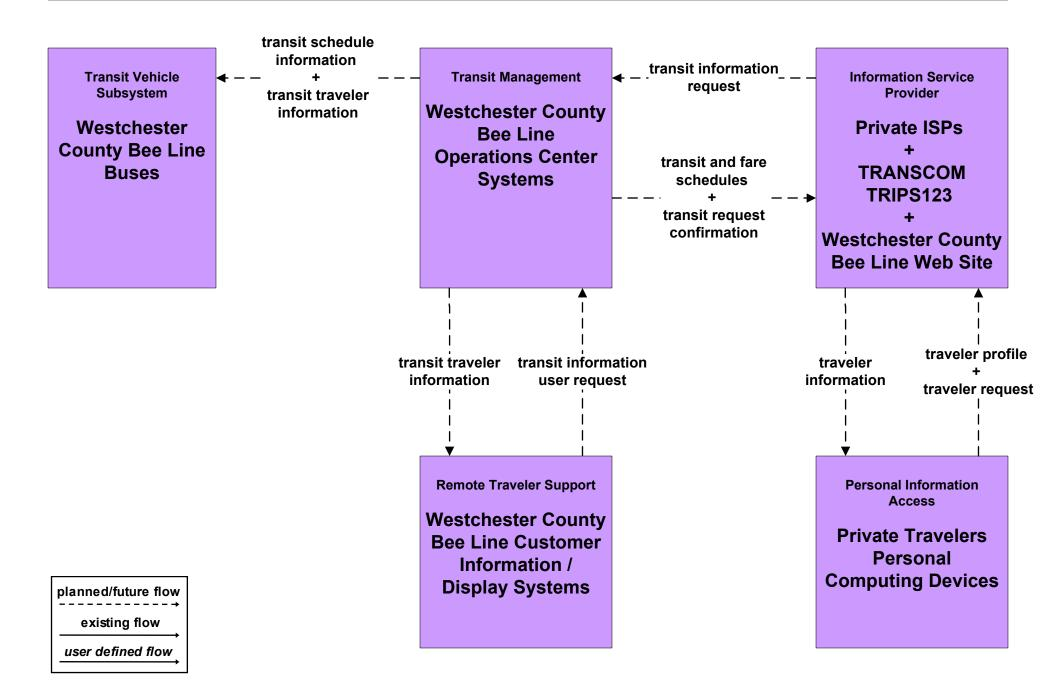
## APTS8 - Transit Traveler Information MTA Long Island Rail Road

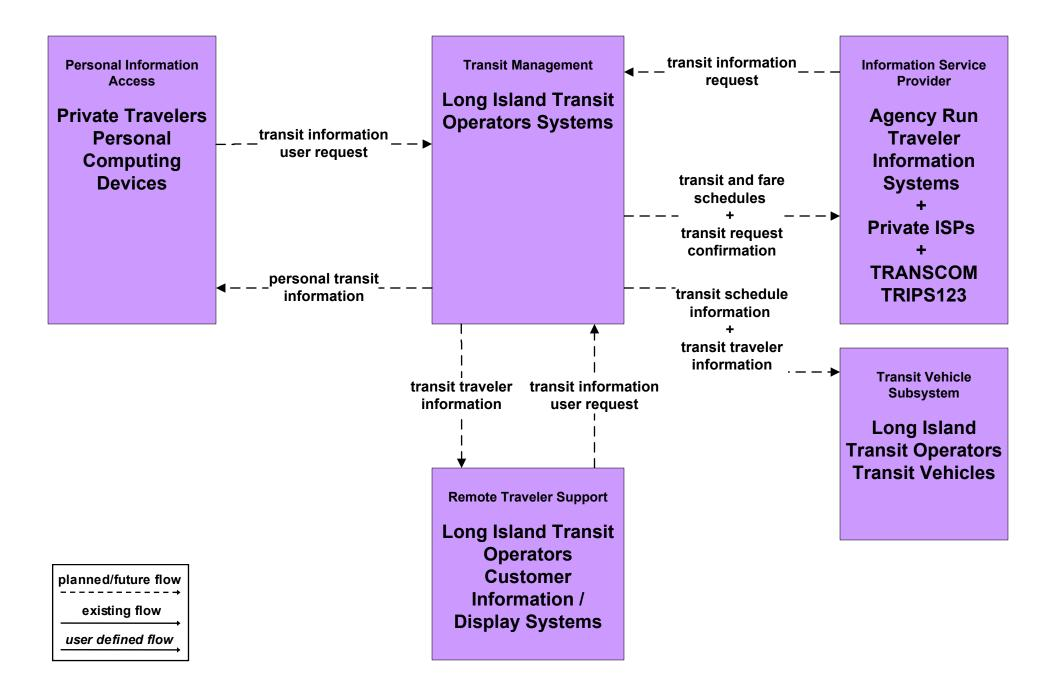


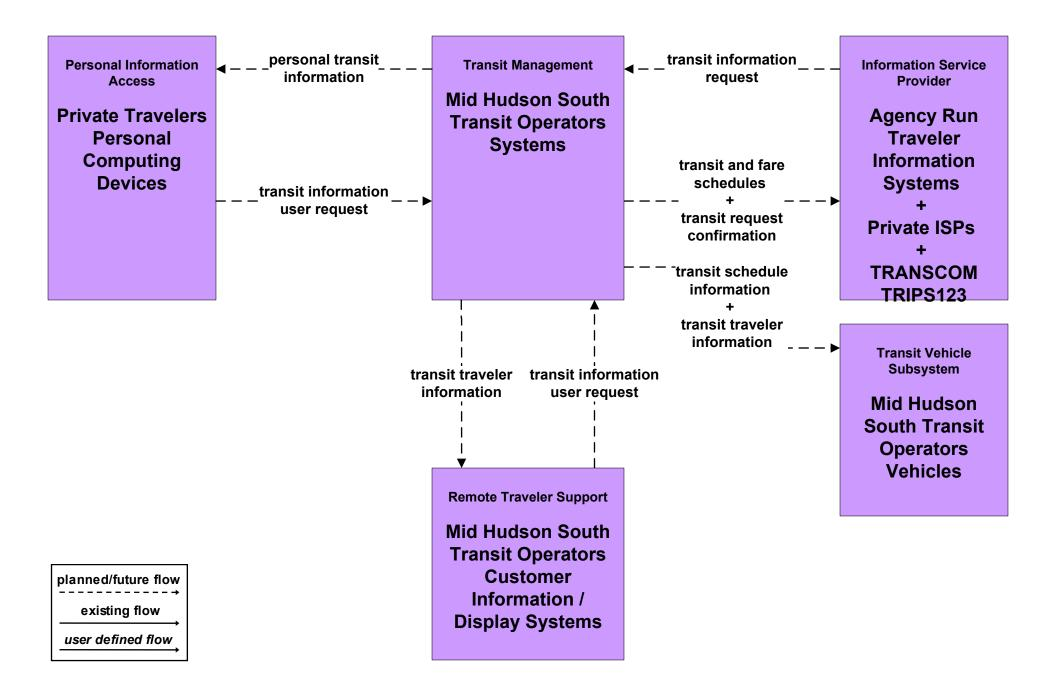
## APTS8 - Transit Traveler Information MTA Metro North Railroad

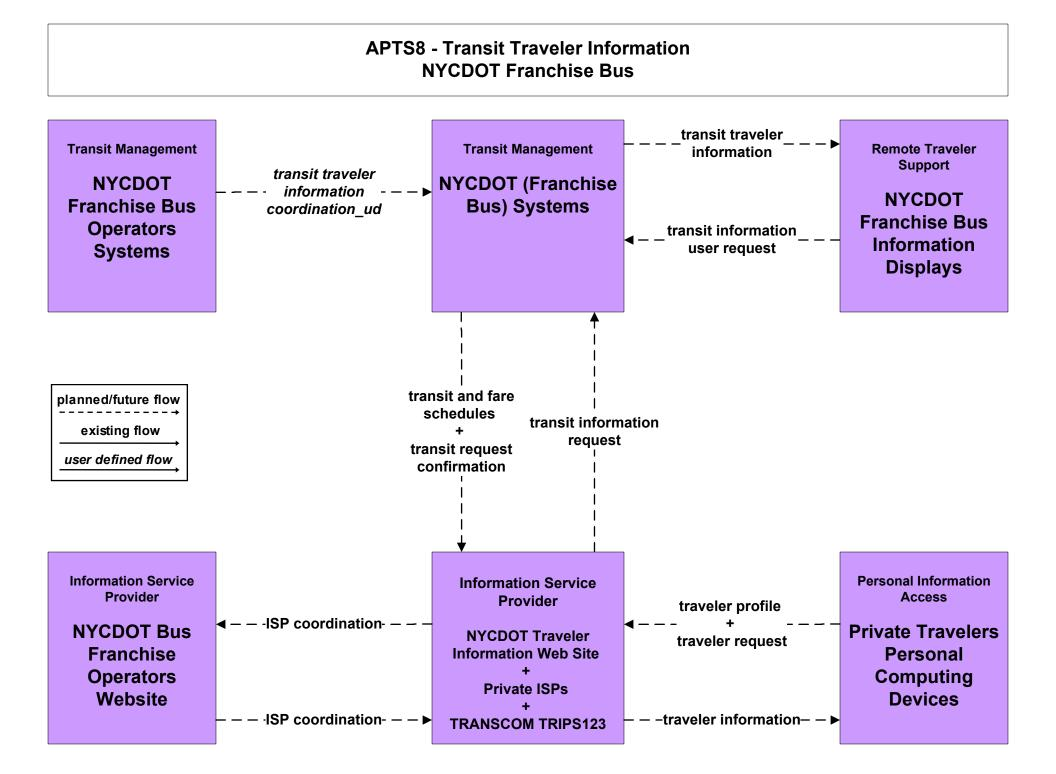


## APTS8 - Transit Traveler Information Westchester County Bee Line

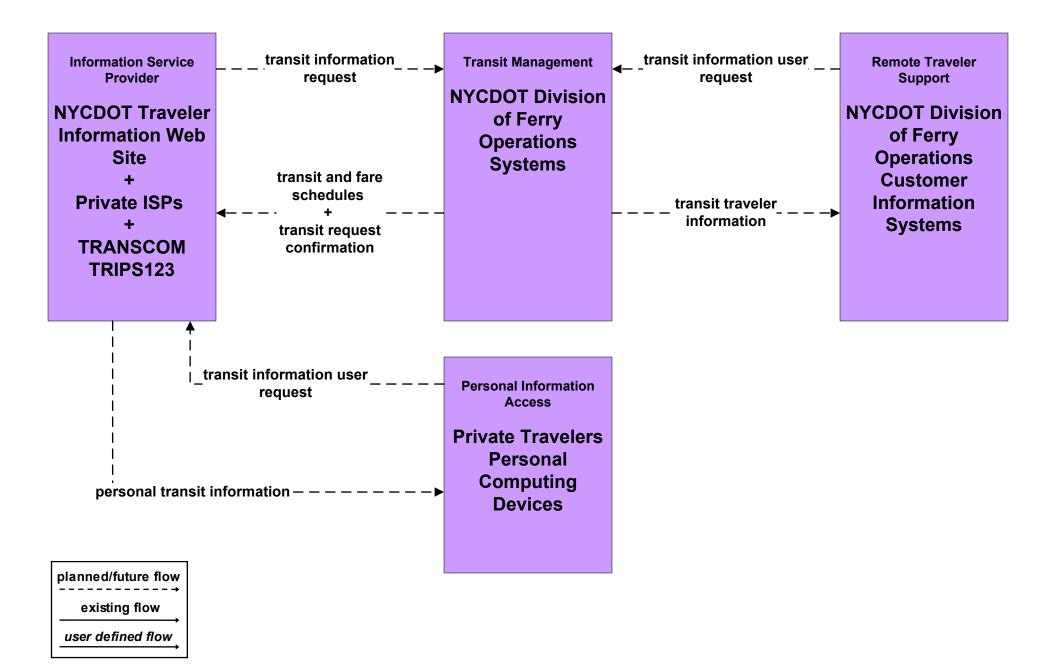




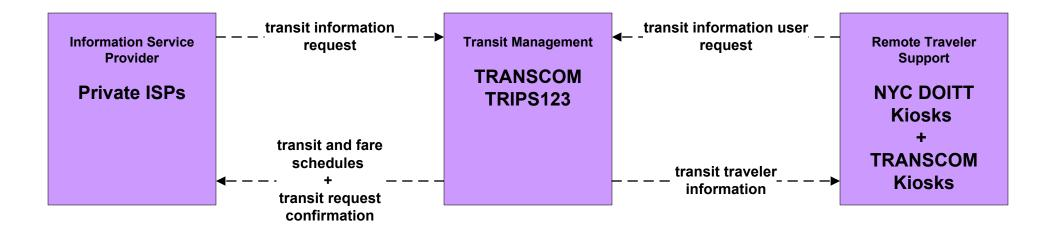




#### APTS8 - Transit Traveler Information NYCDOT Ferries and Licensed Ferries

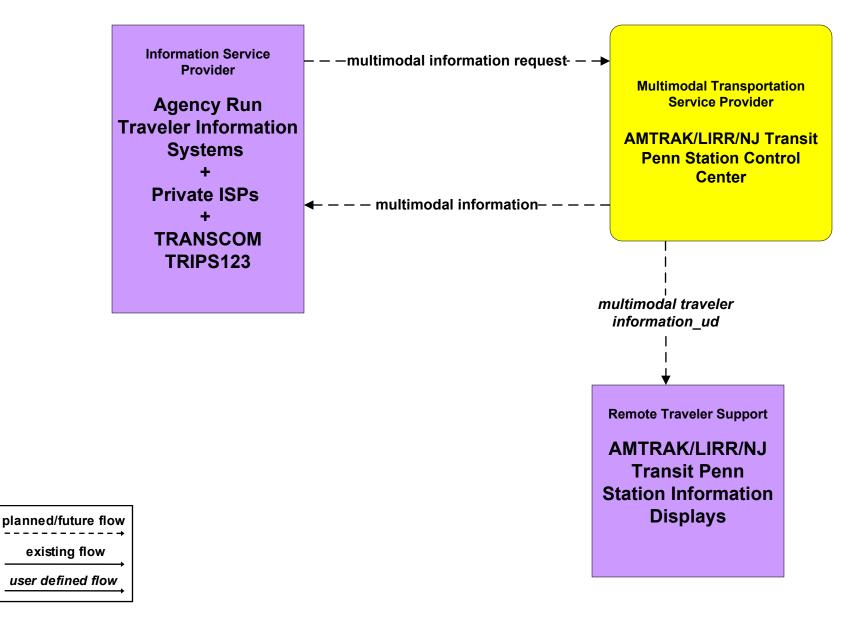


## APTS8 - Transit Traveler Information TRANSCOM

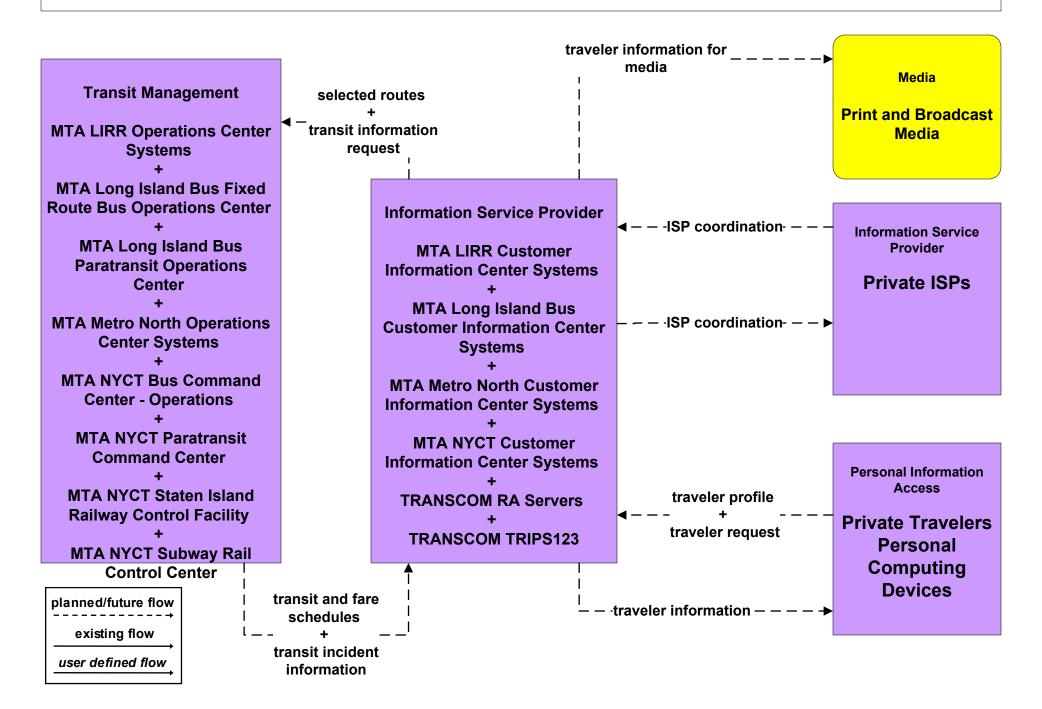


planned/future flow existing flow user defined flow

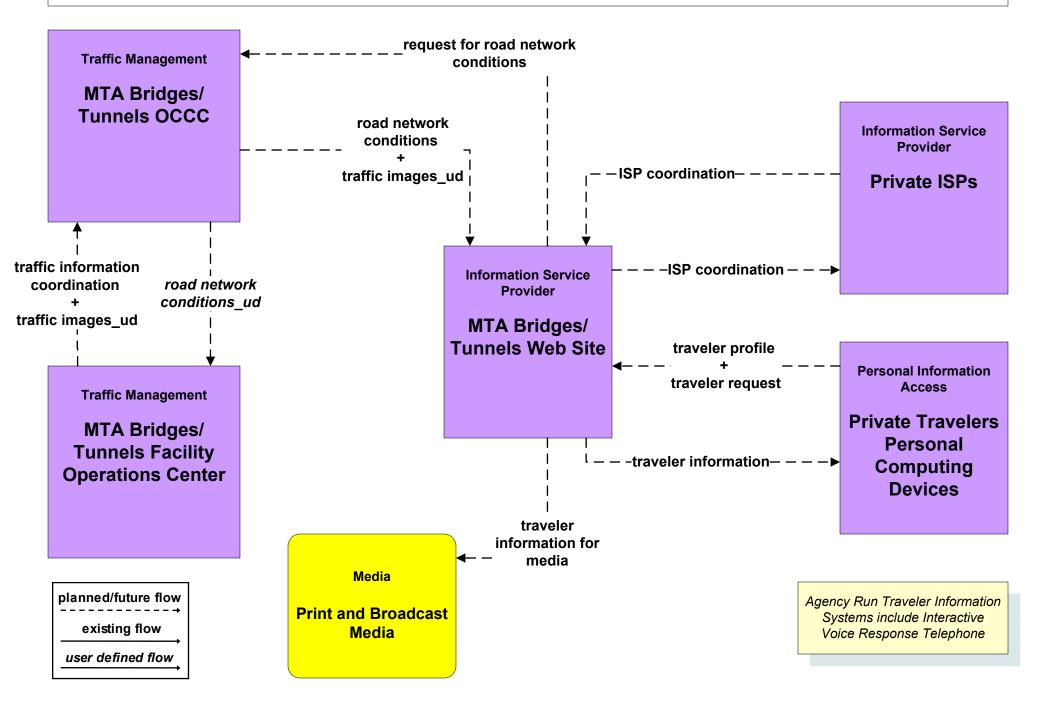
#### APTS8 - Transit Traveler Information Pennsylvania Station



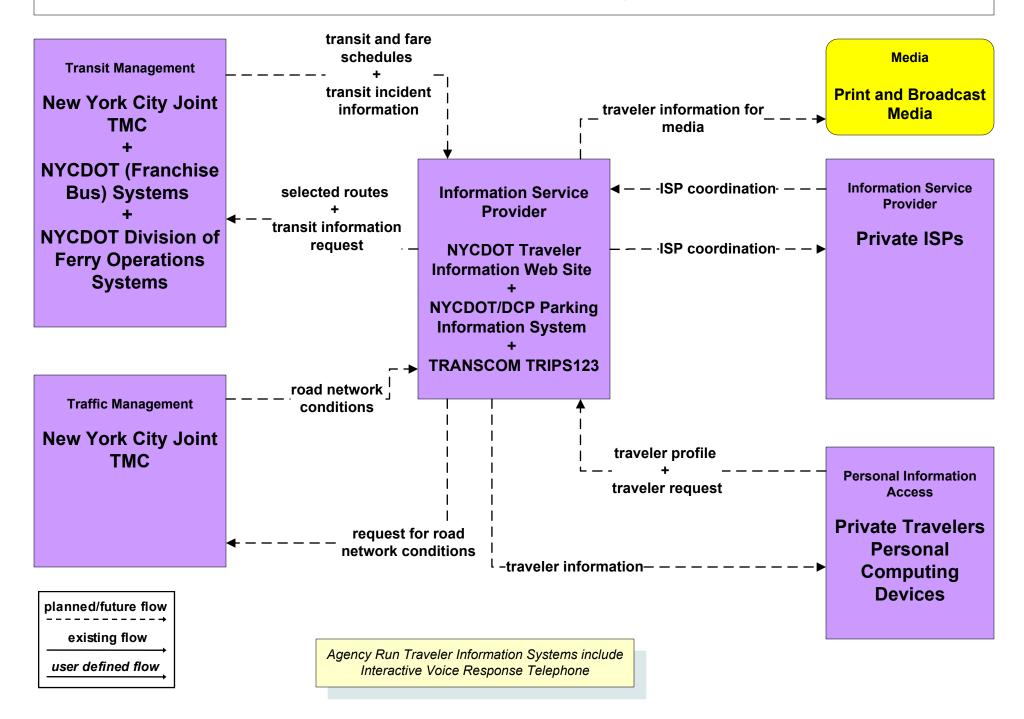
## ATIS2 - Interactive Traveler Information MTA Traveler Information Systems



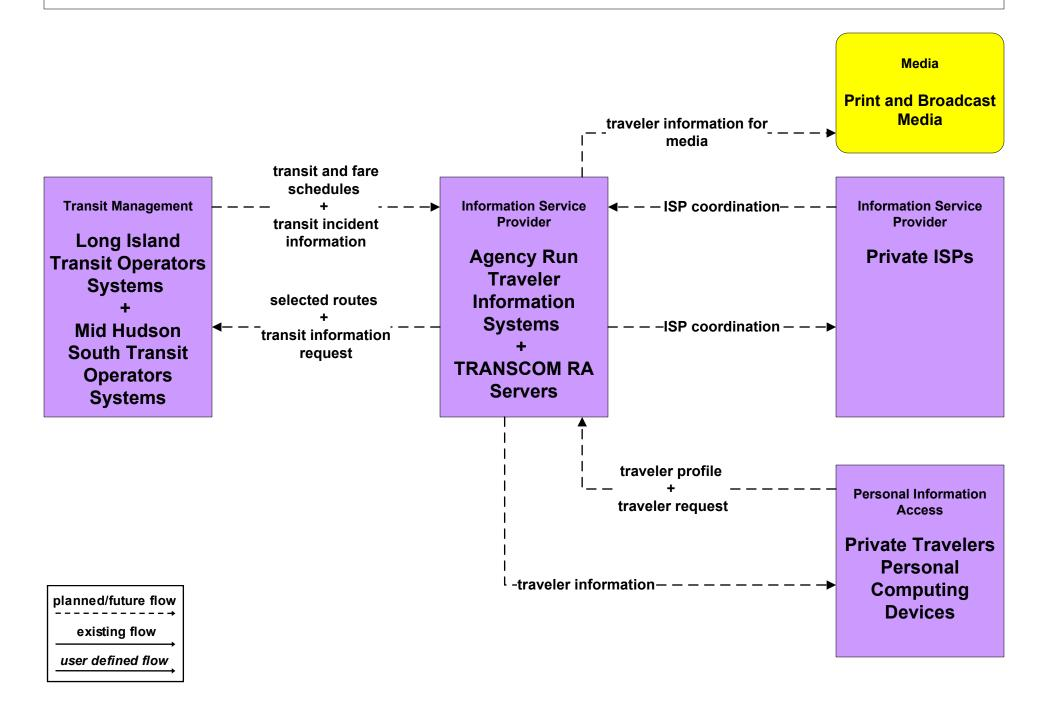
#### ATIS2 - Interactive Traveler Information MTA Bridges and Tunnels Traveler Information Systems (FUTURE)



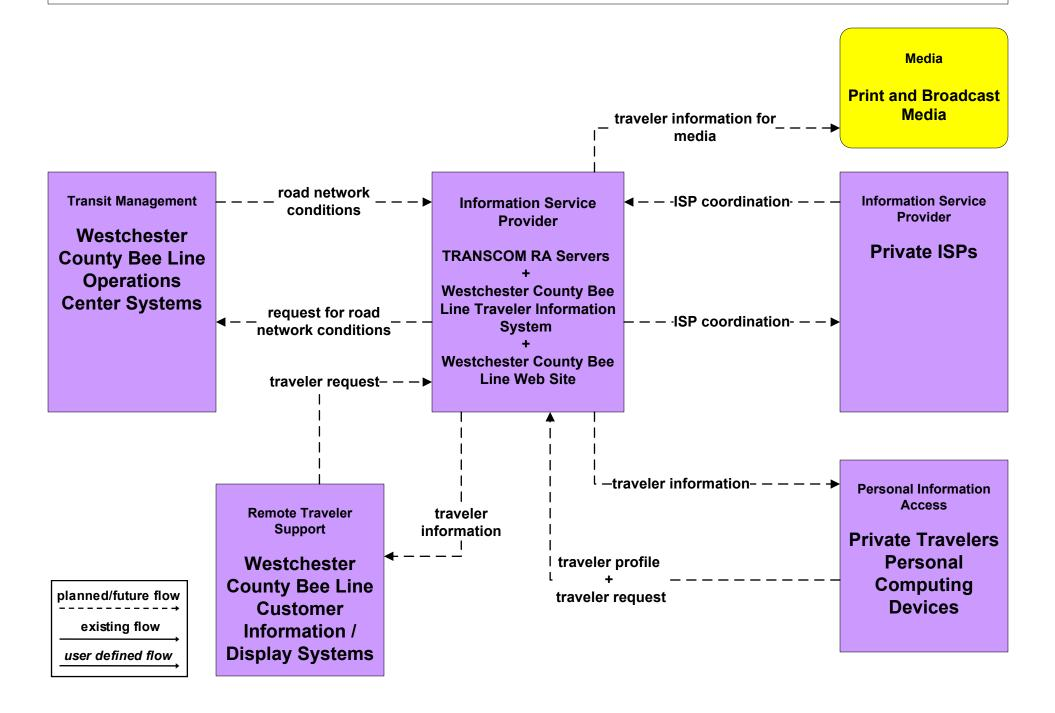
#### ATIS2 - Interactive Traveler Information NYCDOT Traveler Information Systems



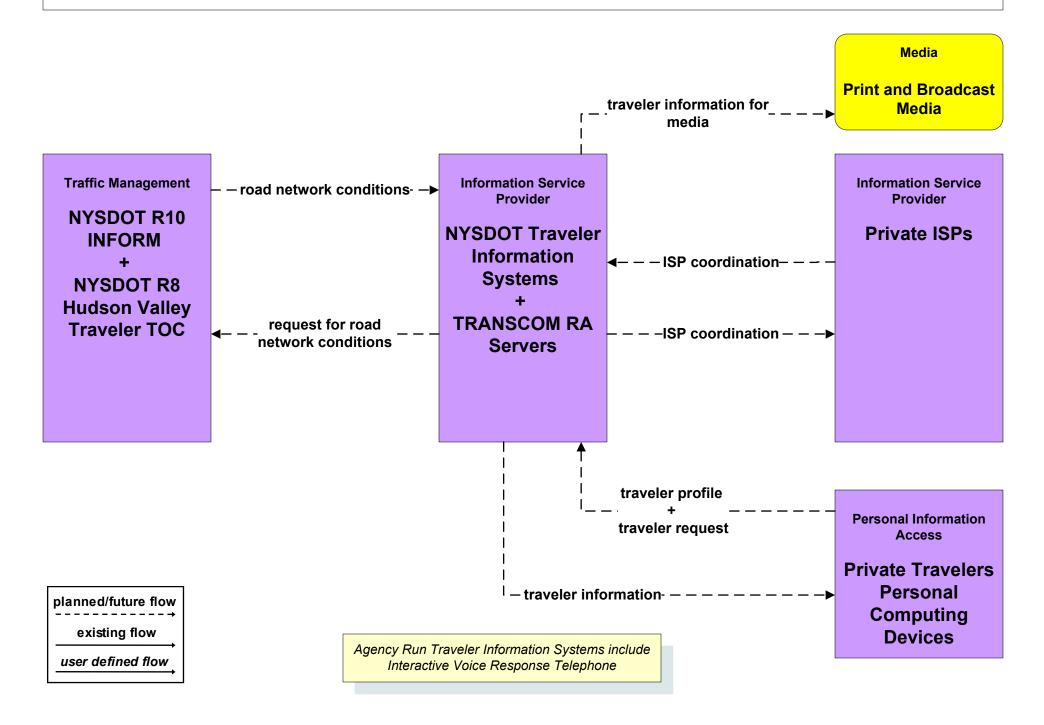
# ATIS2 - Interactive Traveler Information Long Island / Mid Hudson South Transit Operators Traveler Information Systems



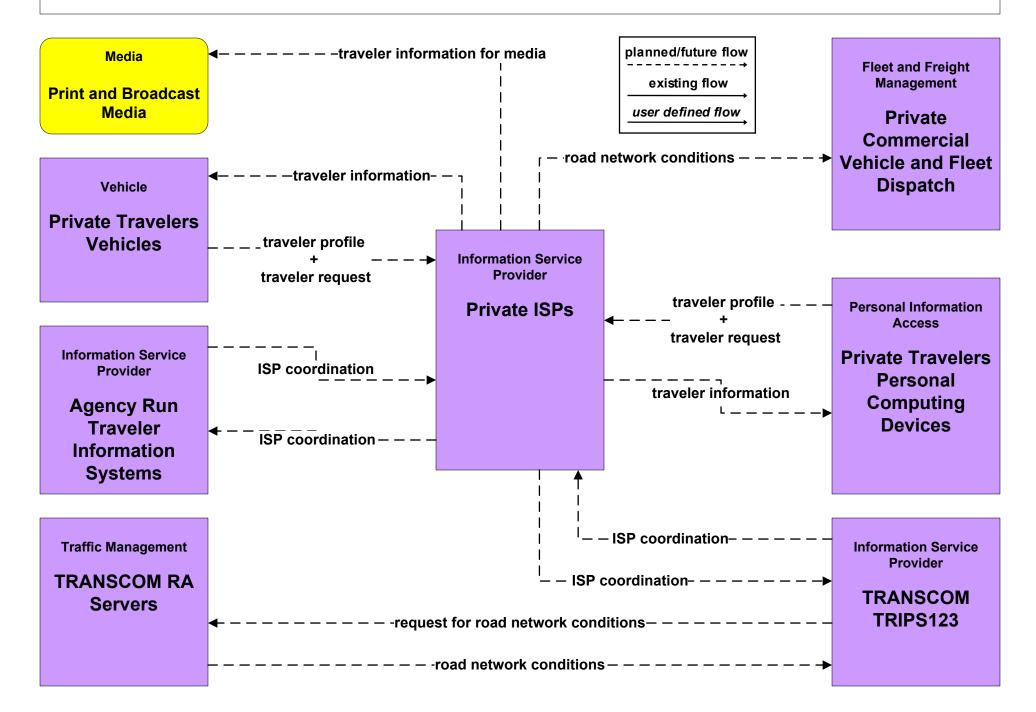
## ATIS2 - Interactive Traveler Information Westchester County Bee Line Traveler Information Systems



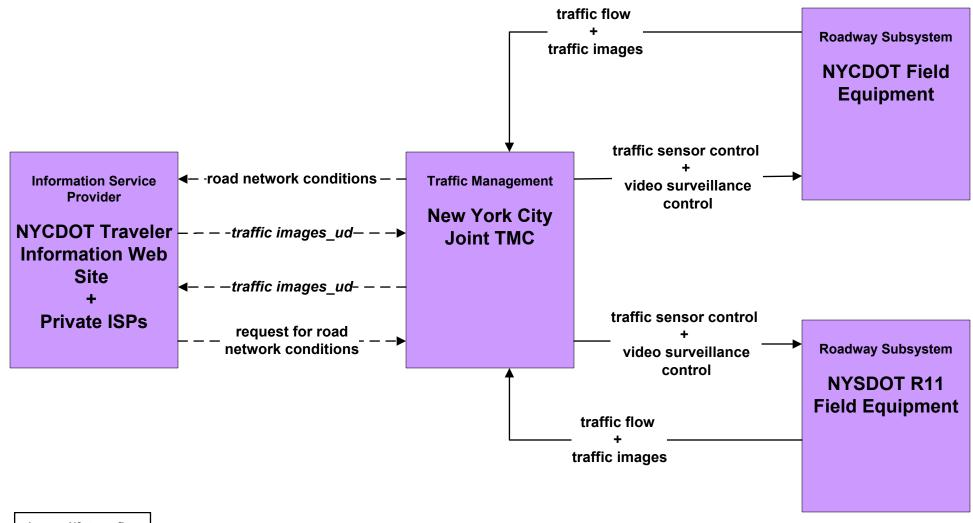
#### ATIS2 - Interactive Traveler Information NYSDOT Traveler Information Systems



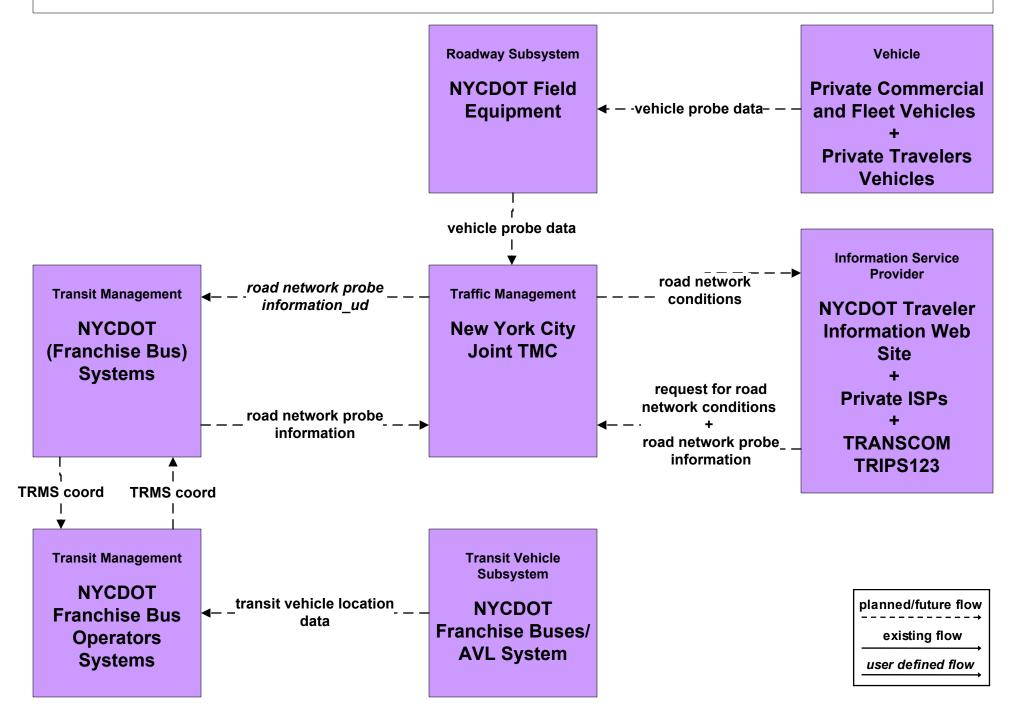
## ATIS2 - Broadcast Traveler Information Private ISPs



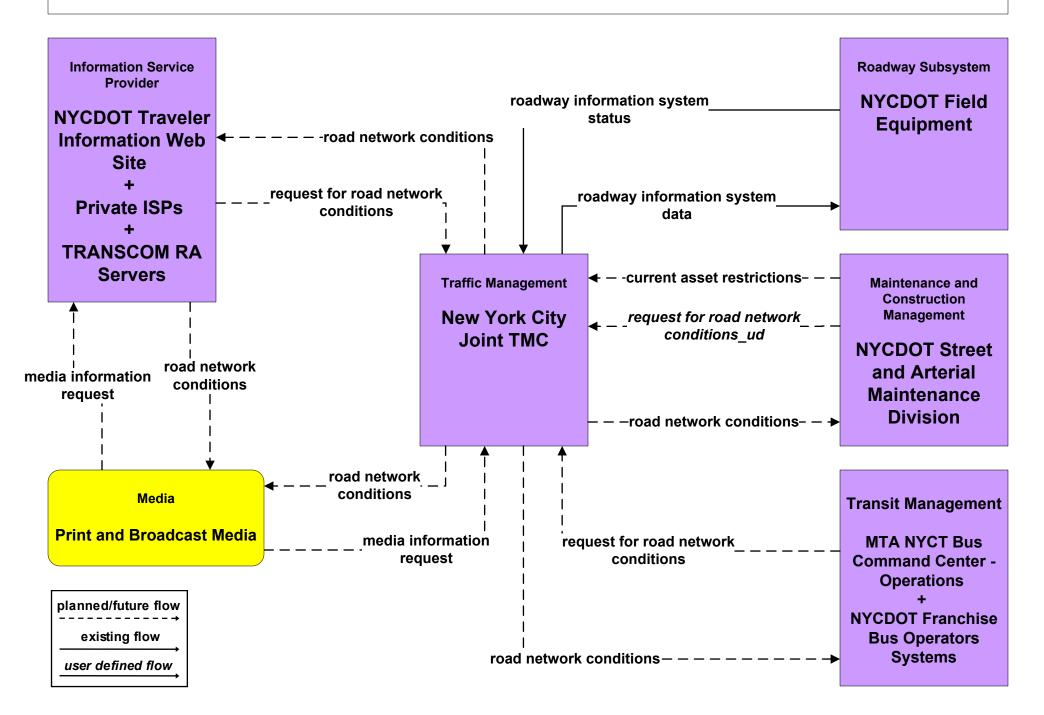
# ATMS01 - Network Surveillance New York City Joint TMC



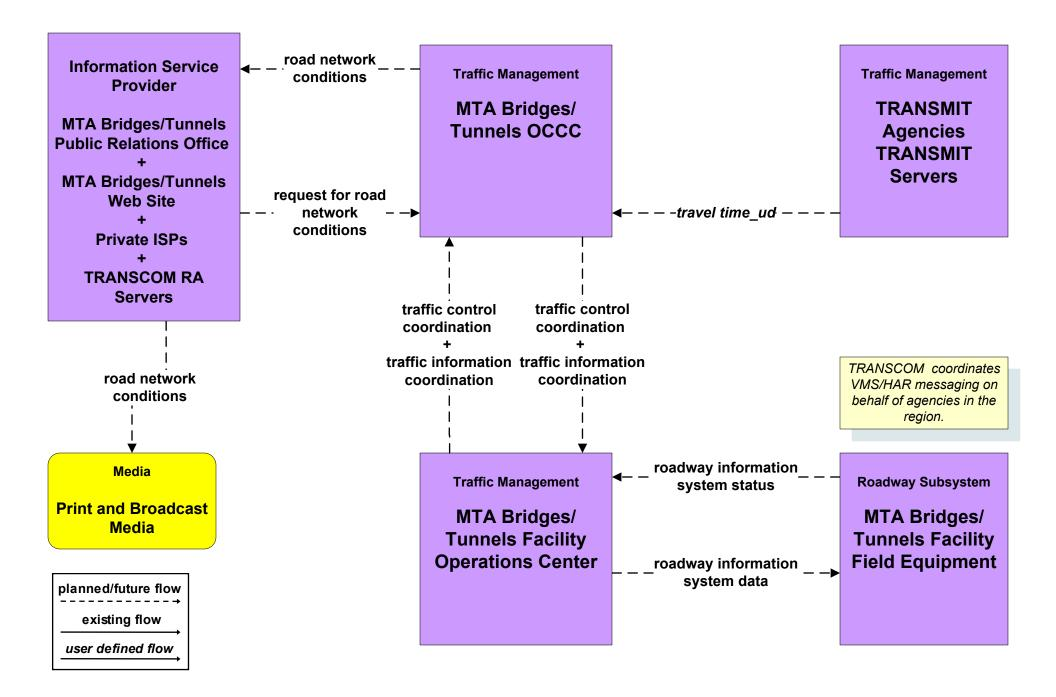
# ATMS02 - Probe Surveillance New York City Joint TMC

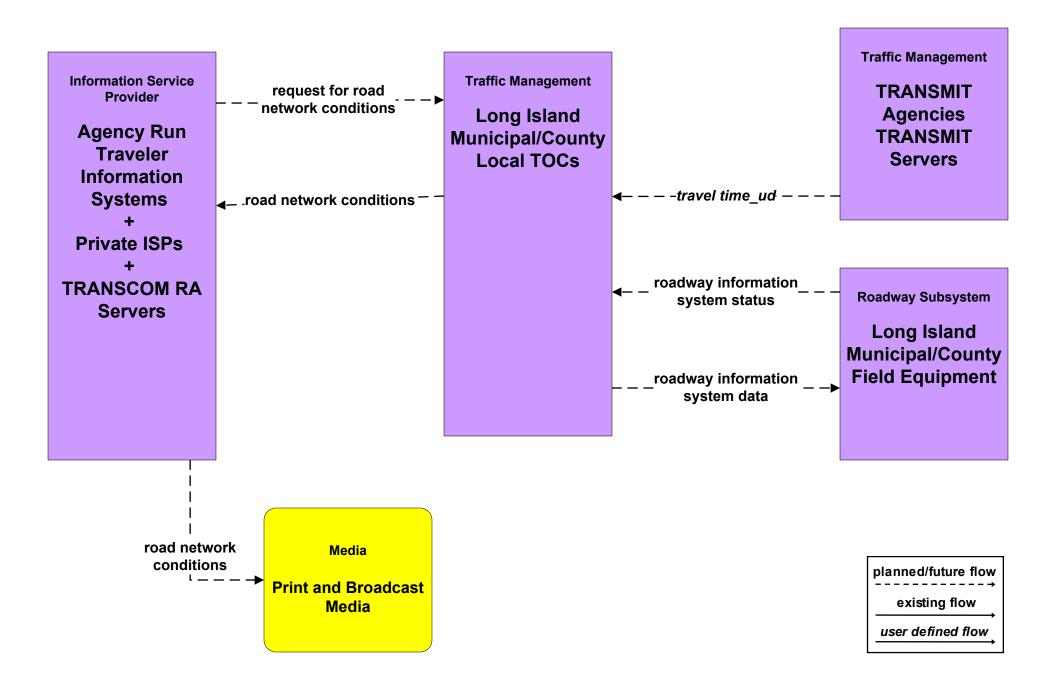


## ATMS06 - Traffic Information Dissemination New York City Joint TMC

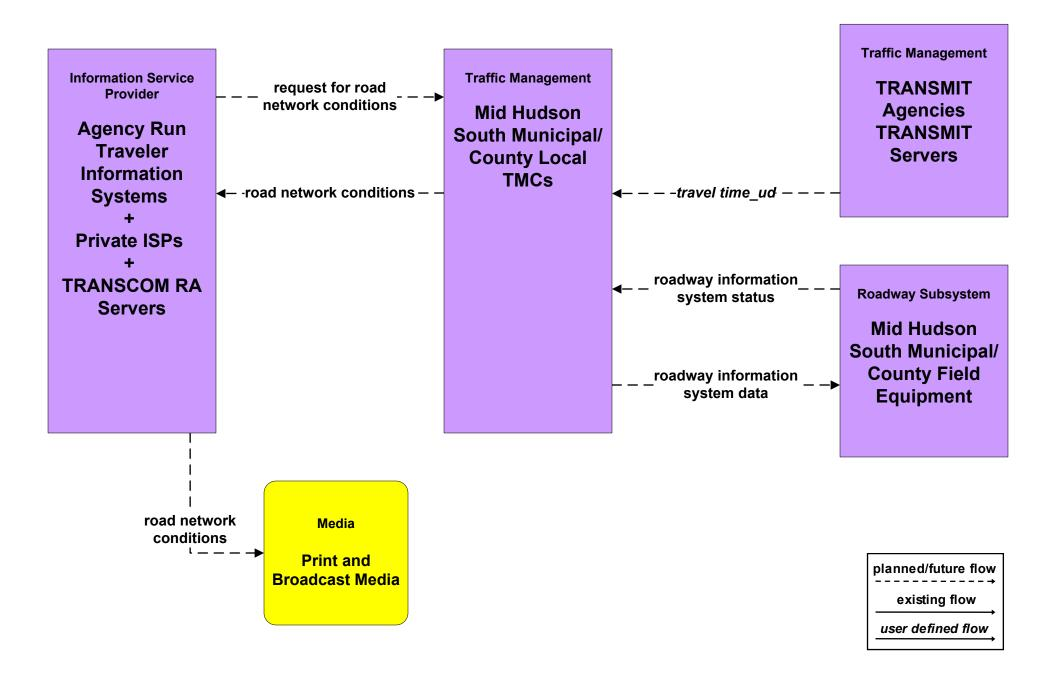


## ATMS06 - Traffic Information Dissemination MTA Bridges and Tunnels

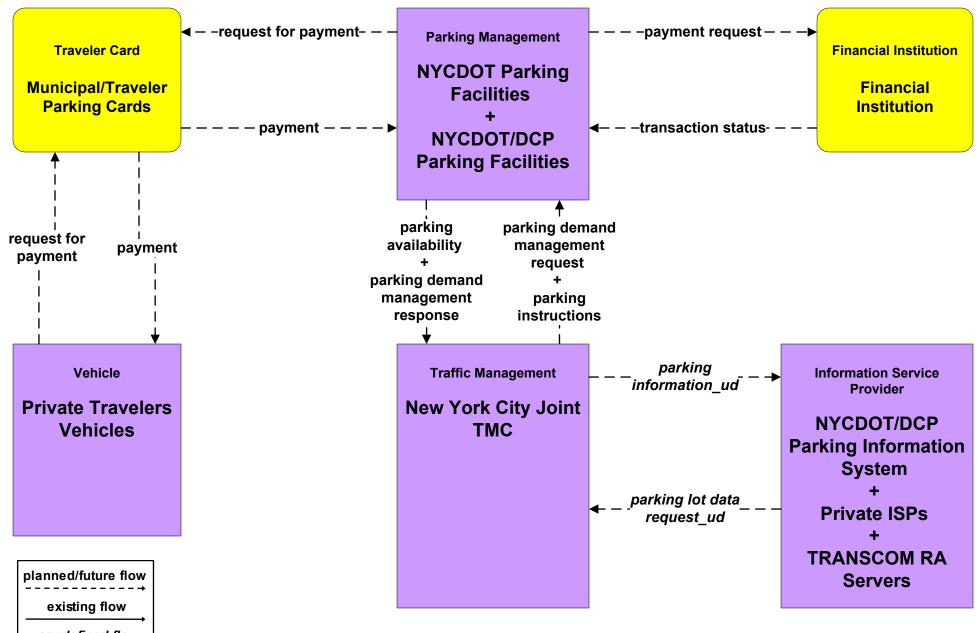




ATMS06 - Traffic Information Dissemination Mid Hudson South Municipal/County TMCs

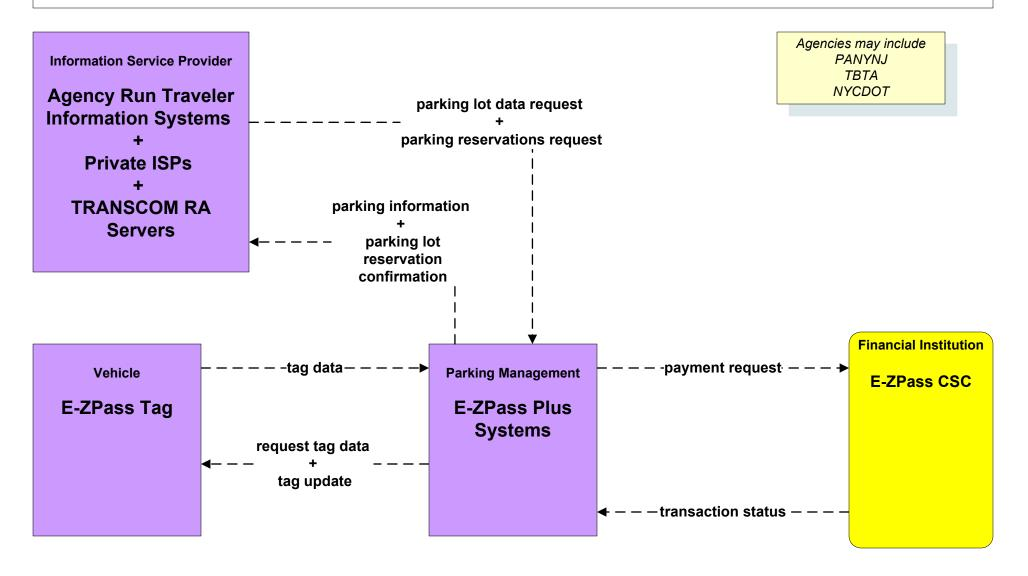


## ATMS16 - Parking Facility Management NYCDOT DOT/DCP



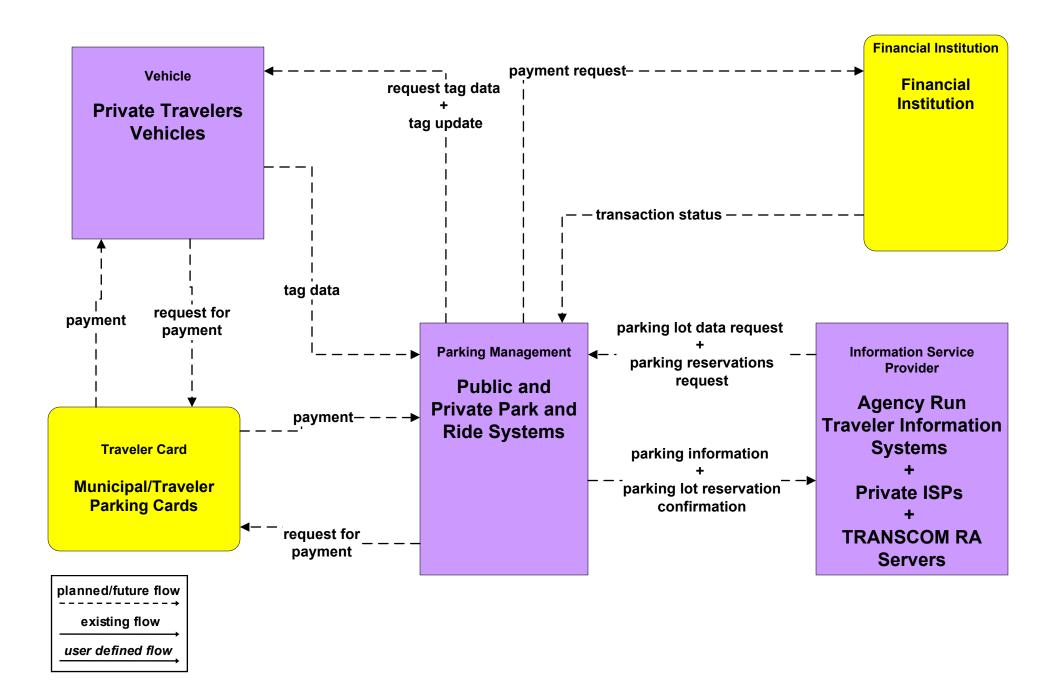
user defined flow

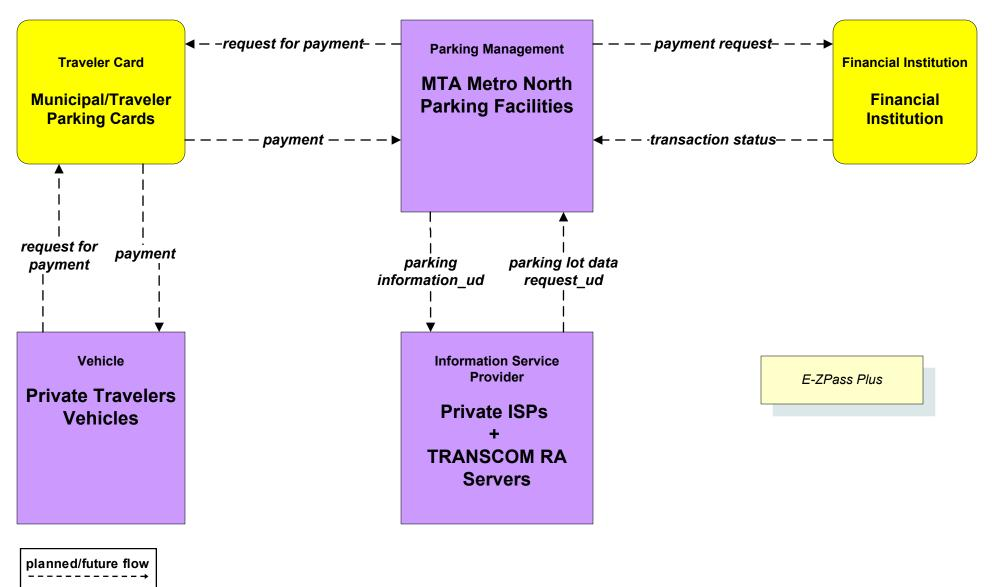
## ATMS16 - Parking Facility Management E-ZPass Plus Parking Systems



planned/future flow -----→ existing flow user defined flow

## ATMS16 - Parking Facility Management Public and Private Park and Ride

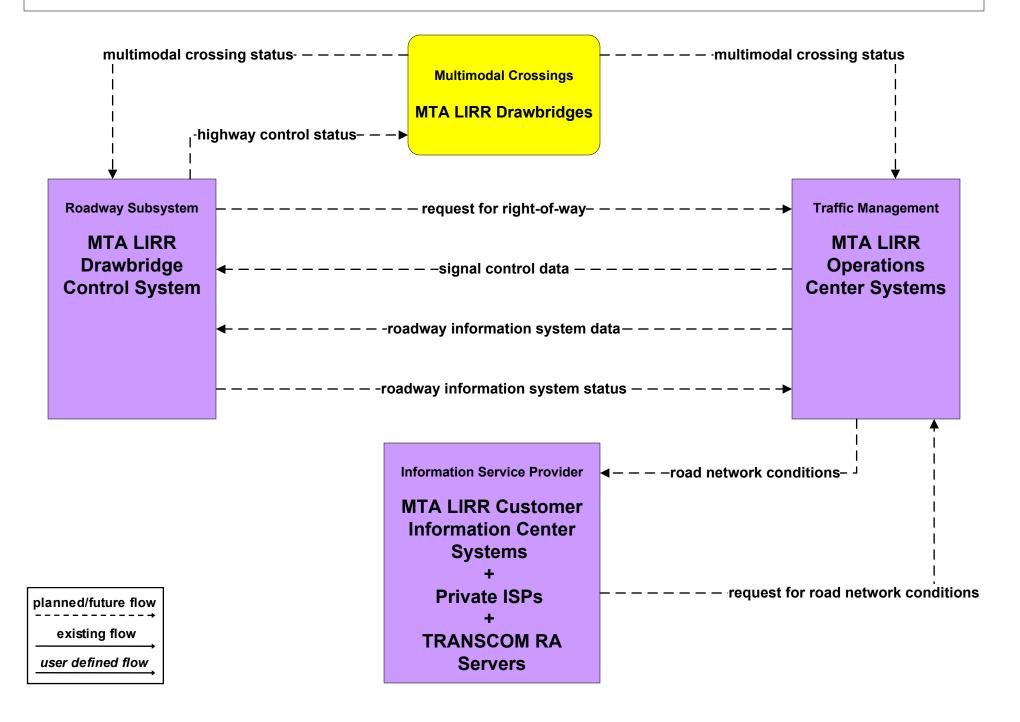




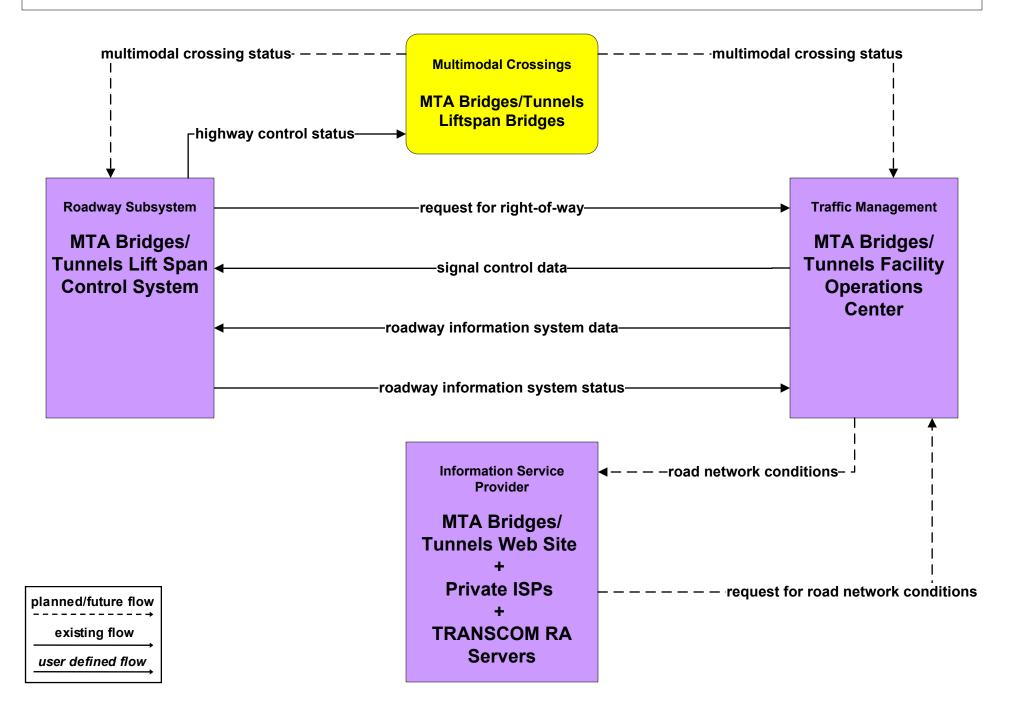
existing flow

user defined flow

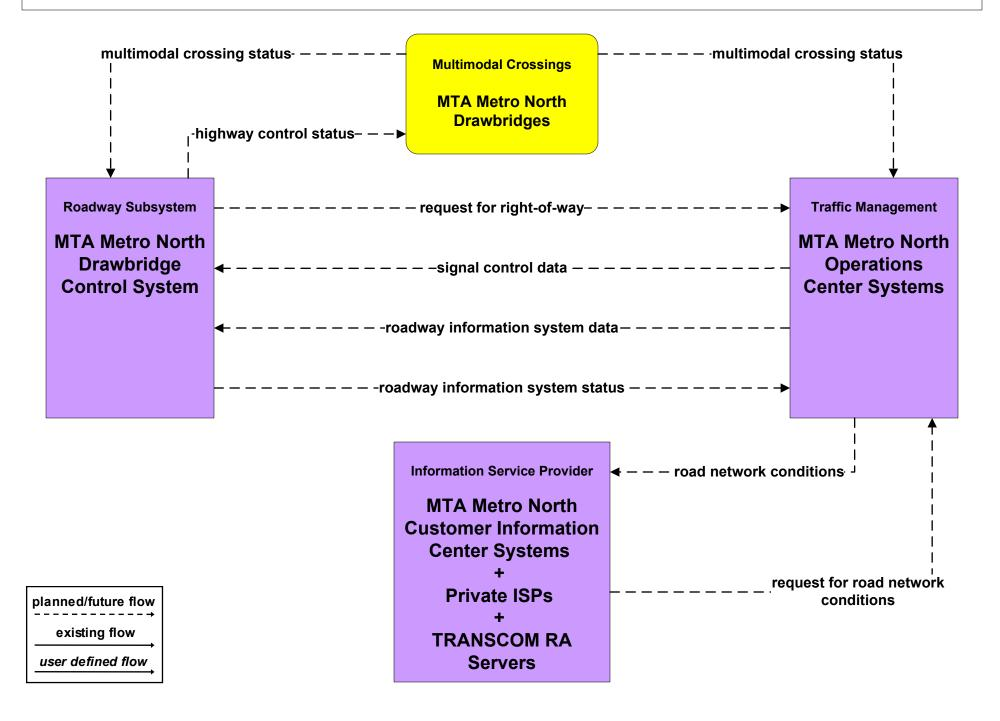
# ATMS20 - Drawbridge Management MTA Long island Railroad



# ATMS20 - Drawbridge Management MTA Bridges and Tunnels



# ATMS20 - Drawbridge Management MTA Metro North Railroad



## ATMS20 - Drawbridge Management NYC DOT

