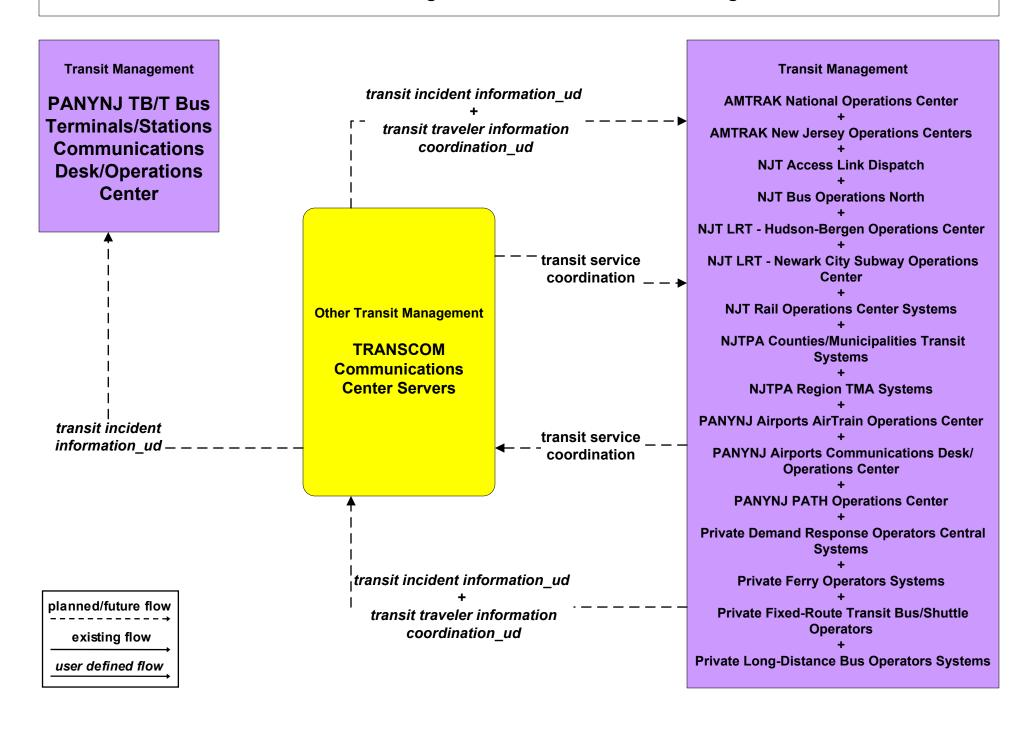
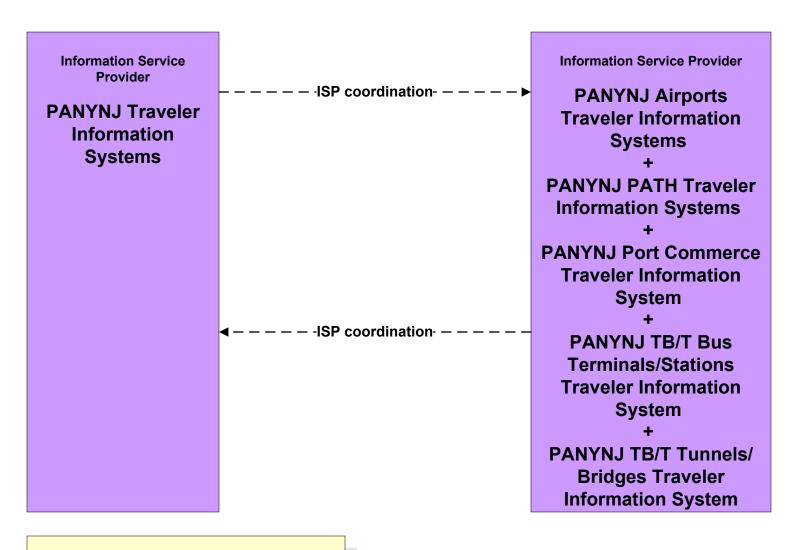
APTS7 - Multimodal Coordination TRANSCOM Regional Transit Information Exchange



ATIS2 - Interactive Traveler Information PANYNJ Traveler Information Systems



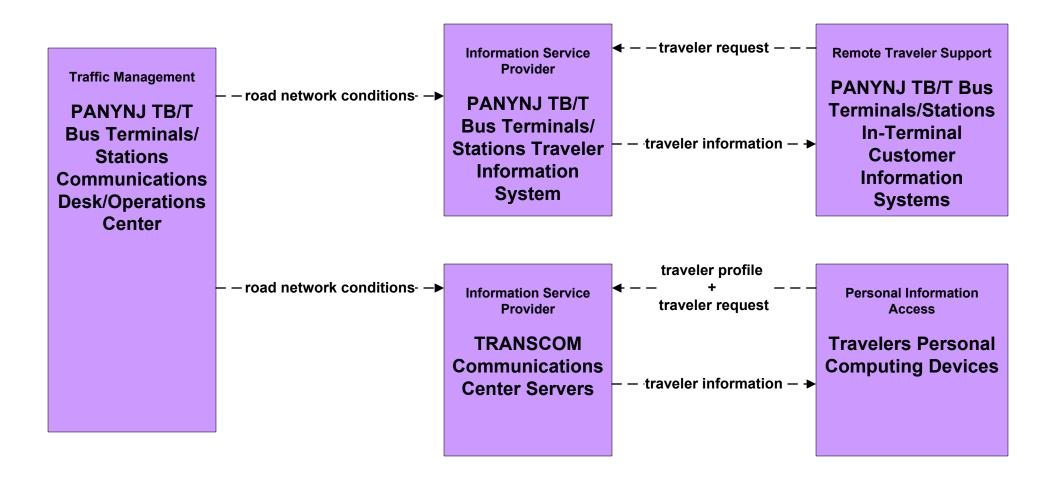
planned/future flow -----→ existing flow

user defined flow

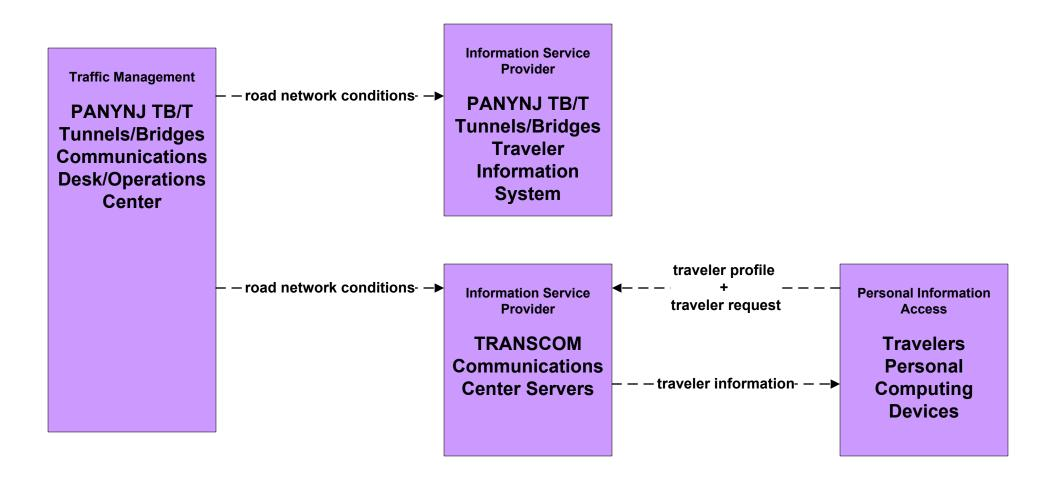
The PANYNJ Traveler Information Systems ITS element above represents the PANYNJ main web page which acts as a gateway to the other department's traveler information web sites.

Conceptually, this represents a single point of entry for customers to PA department systems.

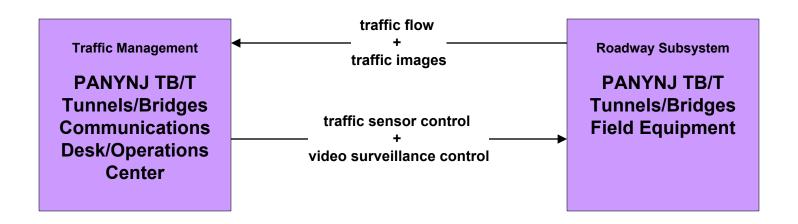
ATIS2 - Interactive Traveler Information PANYNJ Bus Terminals/Stations Traveler Information Systems



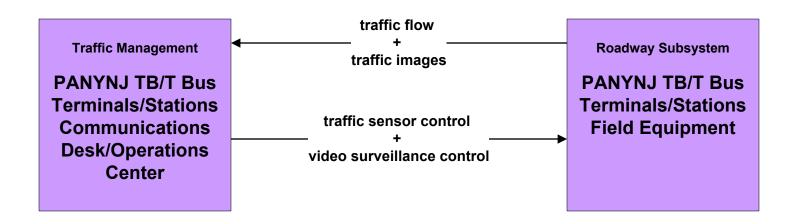
ATIS2 - Interactive Traveler Information PANYNJ Tunnels/Bridges Traveler Information Systems



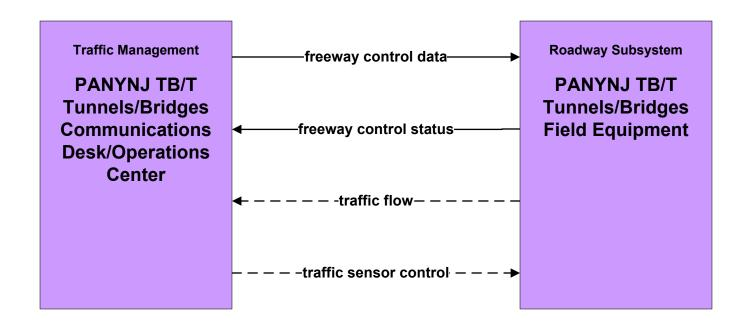
ATMS01 - Network Surveillance PANYNJ Tunnels/Bridges



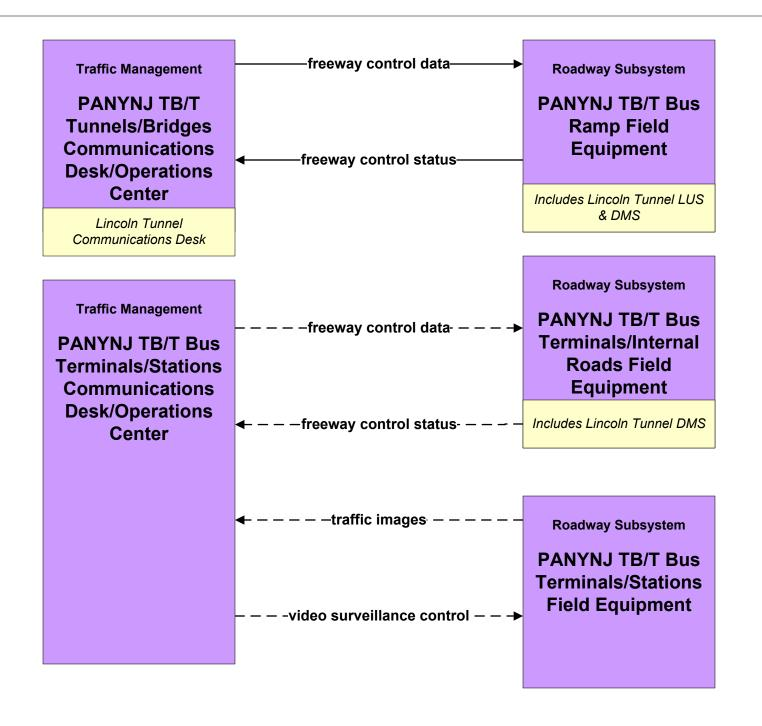
ATMS01 - Network Surveillance PANYNJ Bus Terminals/Stations



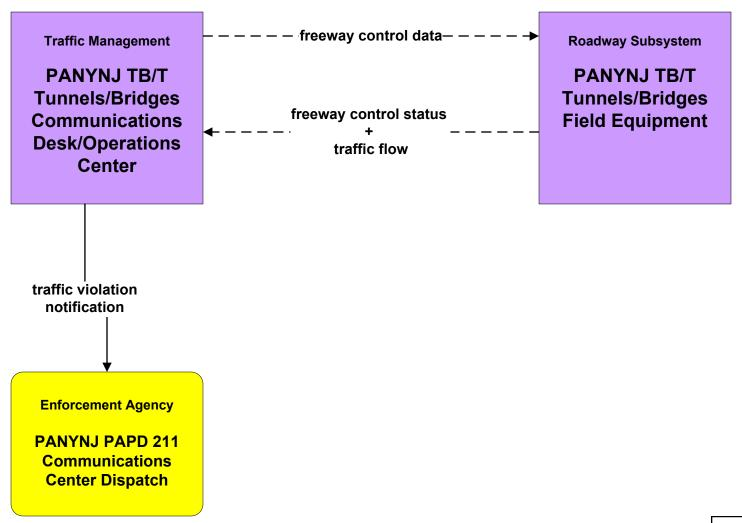
ATMS04 - Freeway Control PANYNJ Tunnels/Bridges



ATMS04 - Freeway Control PANYNJ Bus Terminal

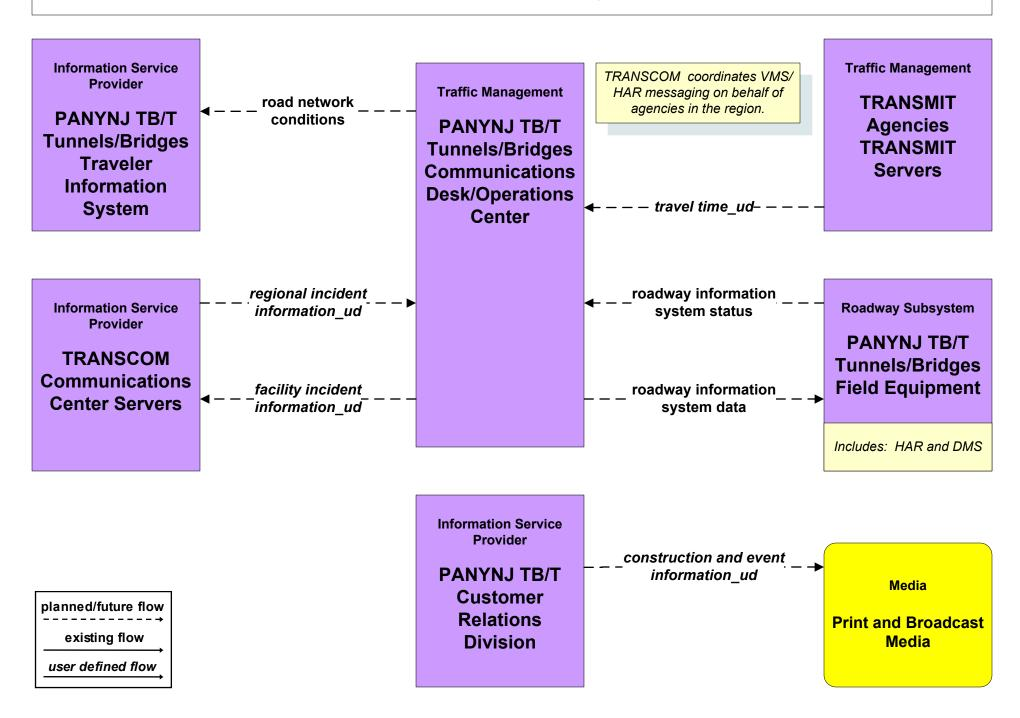


ATMS05 - HOV Lane Management PANYNJ Lincoln Tunnel XBL

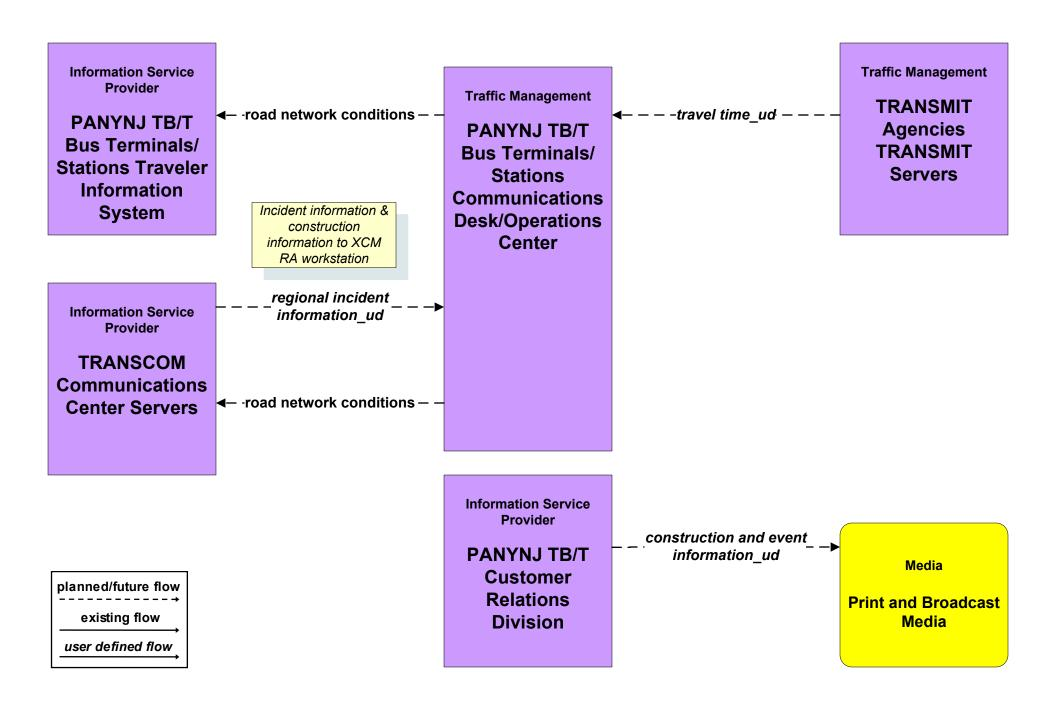


planned/future flow
----existing flow
user defined flow

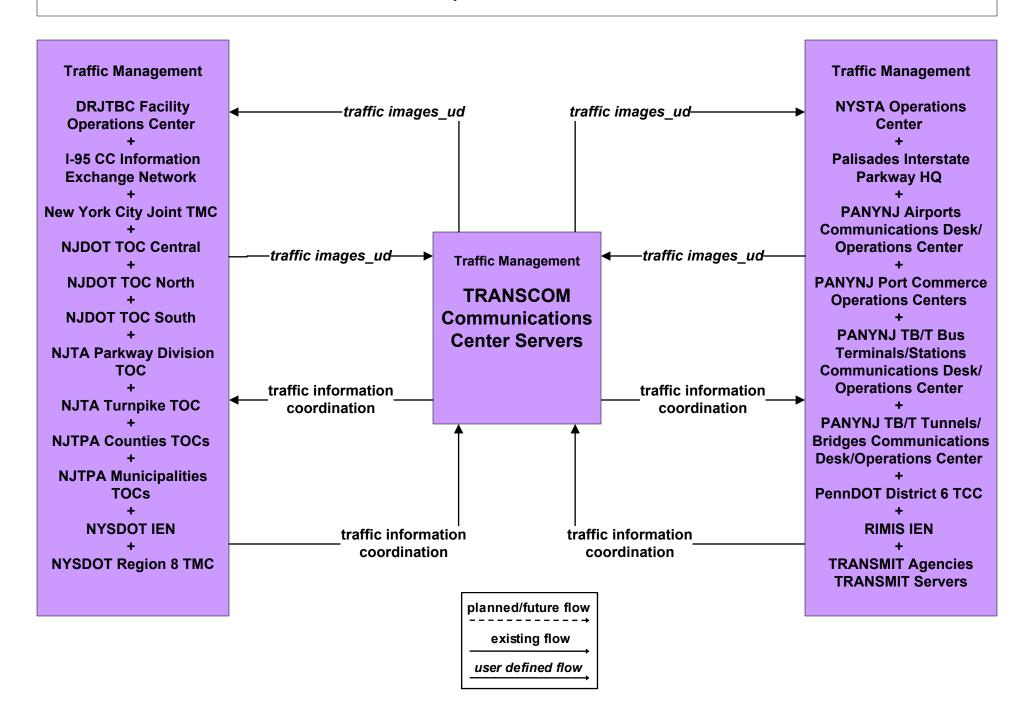
ATMS06 - Traffic Information Dissemination PANYNJ Tunnels/Bridges



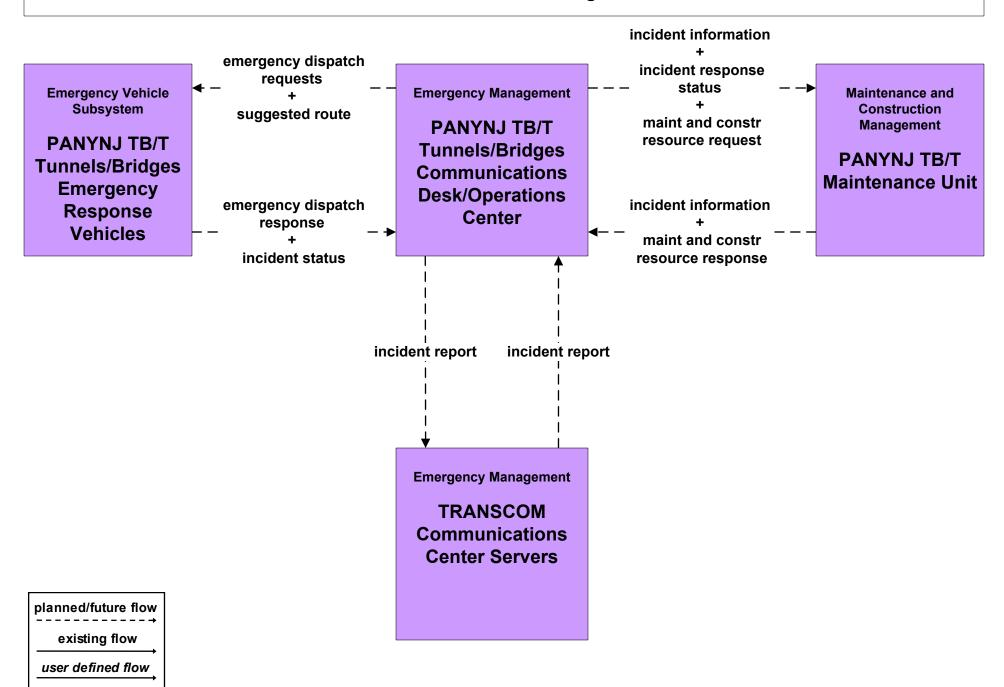
ATMS06 - Traffic Information Dissemination PANYNJ Bus Terminals/Stations



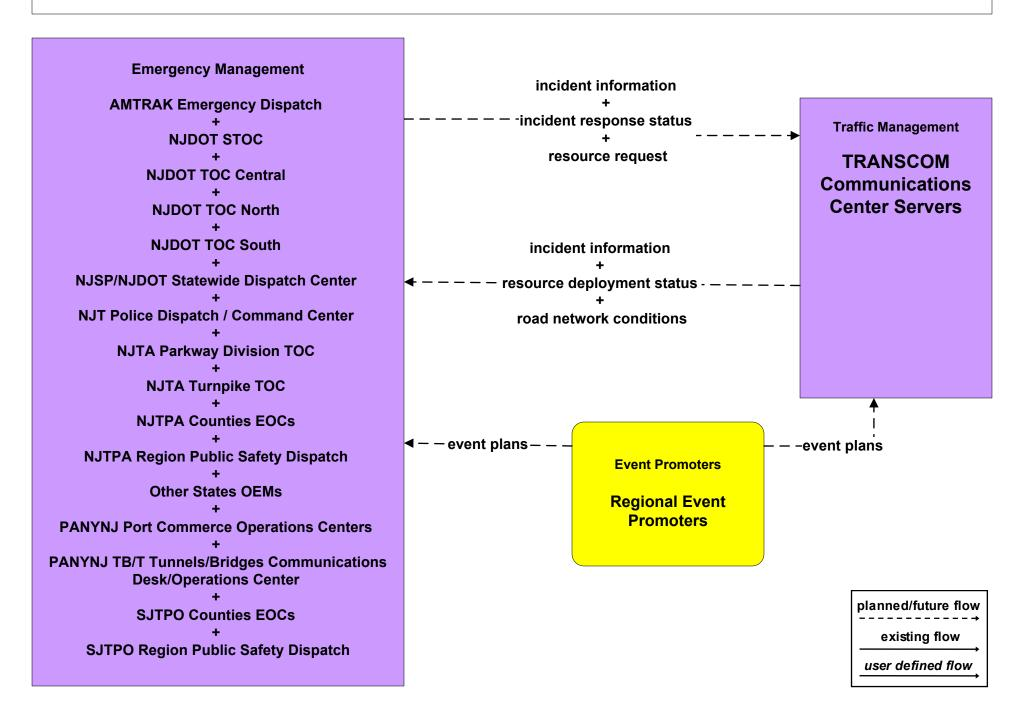
ATMS07 - Regional Traffic Control TRANSCOM Operations Information Center



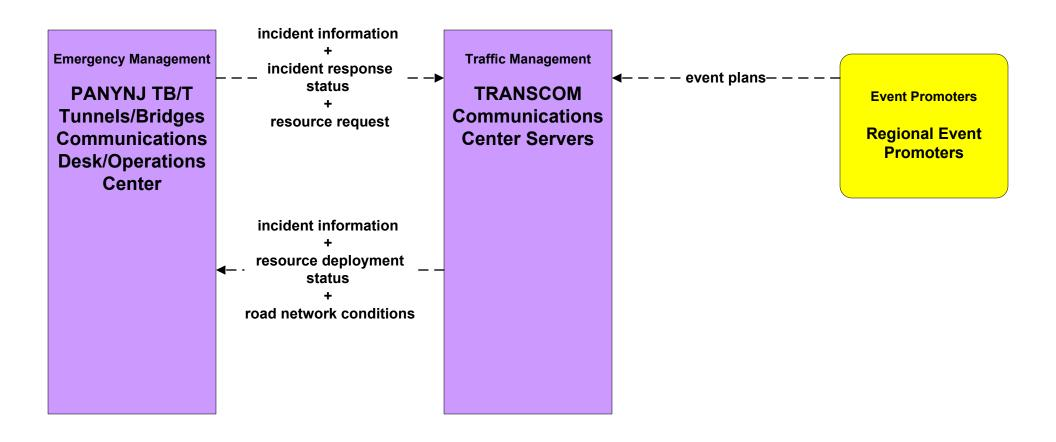
ATMS08 - Incident Management PANYNJ Tunnels/Bridges



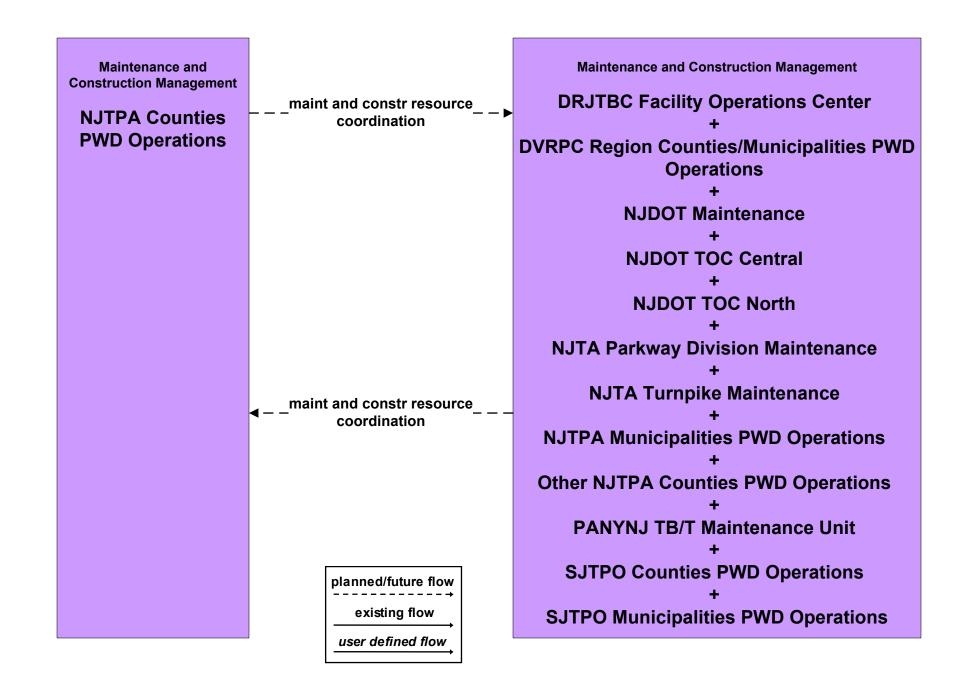
ATMS08 - Incident Management TRANSCOM OIC (1 of 2)



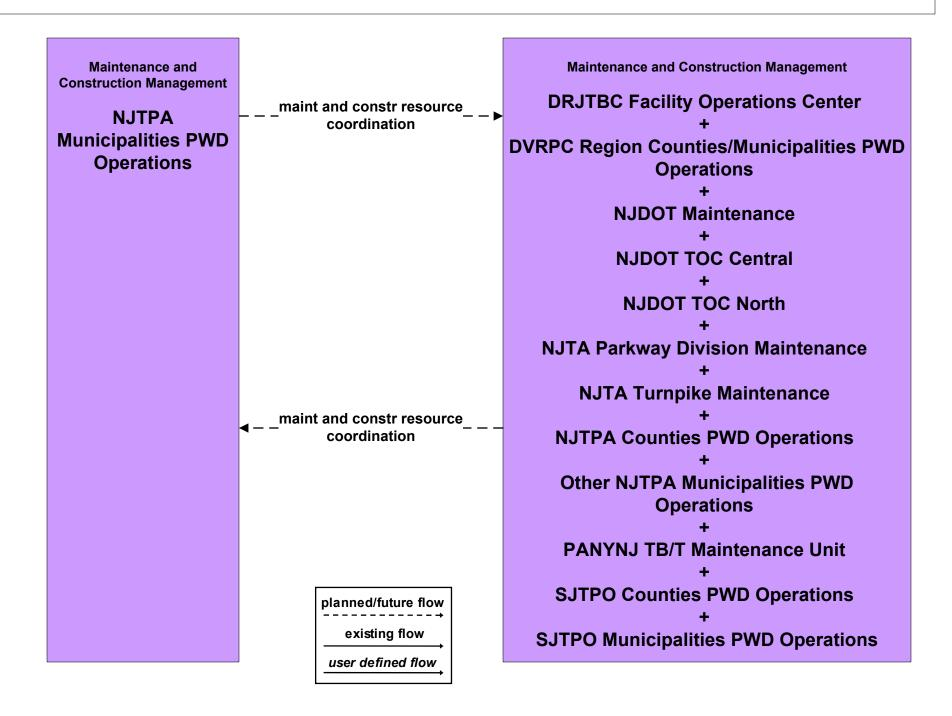
ATMS08 - Incident Management TRANSCOM OIC (2 of 2)



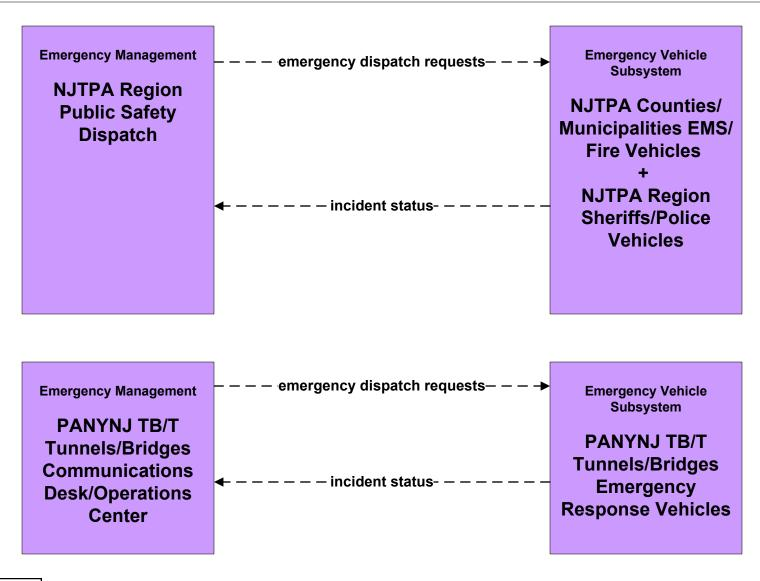
ATMS08 - Incident Management NJTPA Counties PWD Operations (MCM – MCM)



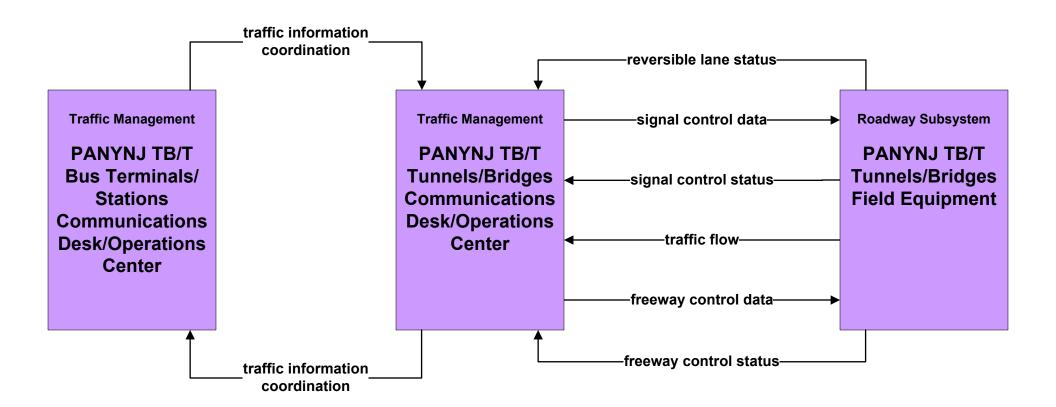
ATMS08 - Incident Management NJTPA Municipalities PWD Operations (MCM – MCM)



ATMS08 - Incident Management Emergency Vehicle Dispatch (EM – EV)



ATMS18 - Reversible Lane Management PANYNJ Tunnels/Bridges

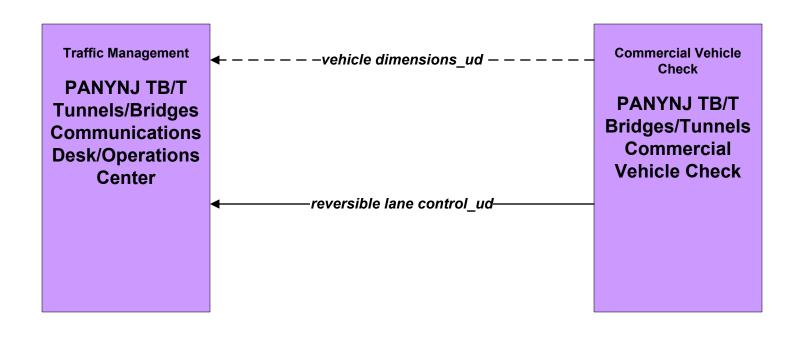


planned/future flow

----existing flow

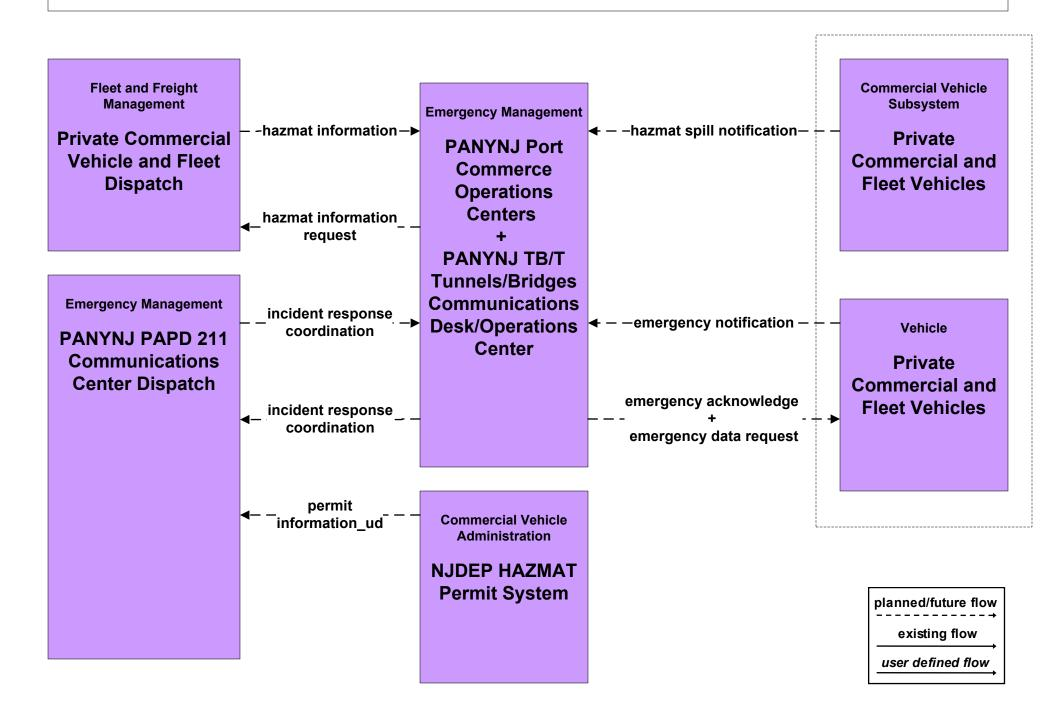
user defined flow

CVO06 - Weigh-In-Motion PANYNJ Tunnels/Bridges Overdimension Vehicles

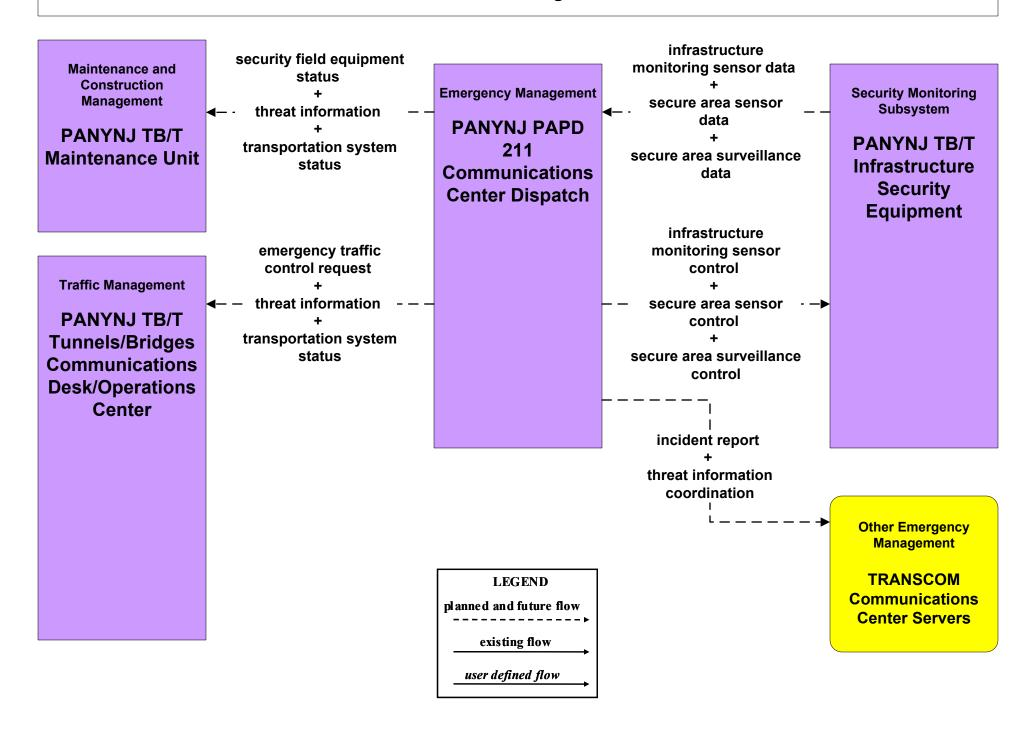


Currently, only overheight.

CVO10 - HAZMAT PANYNJ Port Commerce

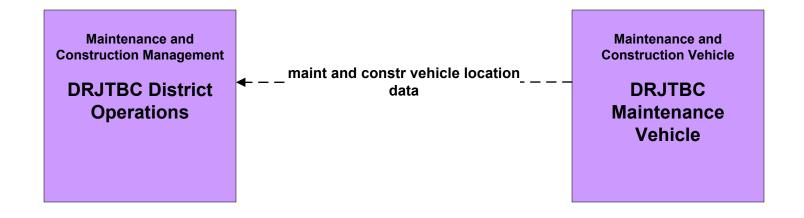


EM05 - Transportation Infrastructure Protection PANYNJ Tunnels/Bridges/Terminals



MC01 - Maintenance and Construction Vehicle Tracking PANYNJ Tunnels/Bridges / DRJTBC

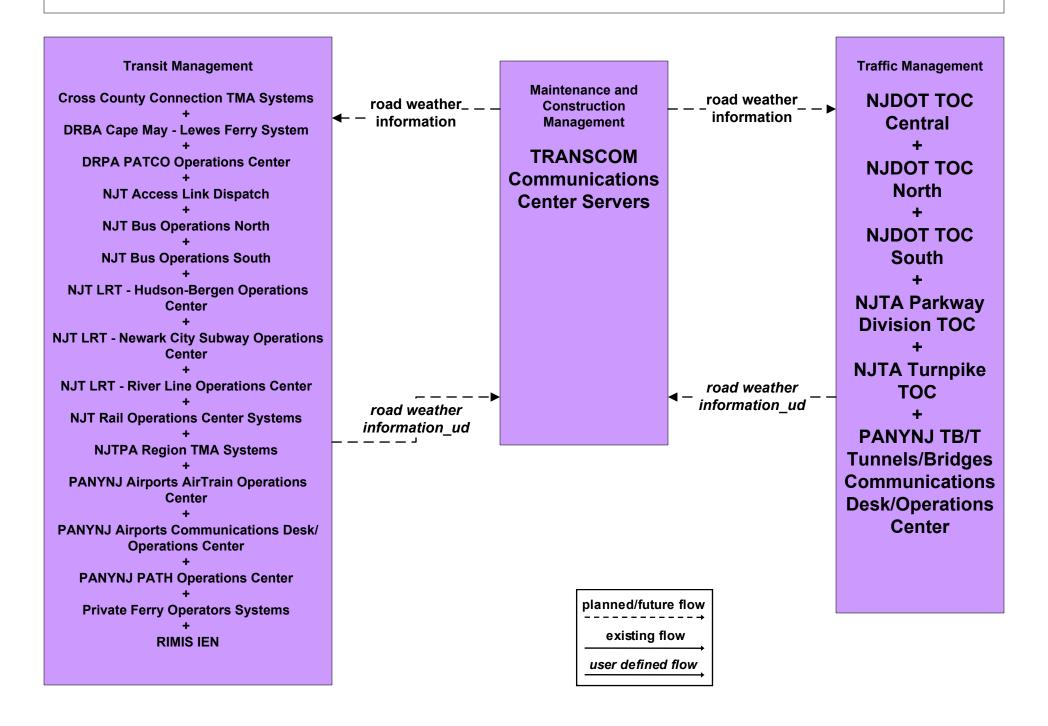




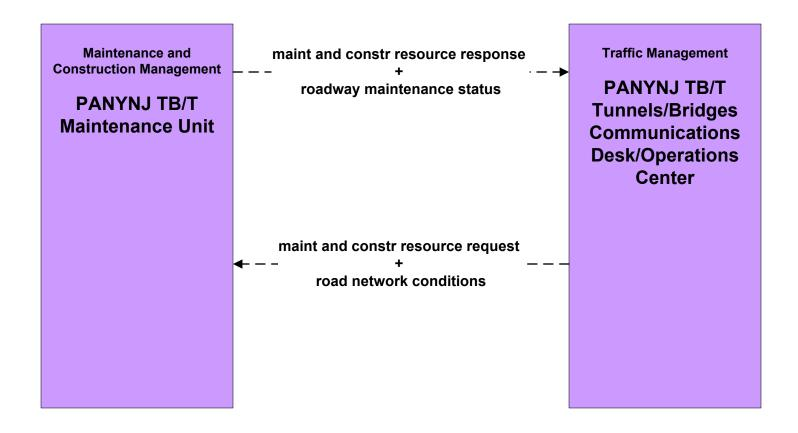
planned/future flow
----existing flow

user defined flow

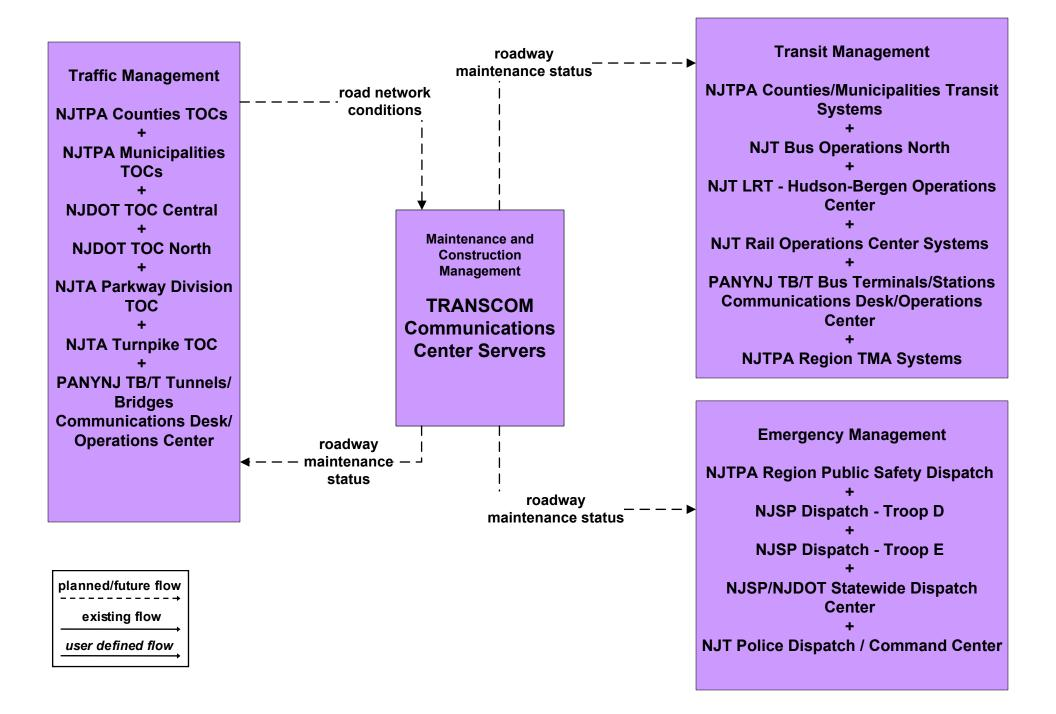
MC04 - Weather Information Processing and Distribution TRANSCOM



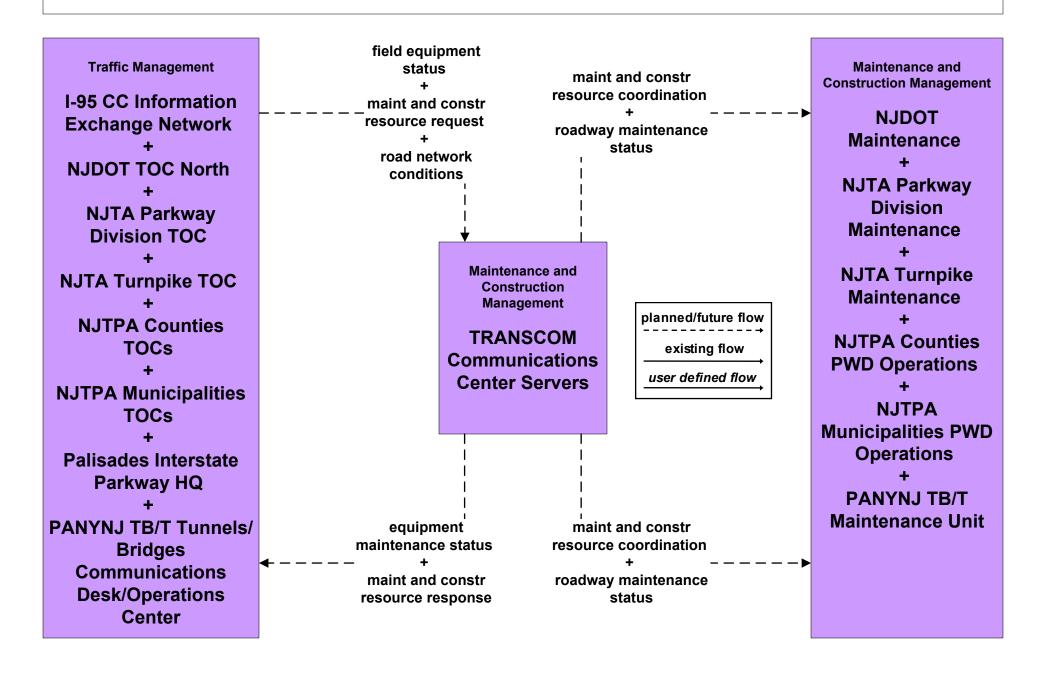
MC06 - Winter Maintenance PANYNJ Tunnels/Bridges



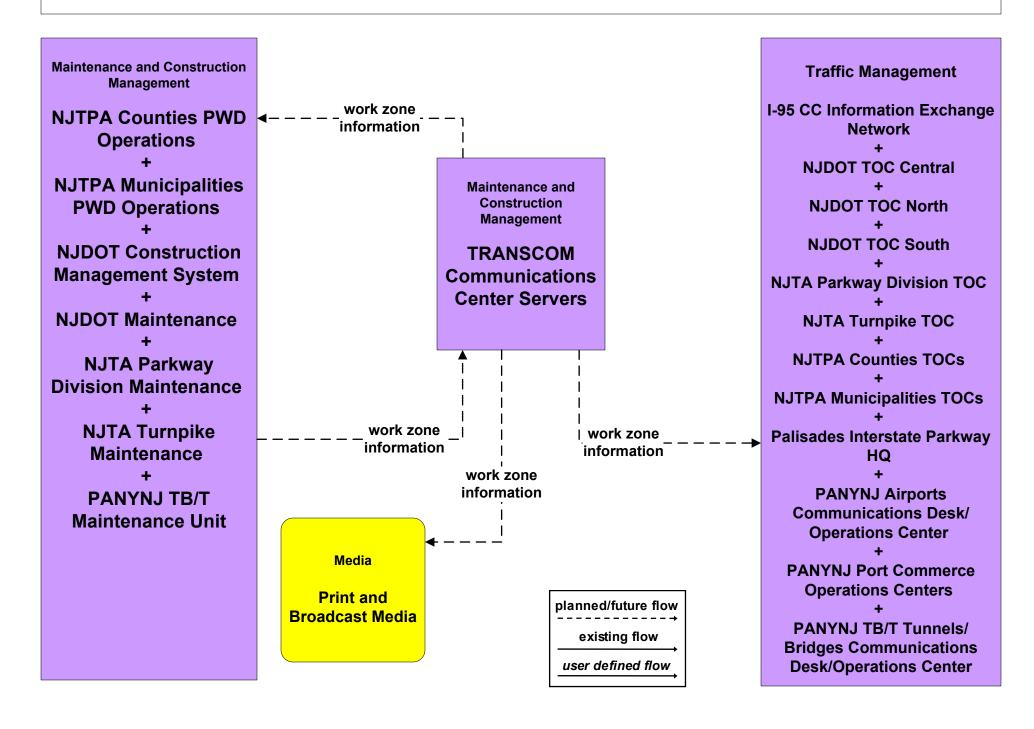
MC06 - Winter Maintenance TRANSCOM



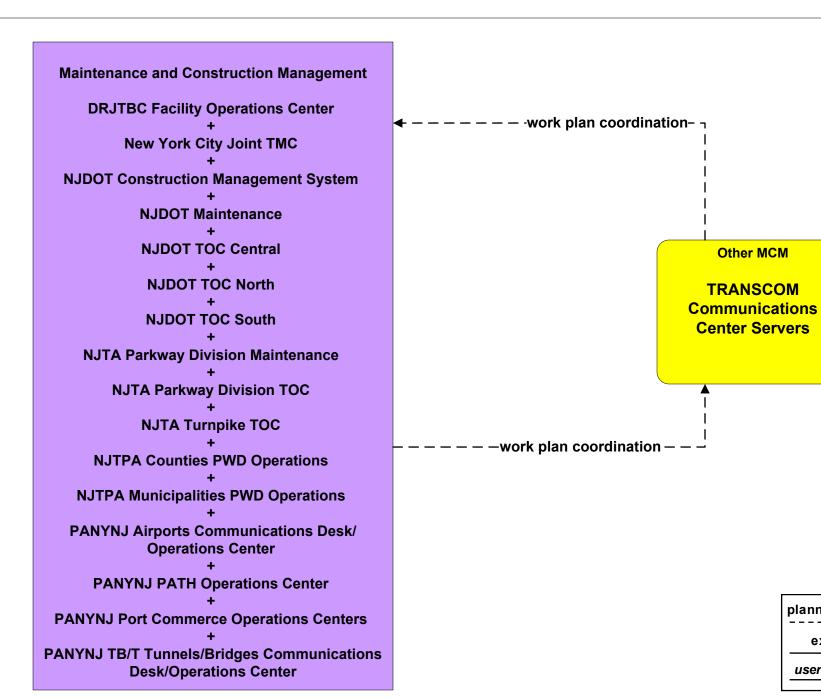
MC07 - Roadway Maintenance and Construction TRANSCOM



MC08 - Workzone Management TRANSCOM (1 of 2)



MC10 - Maintenance and Construction Activity Coordination TRANSCOM



planned/future flow

existing flow

user defined flow