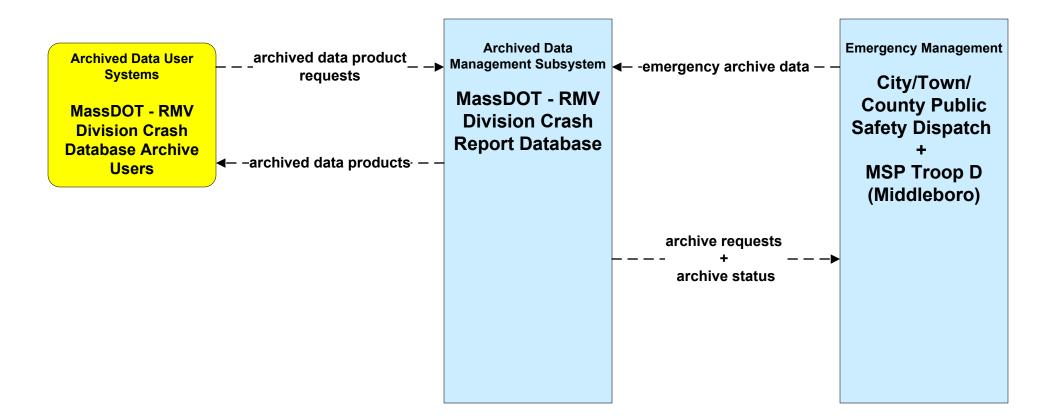
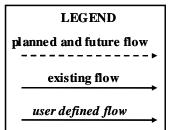
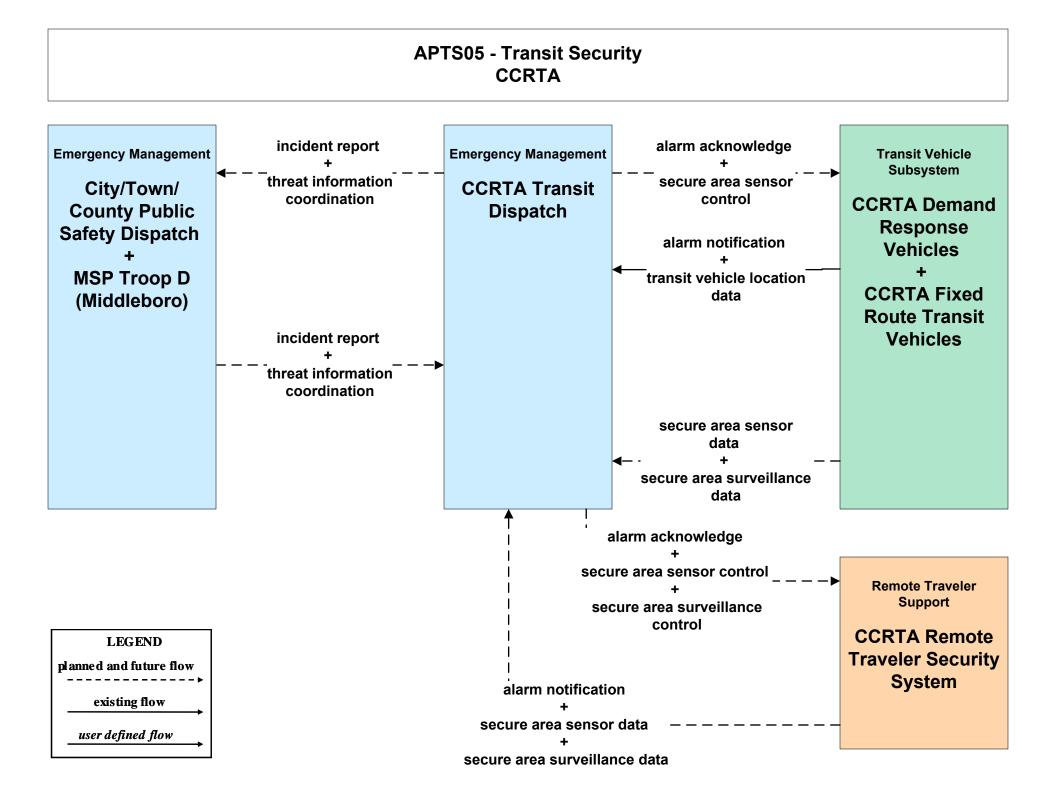
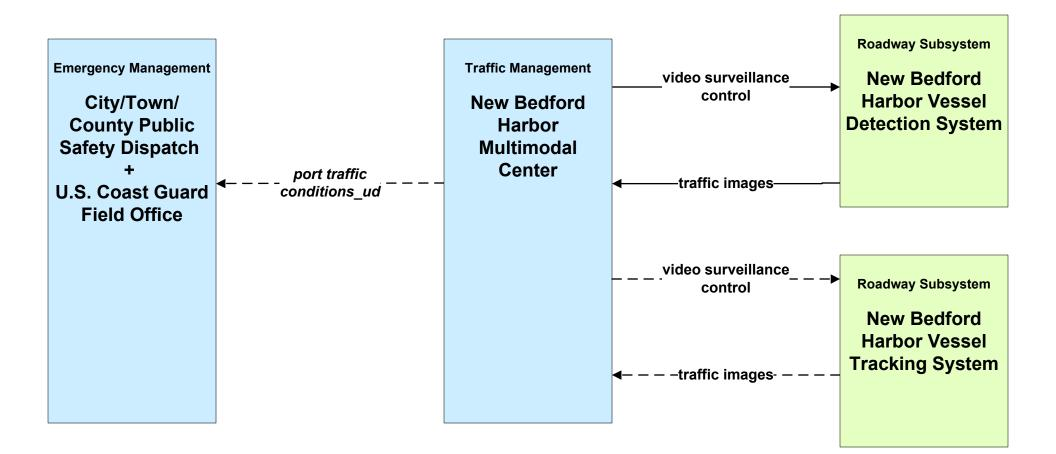
### AD1 - ITS Data Mart MassDOT - RMV

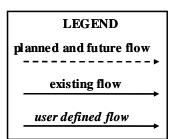




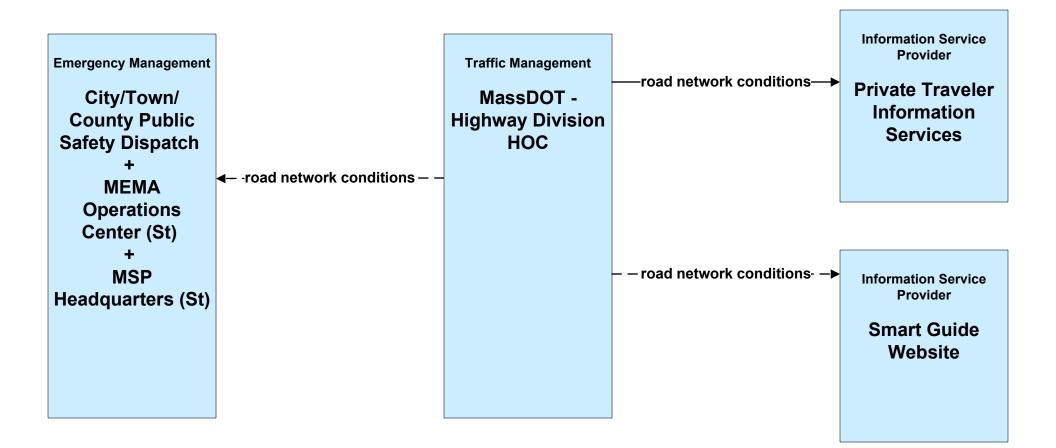


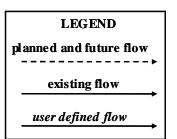
#### ATMS01 - Network Surveillance New Bedford Harbor



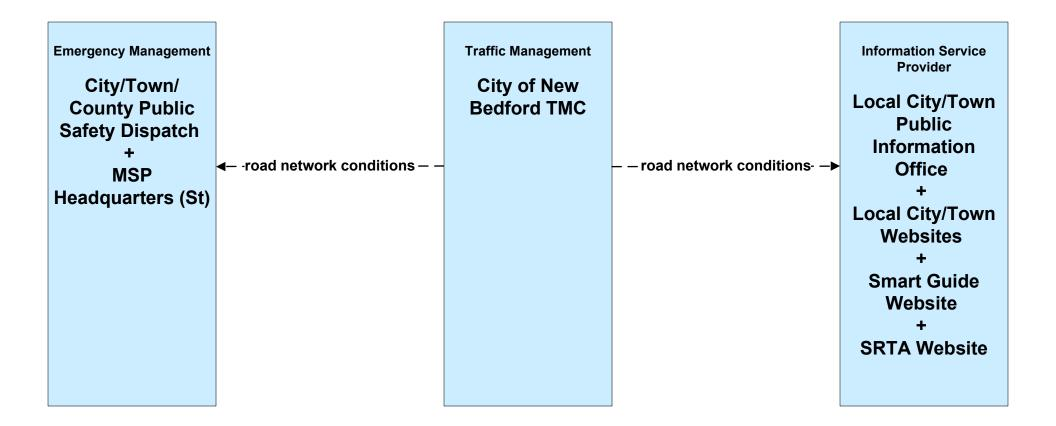


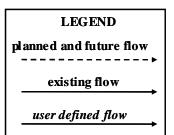
# ATMS06 - Traffic Information Dissemination MassDOT – Highway Division (3 of 3)



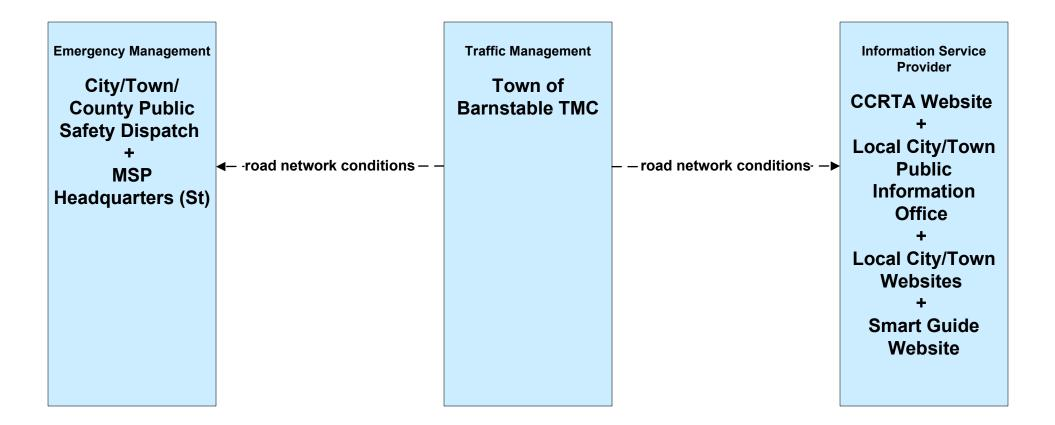


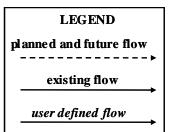
# ATMS06 - Traffic Information Dissemination City of New Bedford (2 of 2)



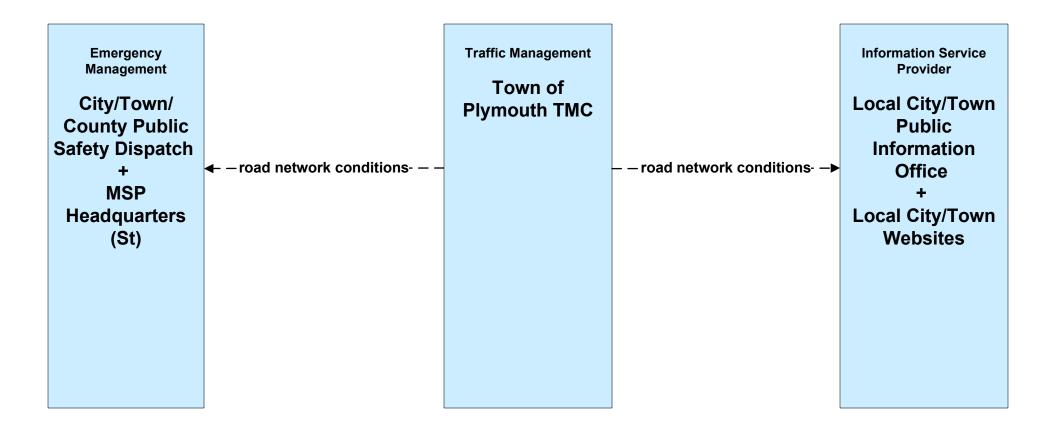


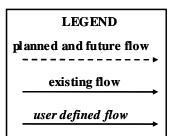
## ATMS06 - Traffic Information Dissemination Town of Barnstable (2 of 2)



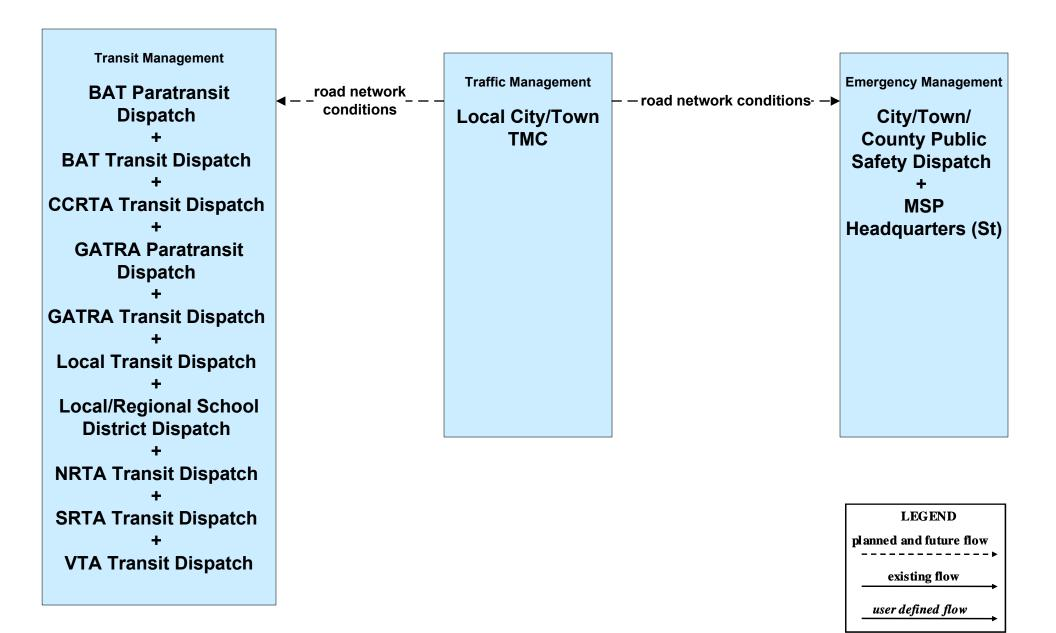


# ATMS06 - Traffic Information Dissemination Town of Plymouth (2 of 2)

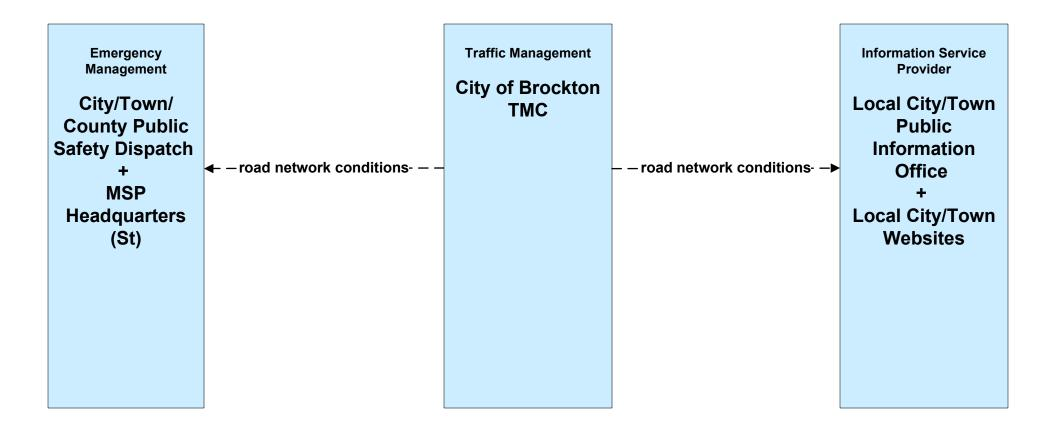





# ATMS06 - Traffic Information Dissemination Local City/Town (2 of 2)

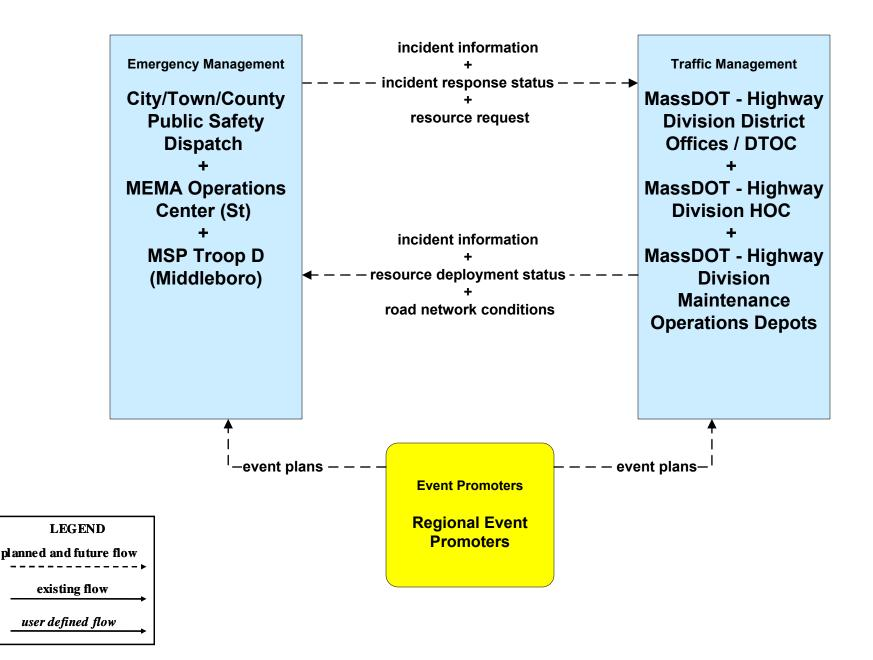


# ATMS06 - Traffic Information Dissemination City of Brockton (2 of 2)

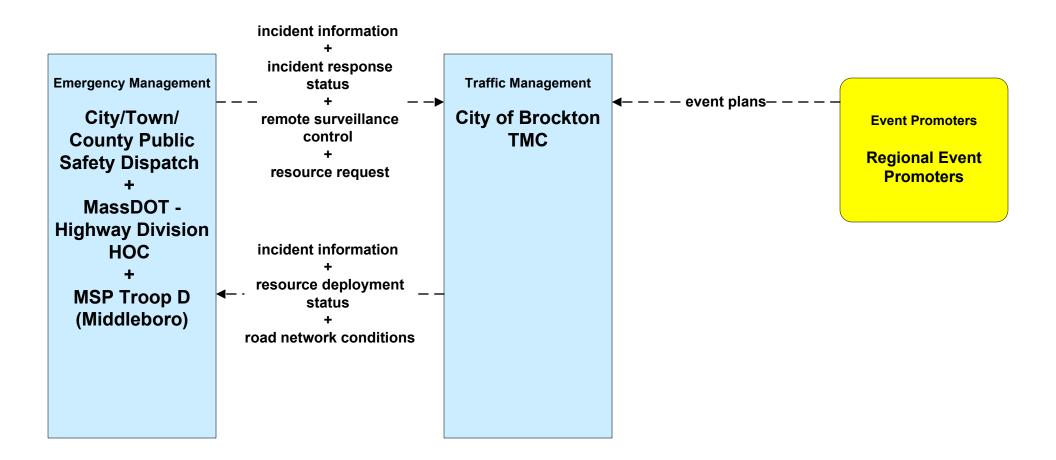


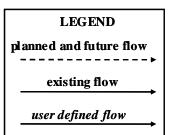


#### ATMS08 - Incident Management MassDOT - Highway Division (TM to EM)

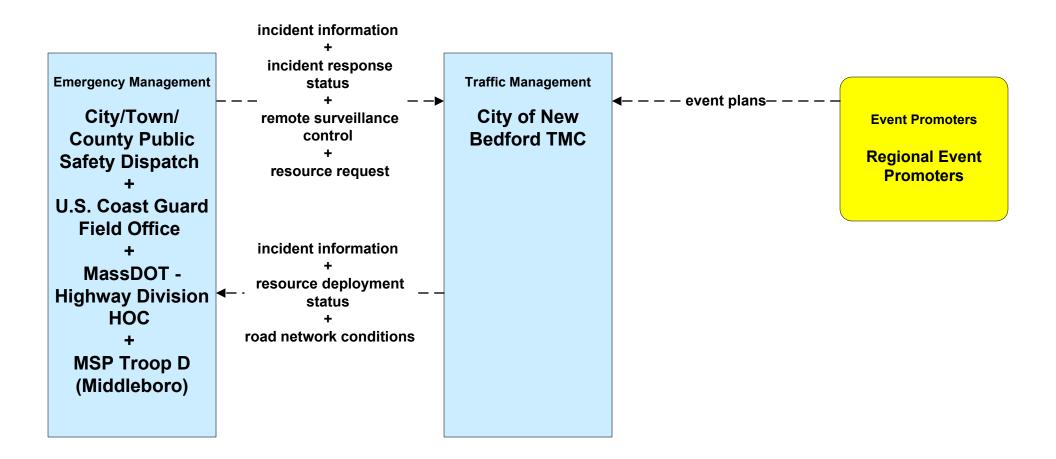


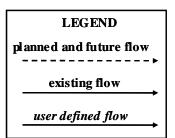
# ATMS08 - Incident Management City of Brockton (TM to EM)



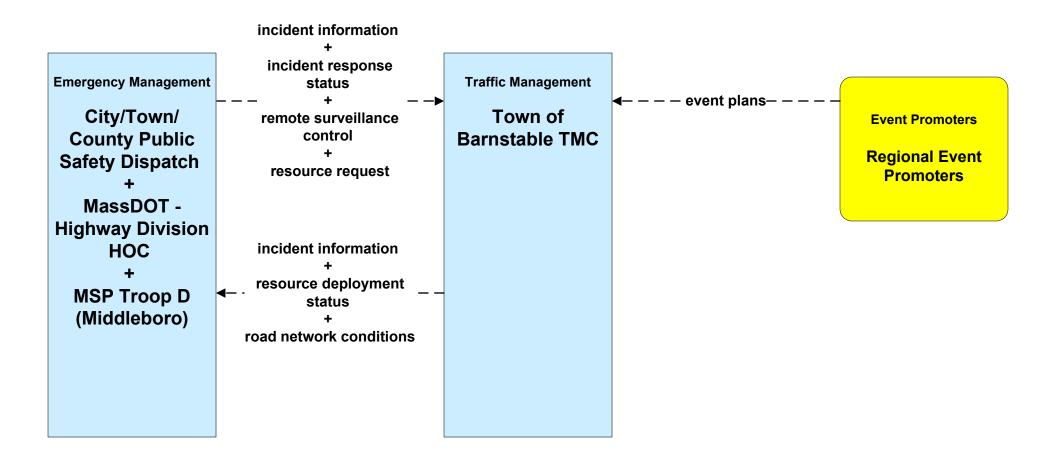



# ATMS08 - Incident Management City of New Bedford (TM to EM)



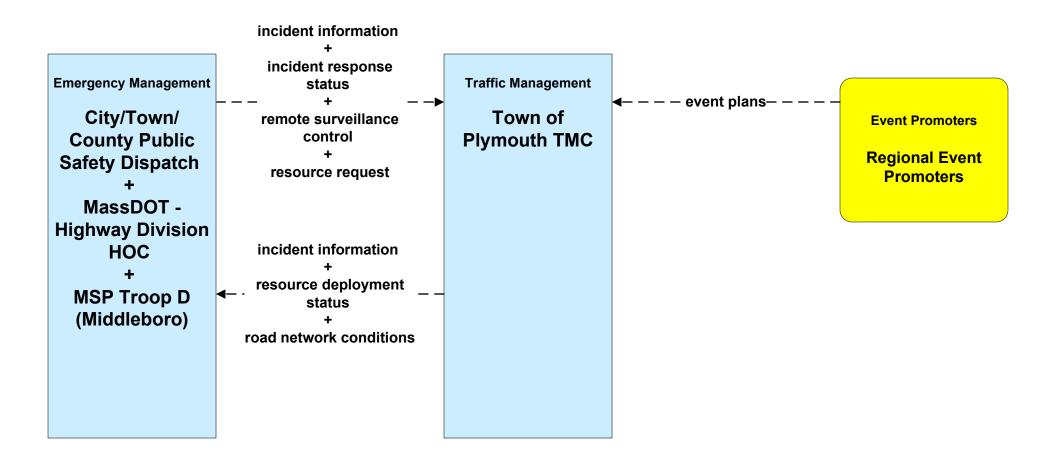


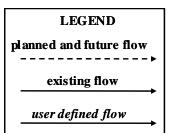
# ATMS08 - Incident Management Town of Barnstable (TM to EM)



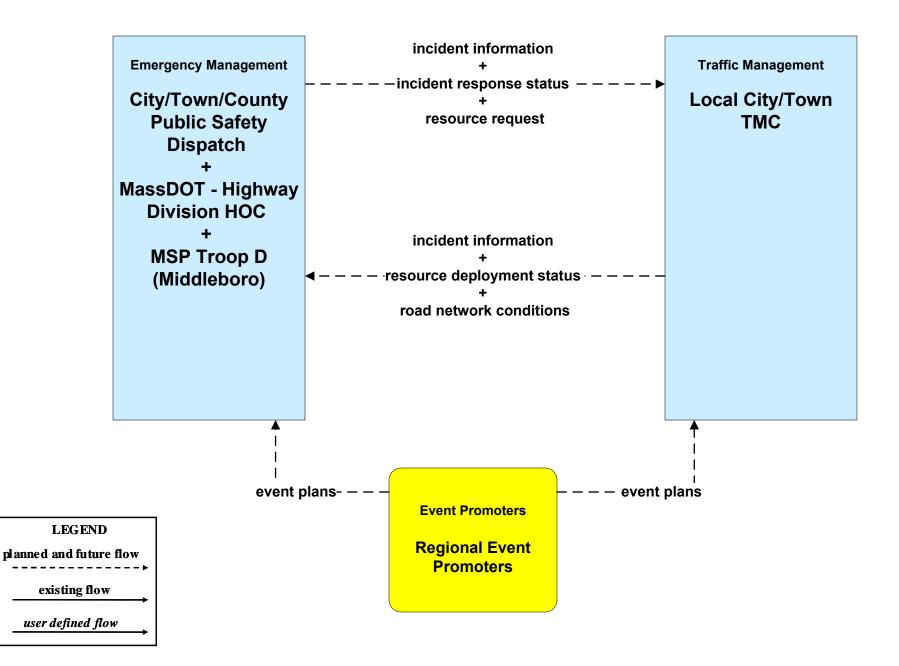


# ATMS08 - Incident Management Town of Plymouth (TM to EM)

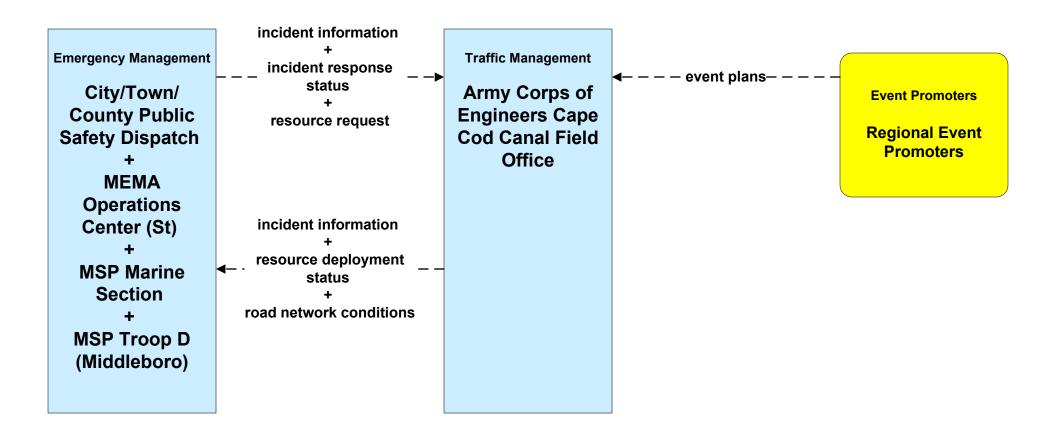


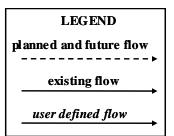


#### ATMS08 - Incident Management Local City/Town (TM to EM)

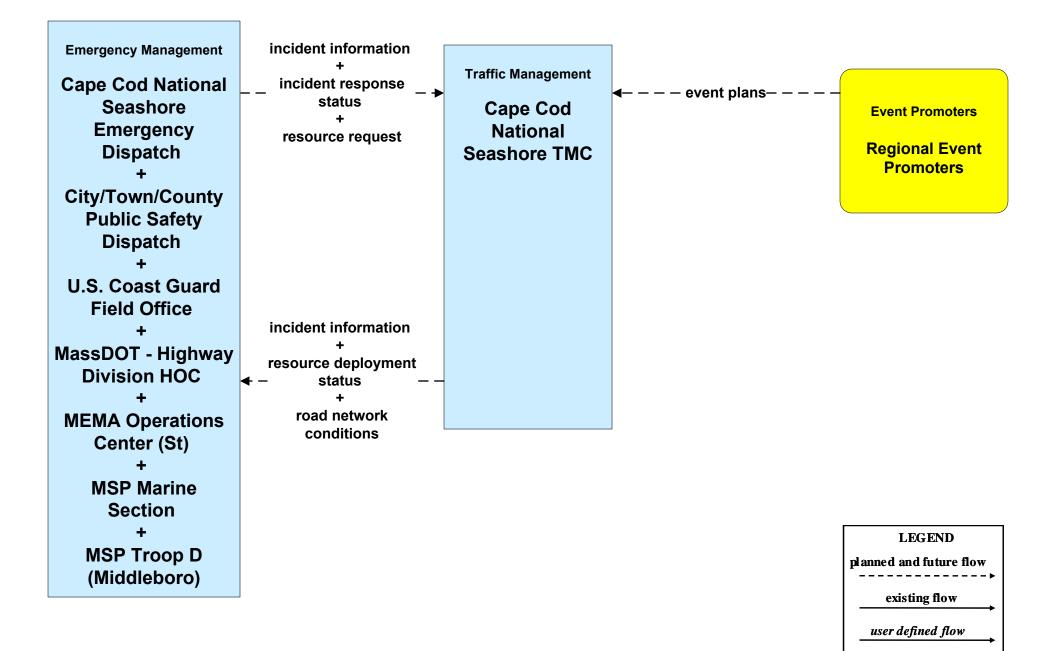


# ATMS08 - Incident Management Army Corps of Engineers (TM to EM)

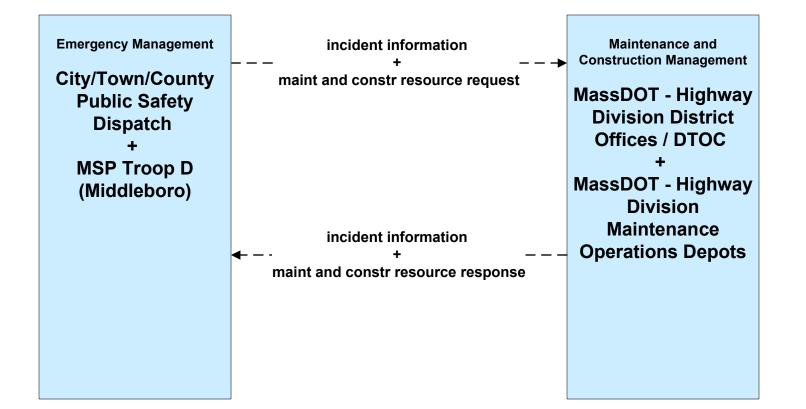


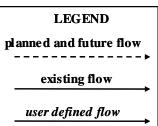


#### ATMS08 - Incident Management Cape Cod National Seashore (TM to EM)

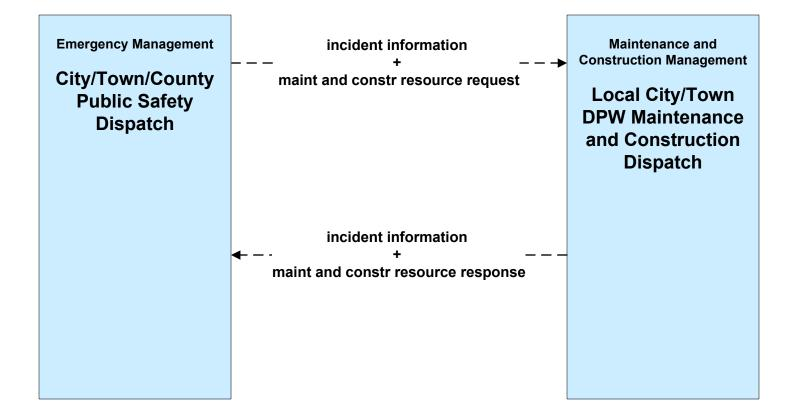


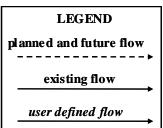
### ATMS08 - Incident Management MassDOT - Highway Division (EM to MCM)



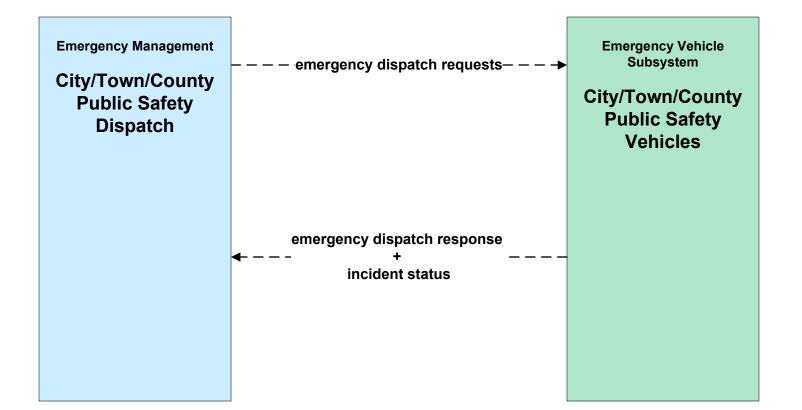


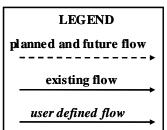
#### ATMS08 - Incident Management Local City/Town (EM to MCM)



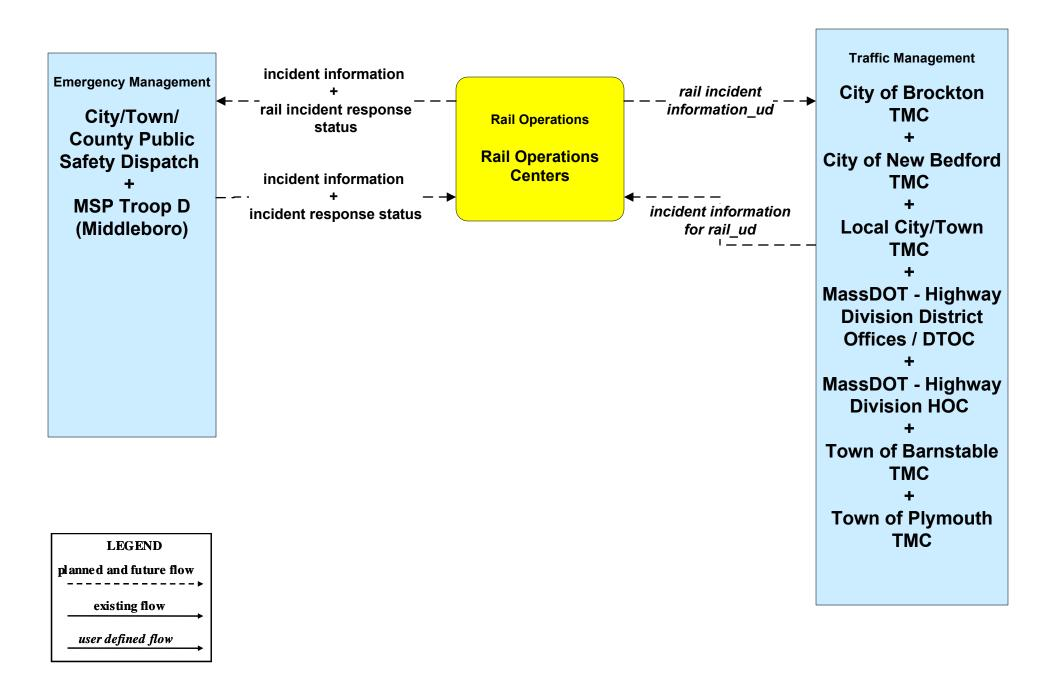


## ATMS08 - Incident Management Local City/Town/County (EM to EV)

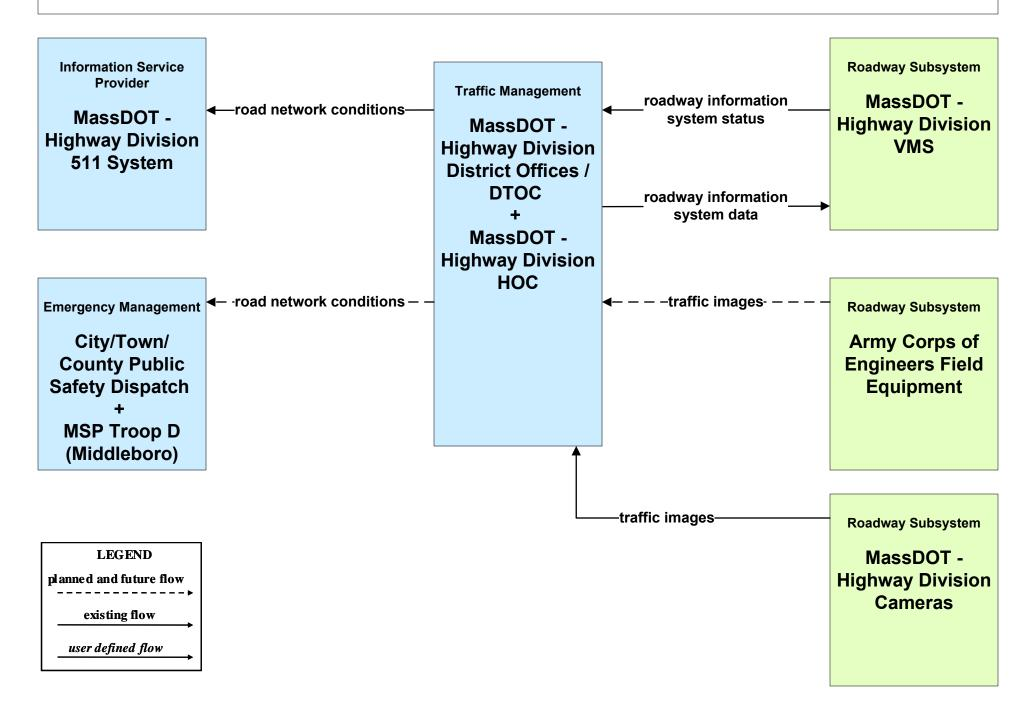




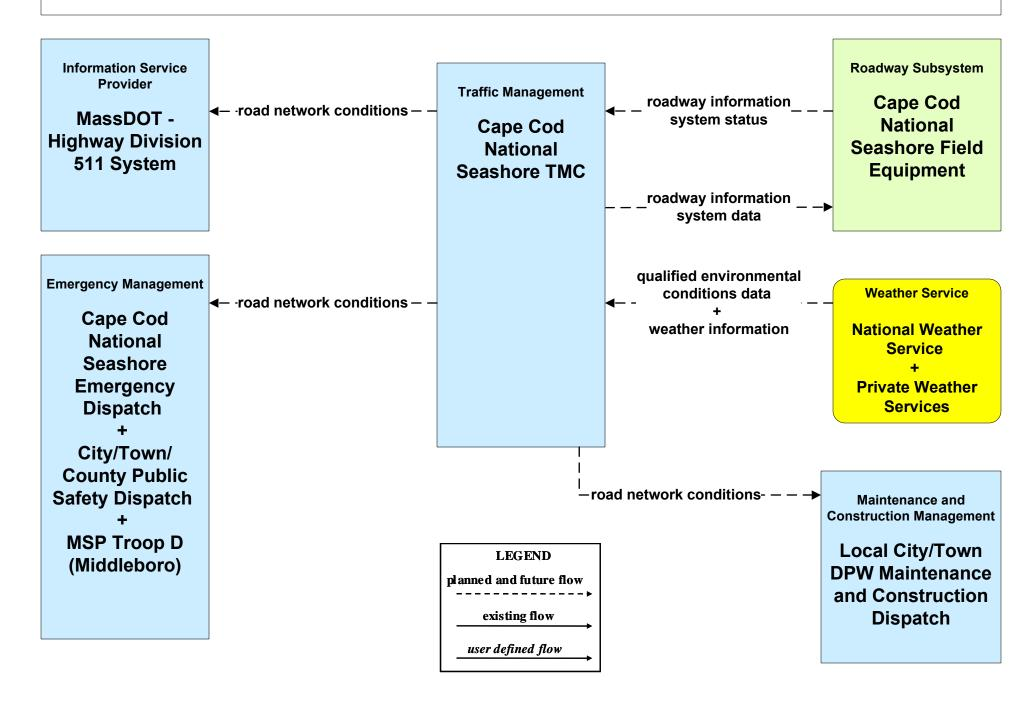
### ATMS08 - Incident Management Rail Operations Centers



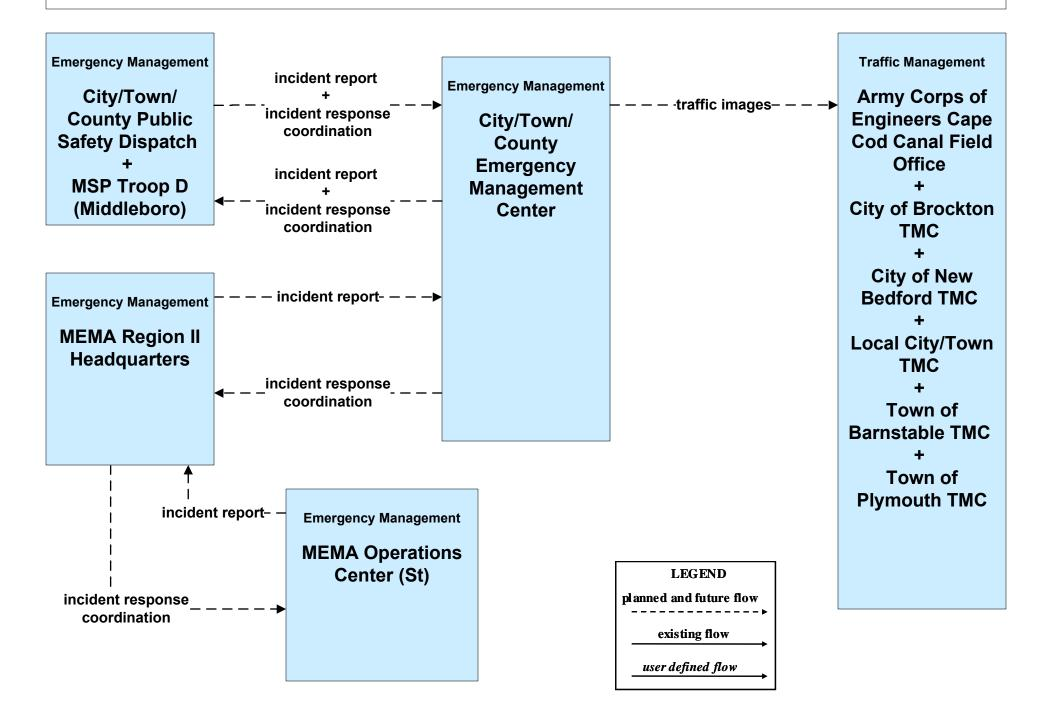
# ATMS21 - Roadway Closure Management MassDOT – Highways Division



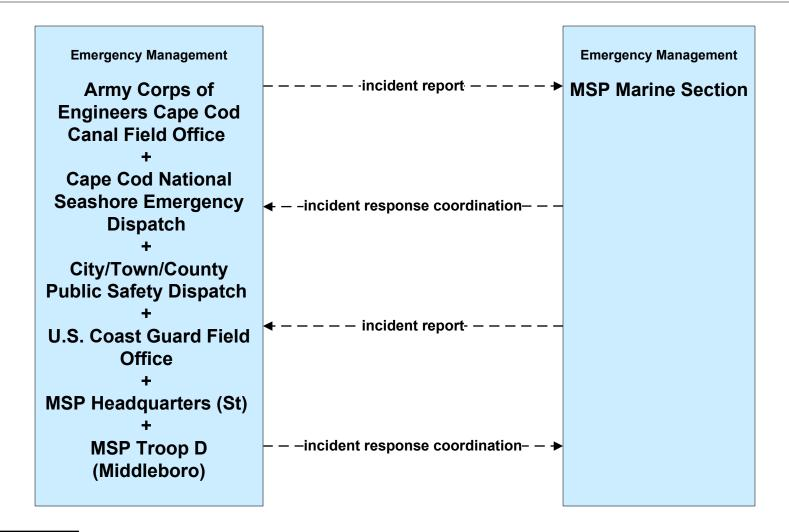
### ATMS21 - Roadway Closure Management Cape Cod National Seashore



### EM01 - Emergency Response Coordination City/Town/County Emergency Management Center



#### EM01 - Emergency Response Coordination Massachusetts State Police (Marine)



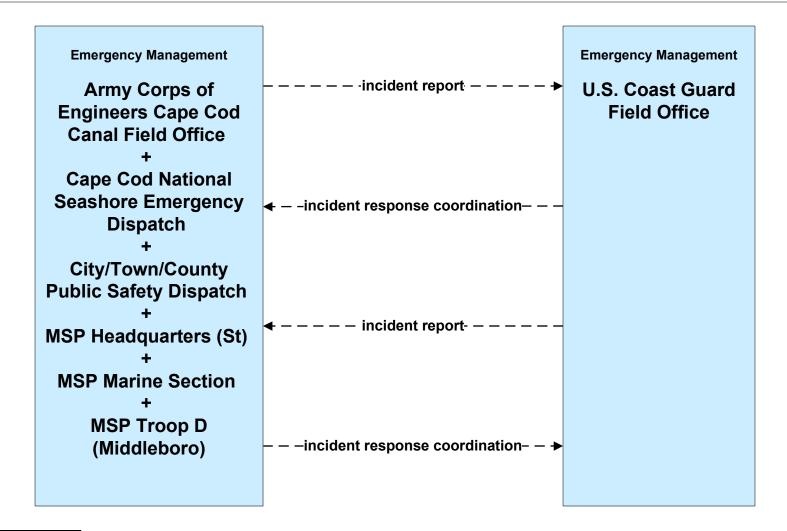


planned and future flow

existing flow

user defined flow

#### EM01 - Emergency Response Coordination U.S. Coast Guard





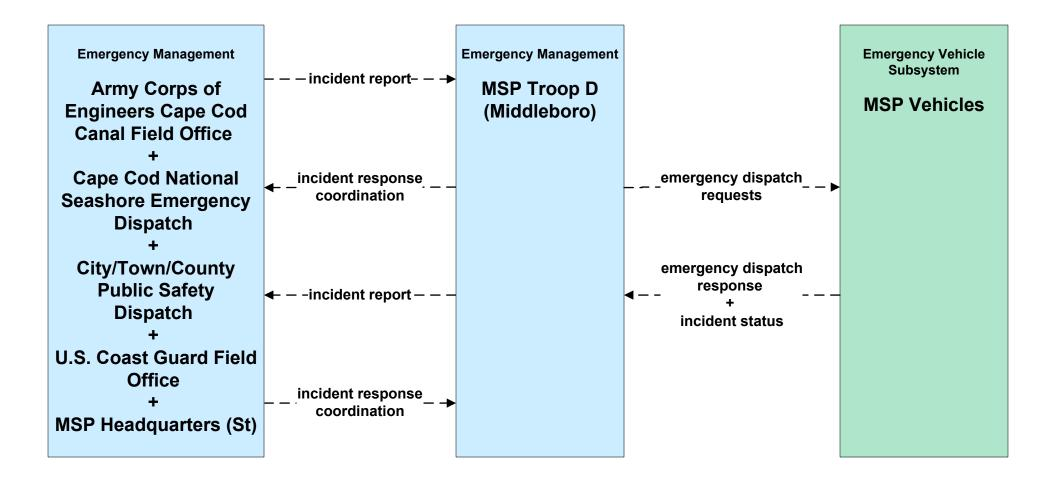
planned and future flow

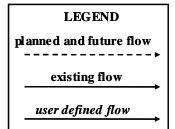
-----

existing flow

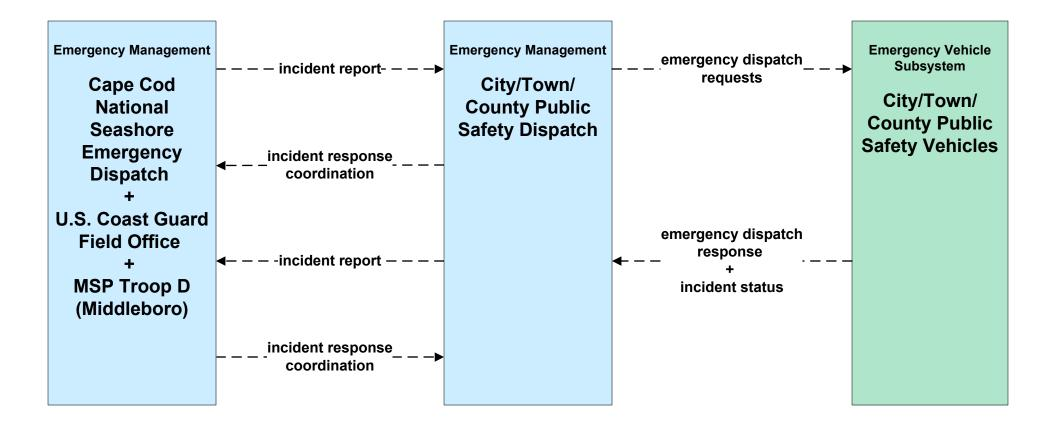
user defined flow

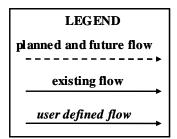
## EM01 - Emergency Response Coordination Massachusetts State Police (Troop D)



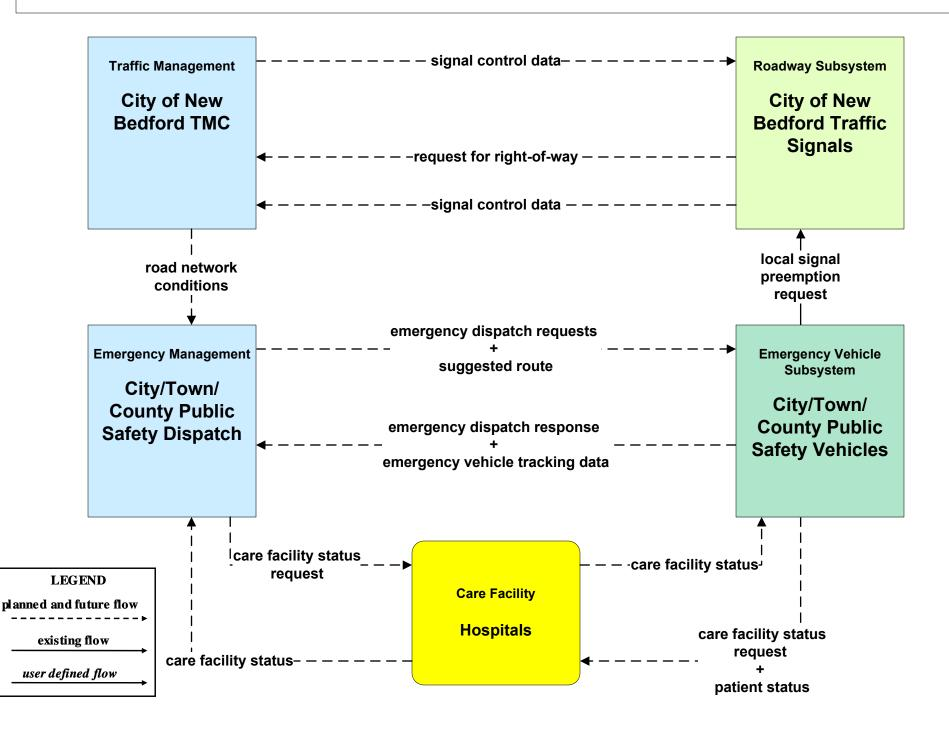


# EM01 - Emergency Response Coordination City/Town/County

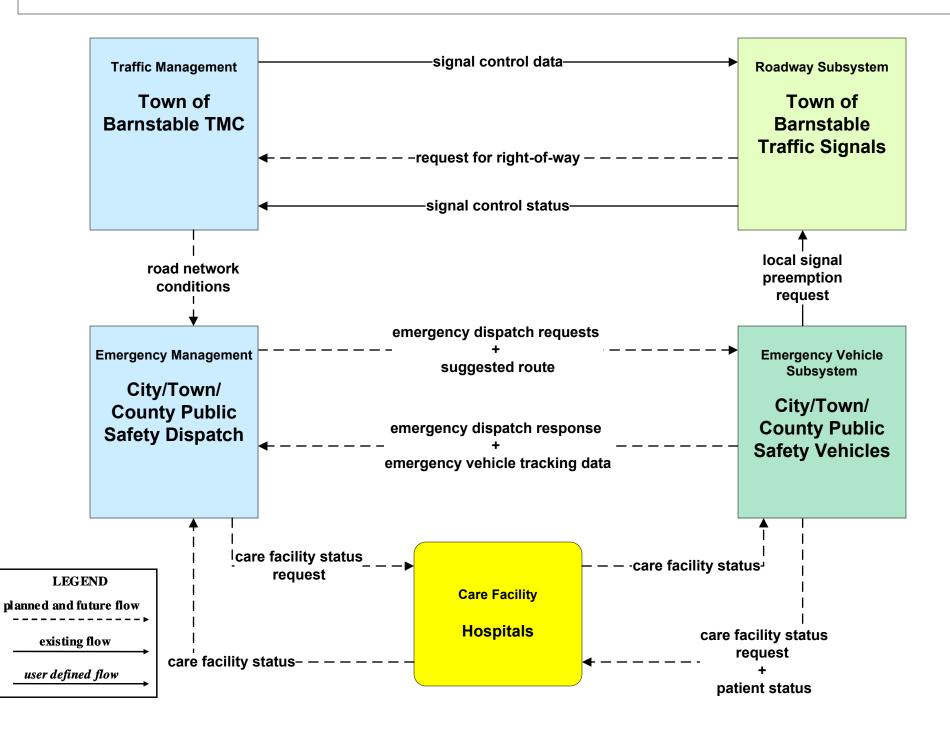




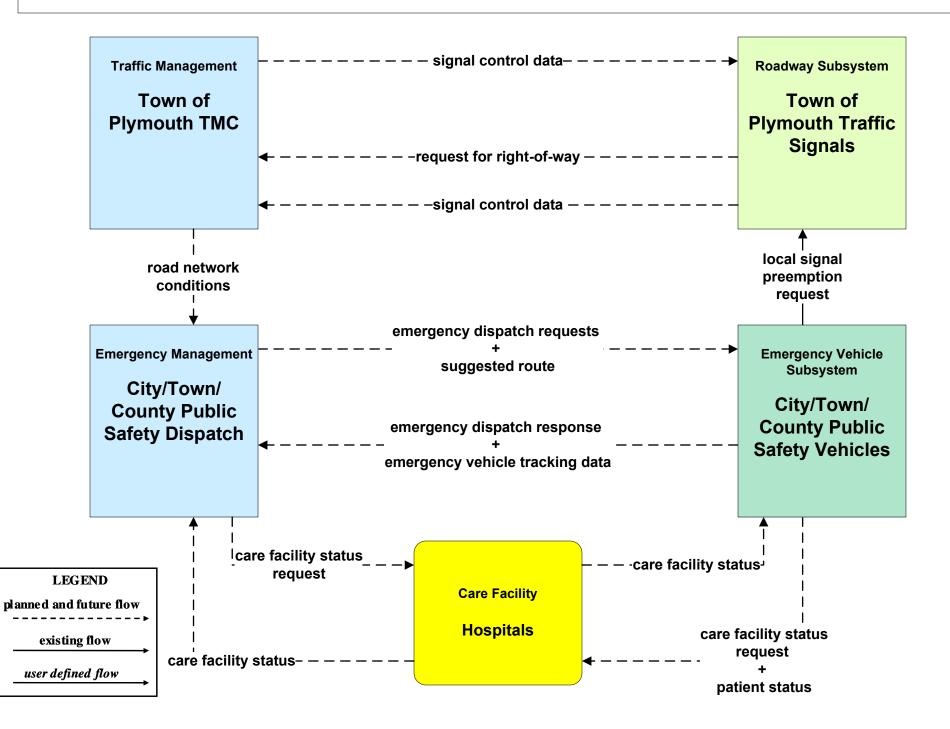
#### EM02 - Emergency Routing City/Town/County Public Safety Vehicles / City of New Bedford TMC



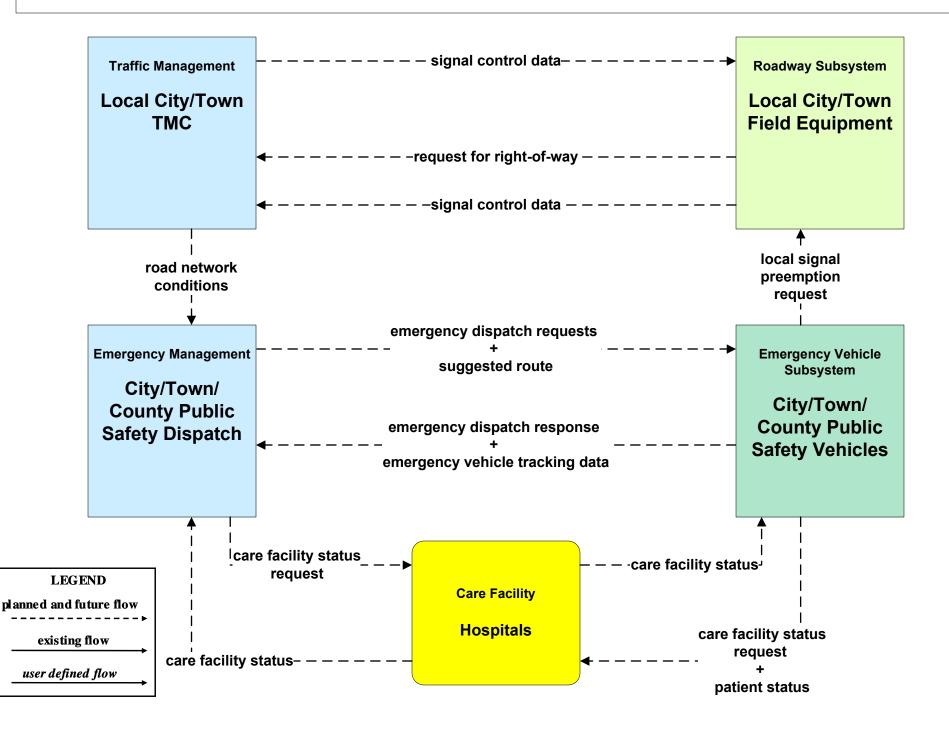
#### EM02 - Emergency Routing City/Town/County Public Safety Vehicles / Town of Barnstable TMC



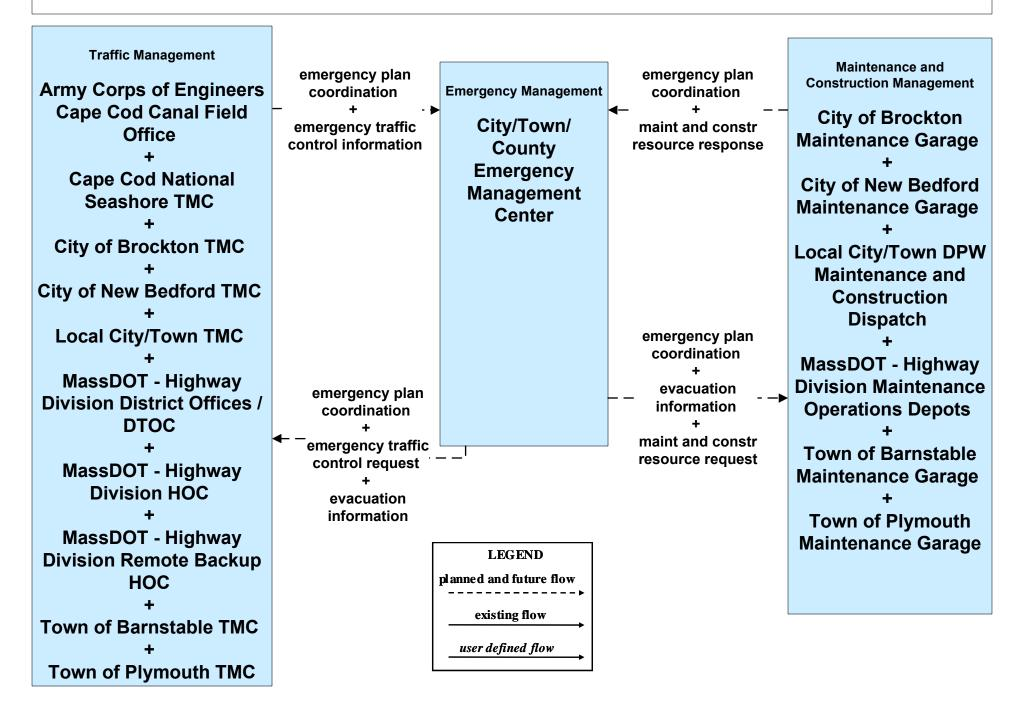
#### EM02 - Emergency Routing City/Town/County Public Safety Vehicles / Town of Plymouth TMC



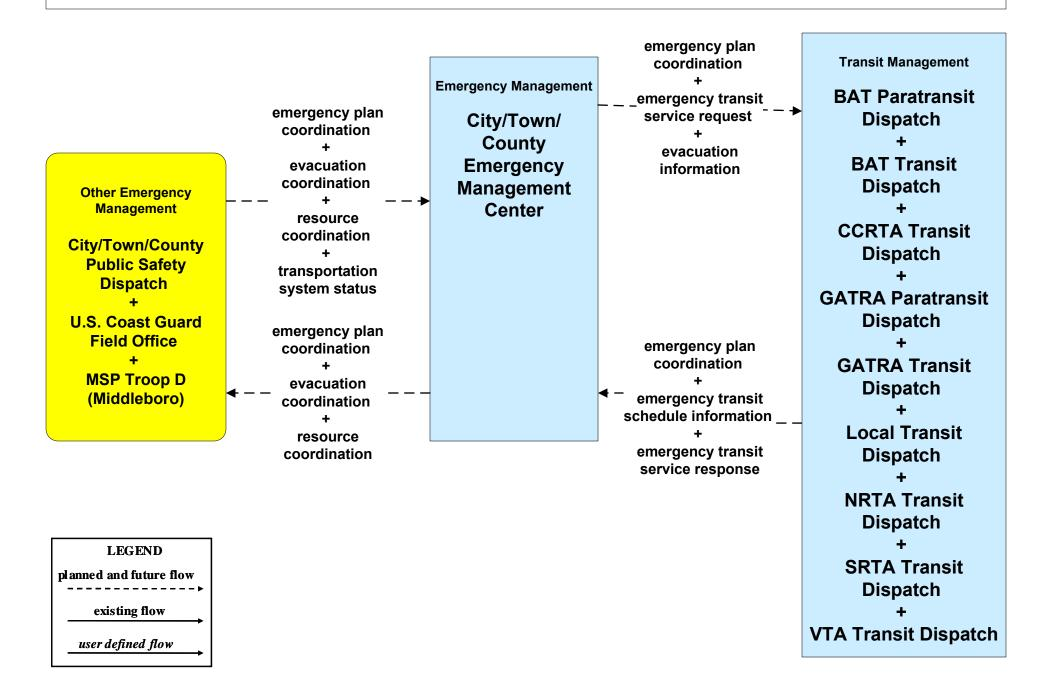
## EM02 - Emergency Routing City/Town/County

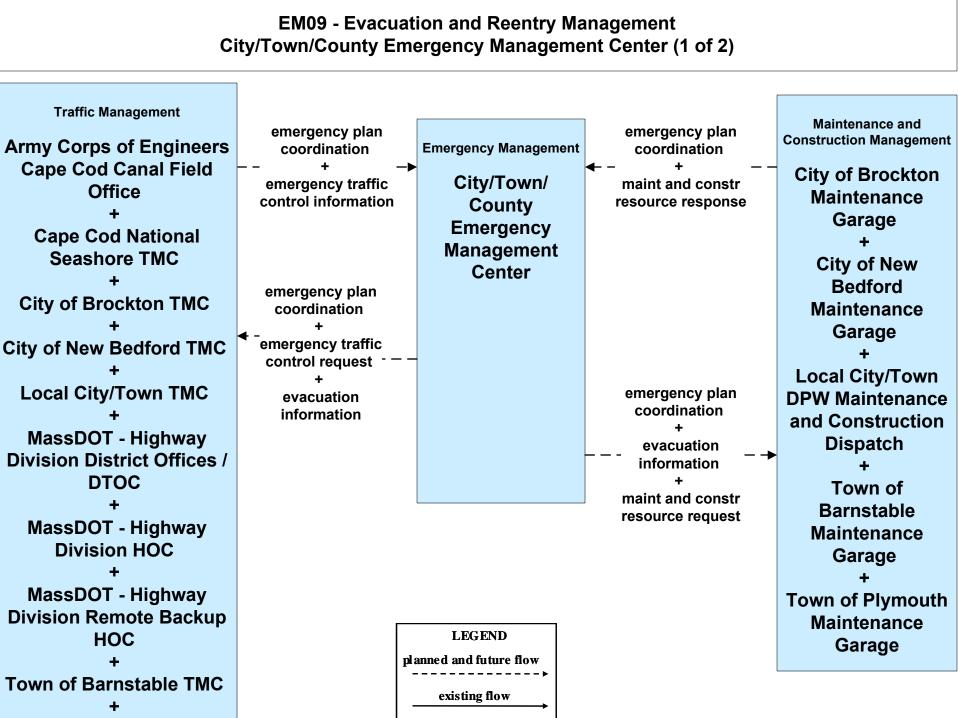


# EM08 - Disaster Response City/Town/County Emergency Management Center (1 of 2)



# EM08 - Disaster Response City/Town/County Emergency Management Center (2 of 2)

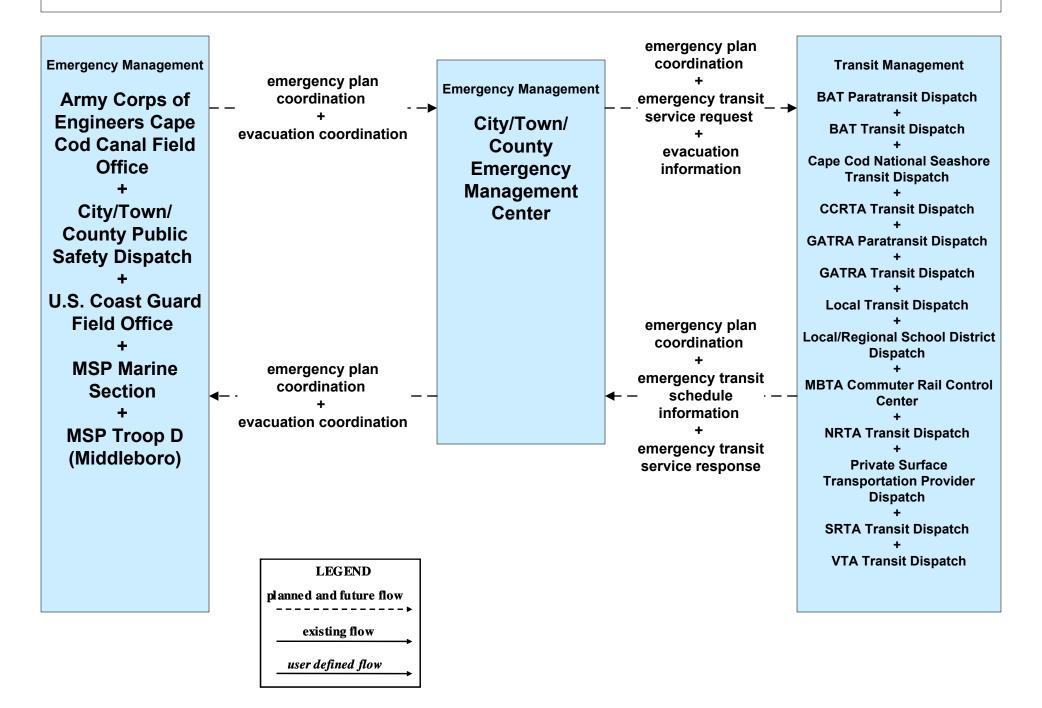


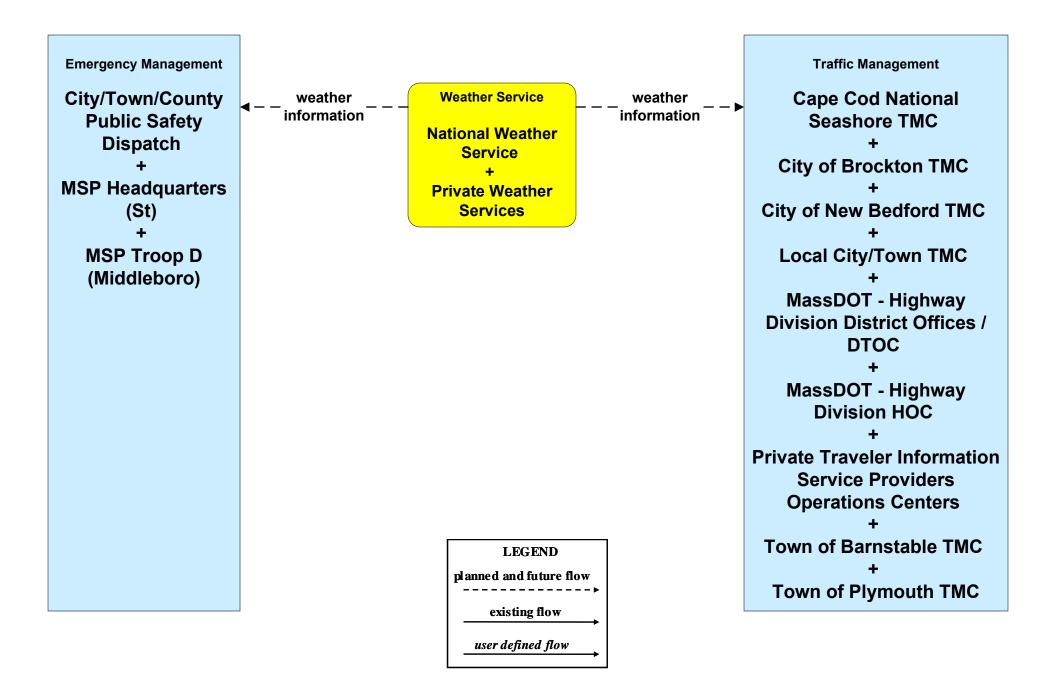


user defined flow

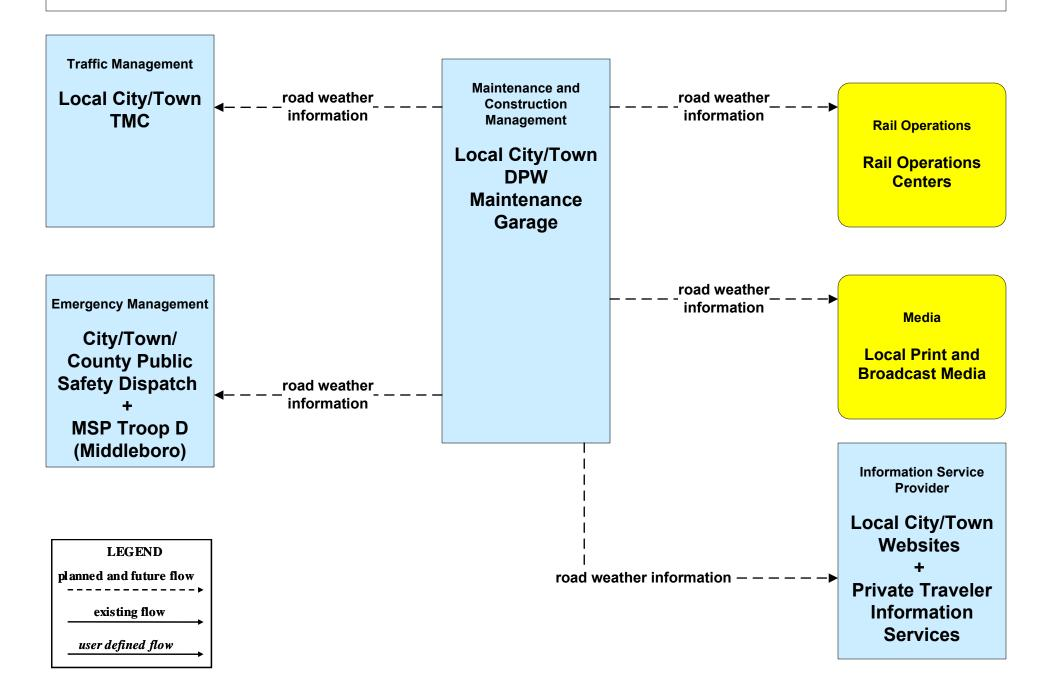
**Town of Plymouth TMC** 

## EM09 - Evacuation and Reentry Management City/Town/County Emergency Management Center (2 of 2)

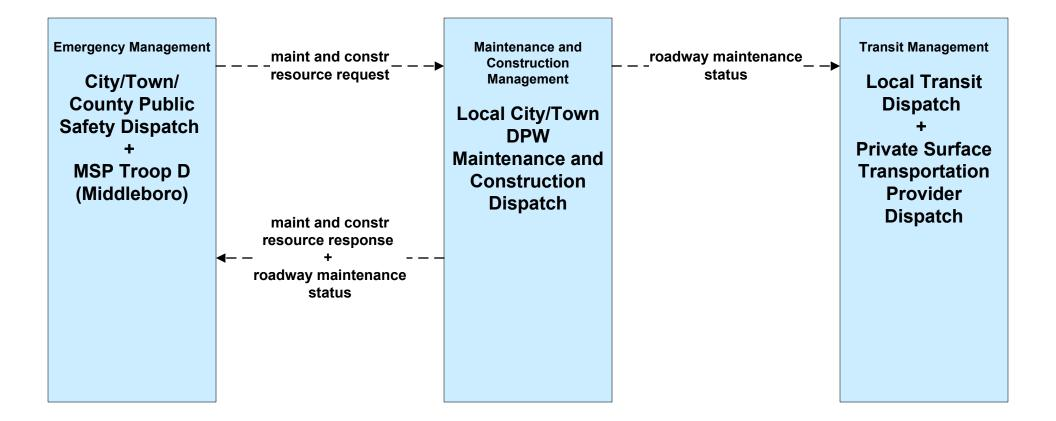


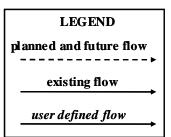


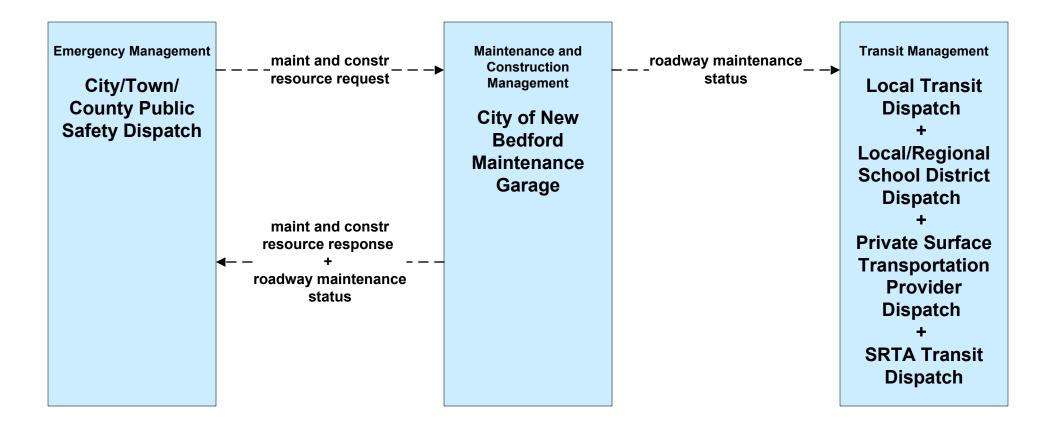
# MC04 - Weather Information Processing and Distribution Local City/Town DPW

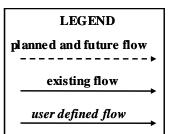


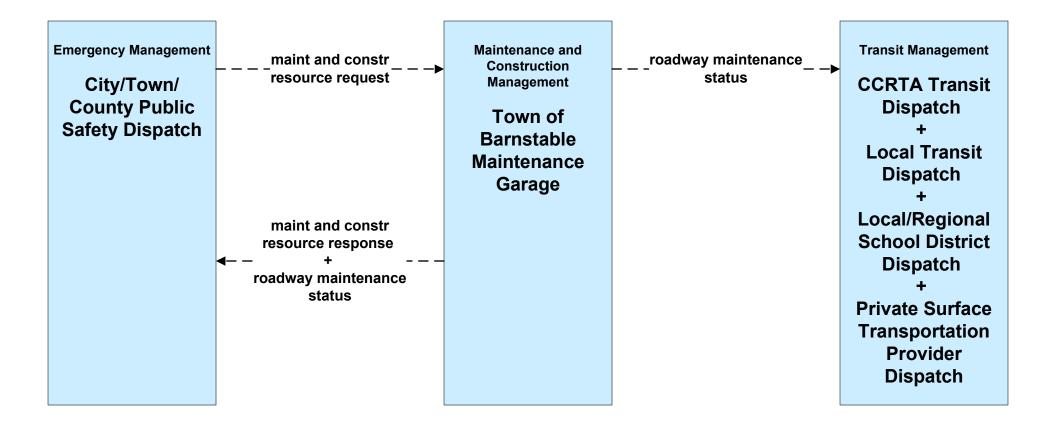
# MC06 - Winter Maintenance Local City/Town (2 of 2)

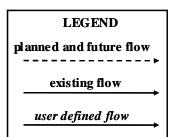




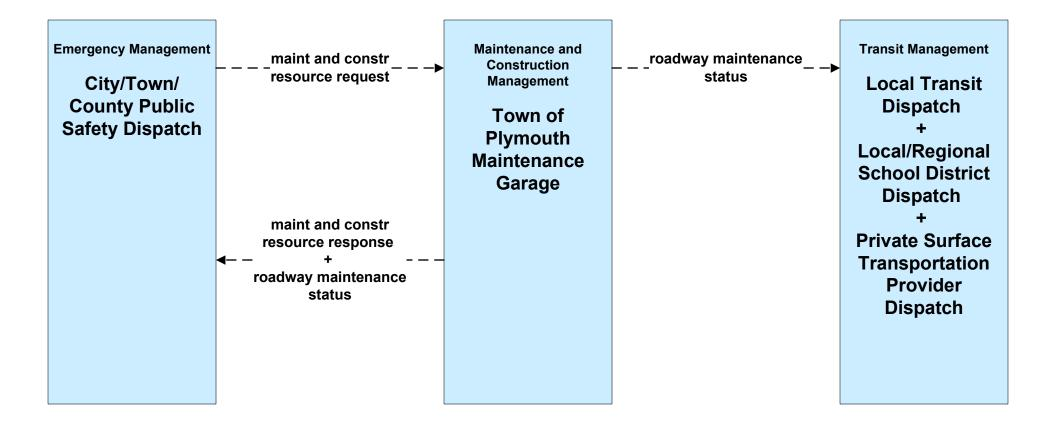


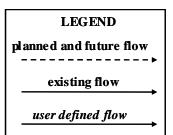






# MC06 - Winter Maintenance Town of Plymouth (2 of 2)





# MC06 - Winter Maintenance City of Brockton (2 of 2)

