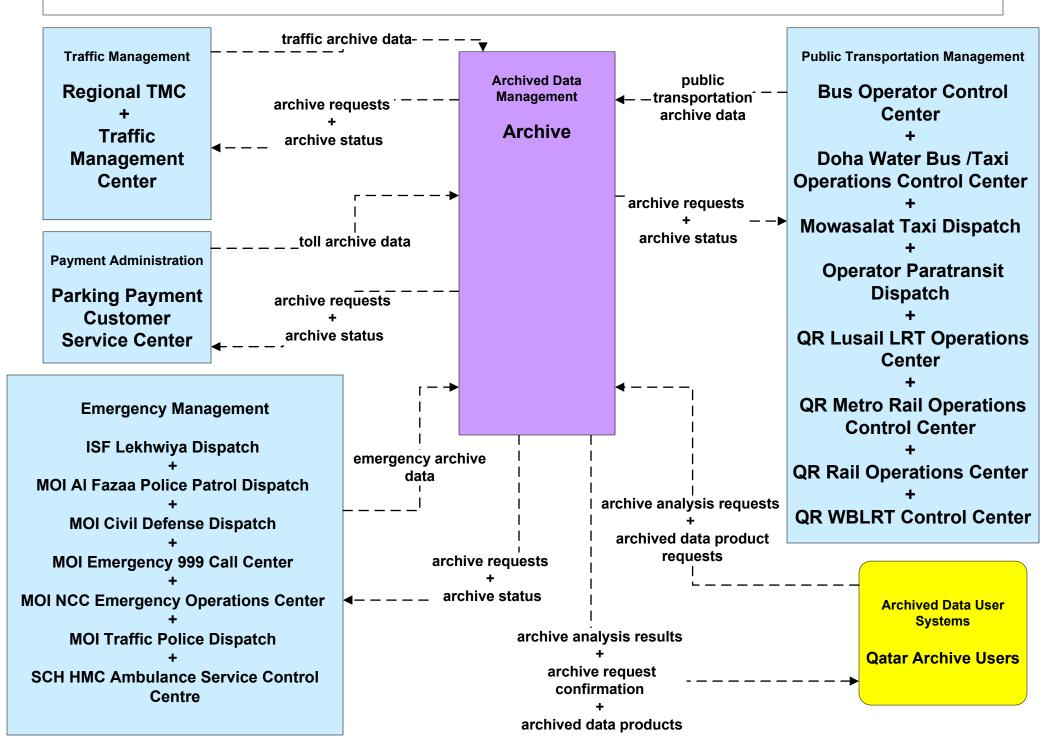
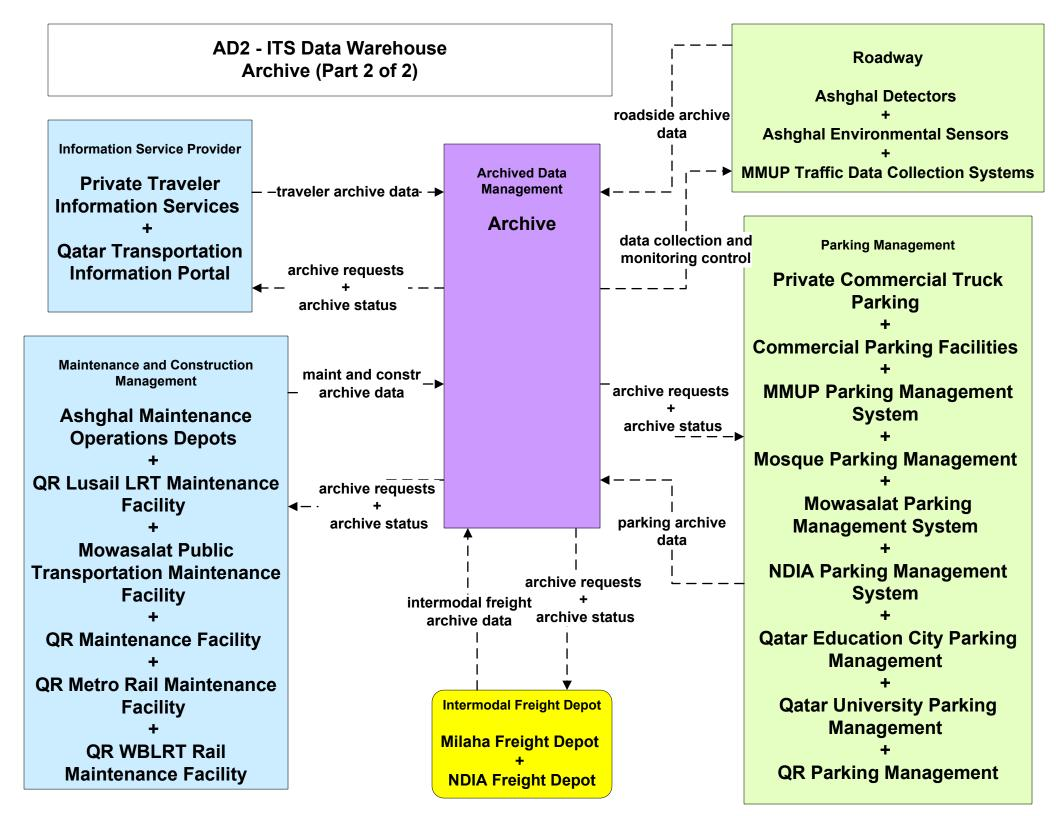
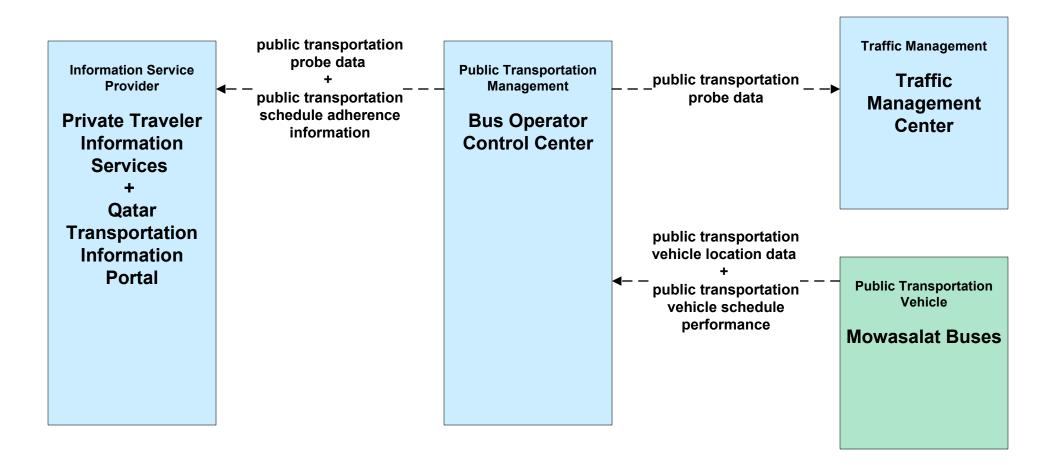
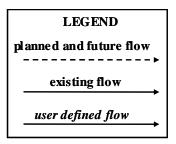
AD2 - ITS Data Warehouse Archive (Part 1 of 2)



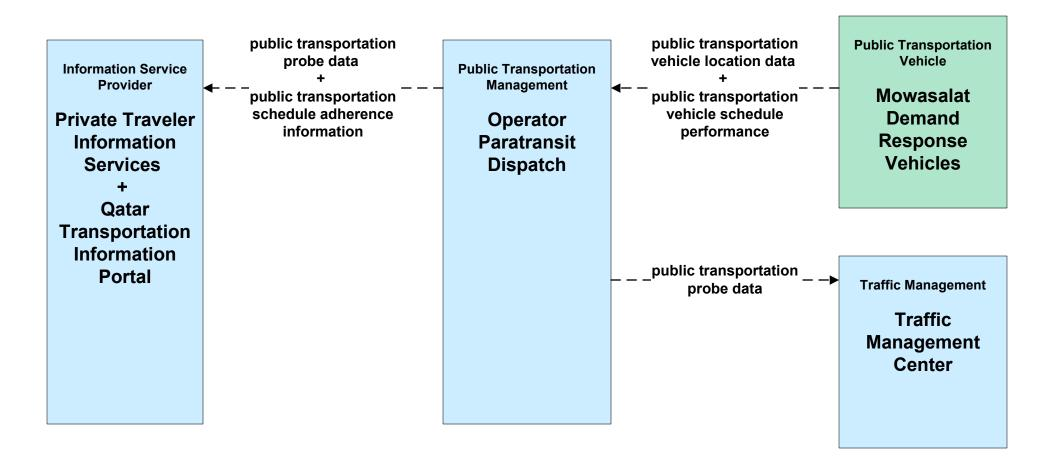


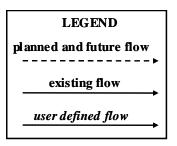
APTS01 - Public Transportation Vehicle Tracking Mowasalat Buses



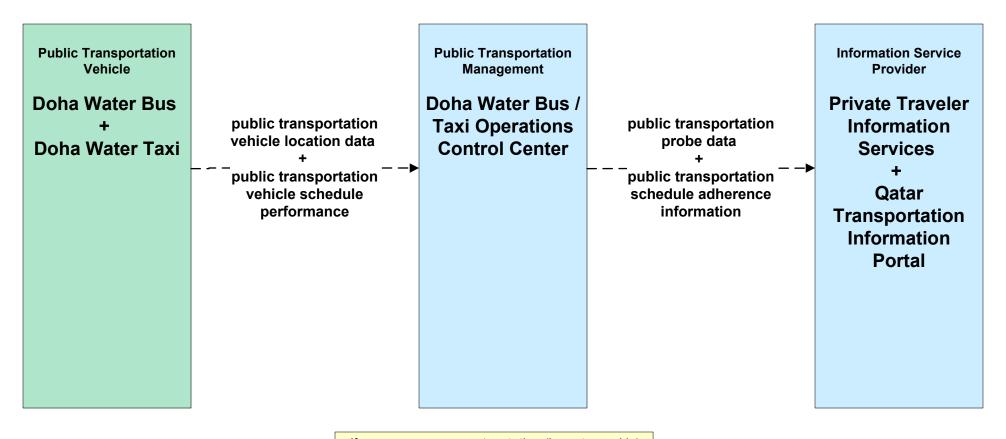


APTS01 - Public Transportation Vehicle Tracking Mowasalat Paratransit





APTS01 - Public Transportation Vehicle Tracking Doha Bay Water Bus and Taxi



LEGEND

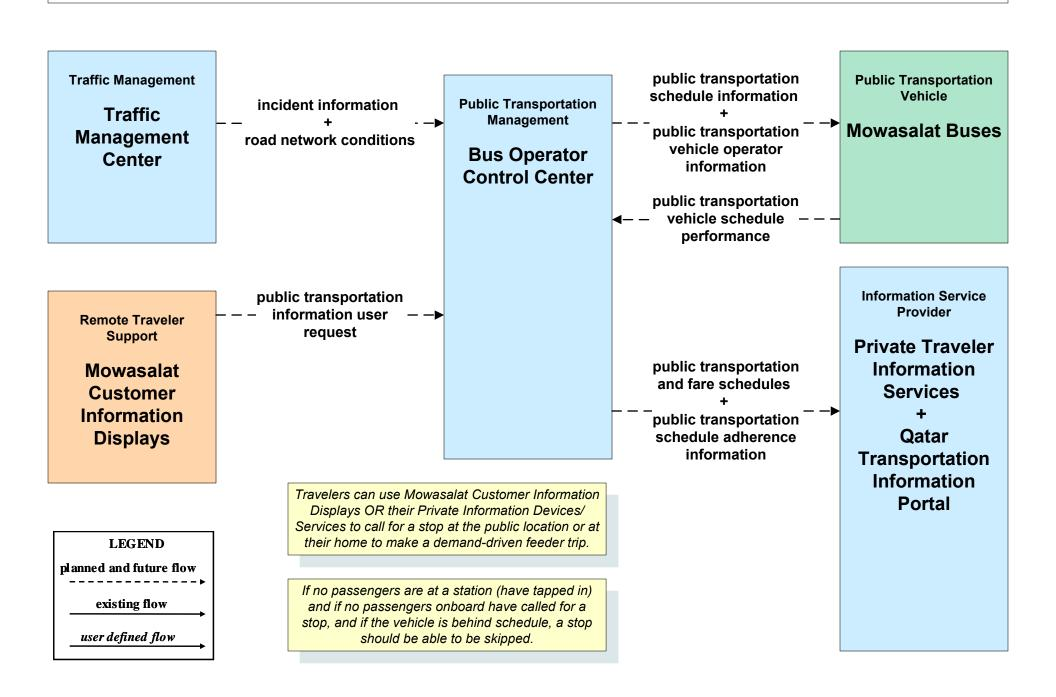
planned and future flow

existing flow

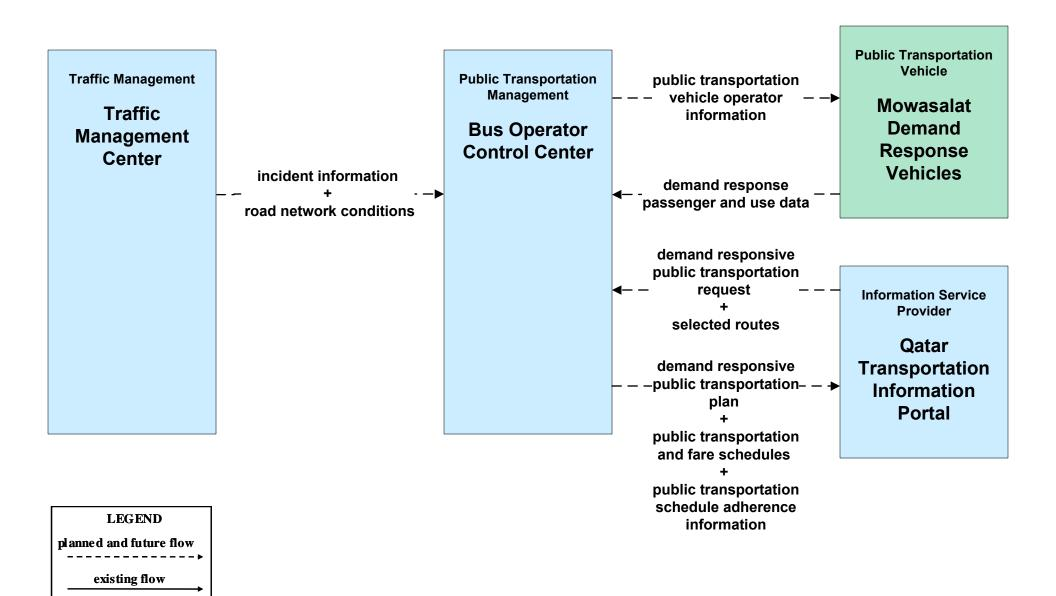
user defined flow

If no passengers are at a station (have tapped in) and if no passengers onboard have called for a stop, and if the vehicle is behind schedule, a stop should be able to be skipped.

APTS02 - Public Transportation Fixed-Route Operations Mowasalat Bus

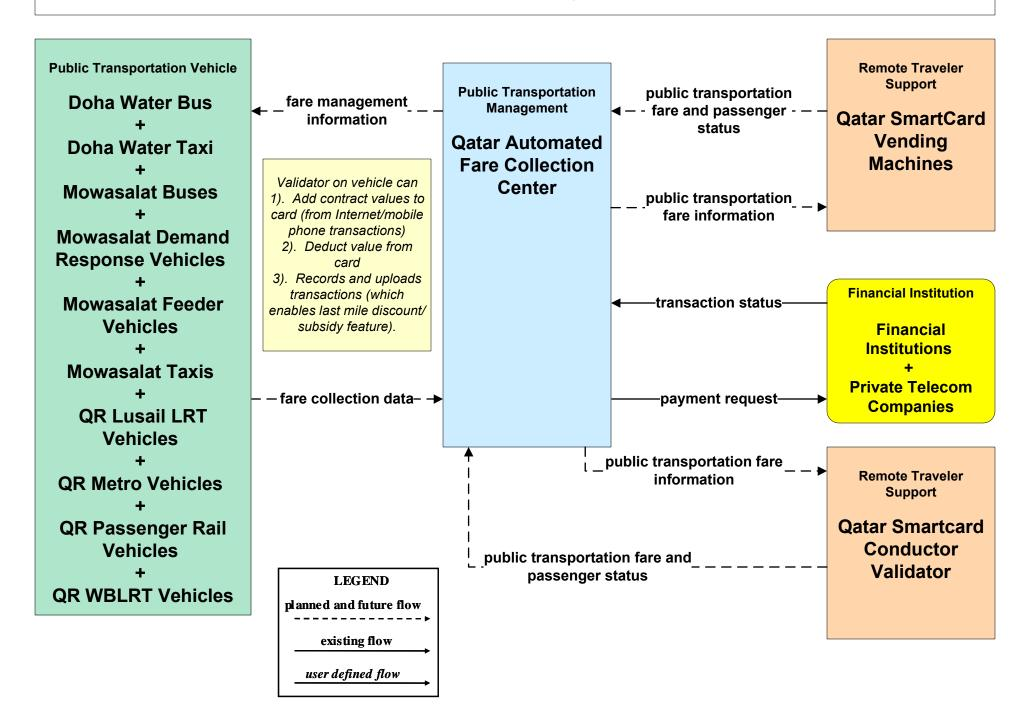


APTS03 - Demand Response Public Transportation Operations Mowasalat Demand Response

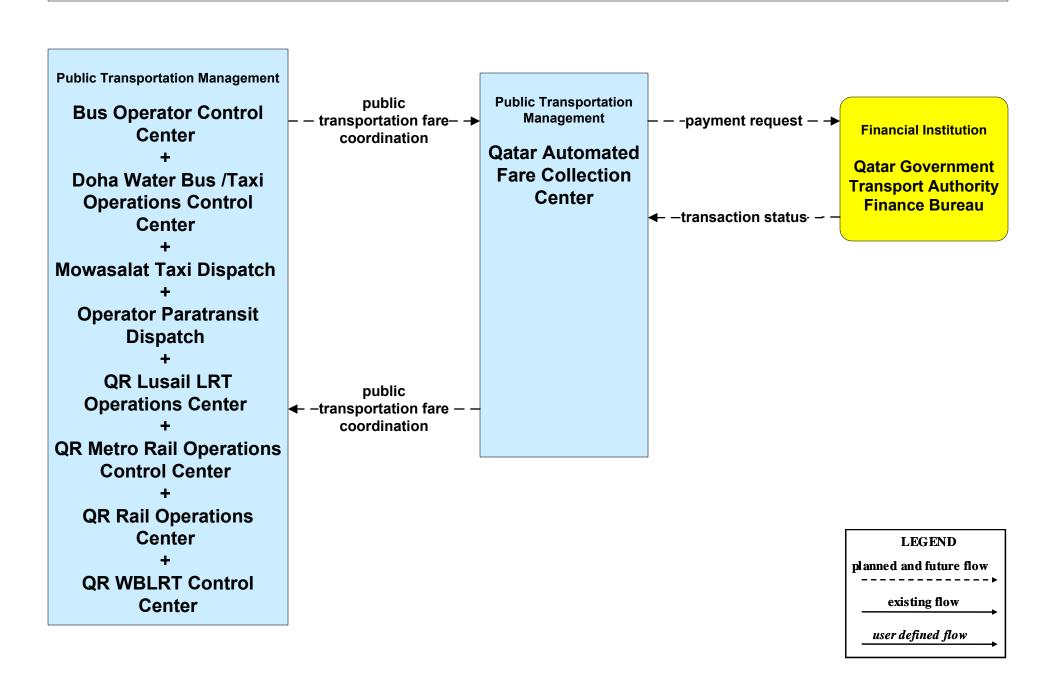


user defined flow

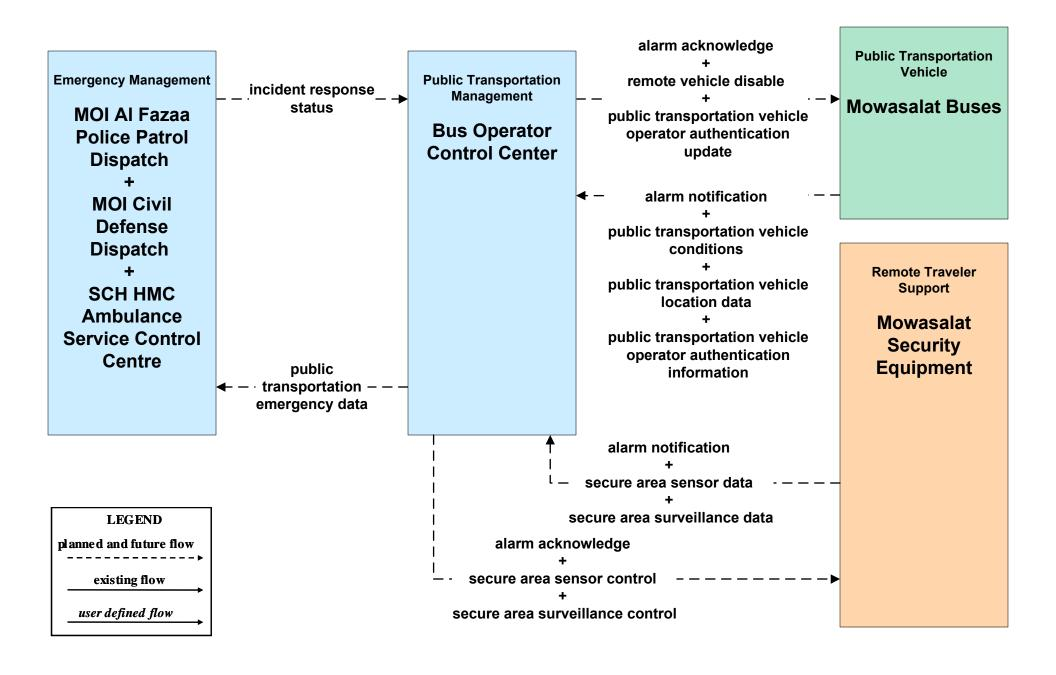
APTS04 - Public Transportation Passenger and Fare Payment Qatar SmartCard System



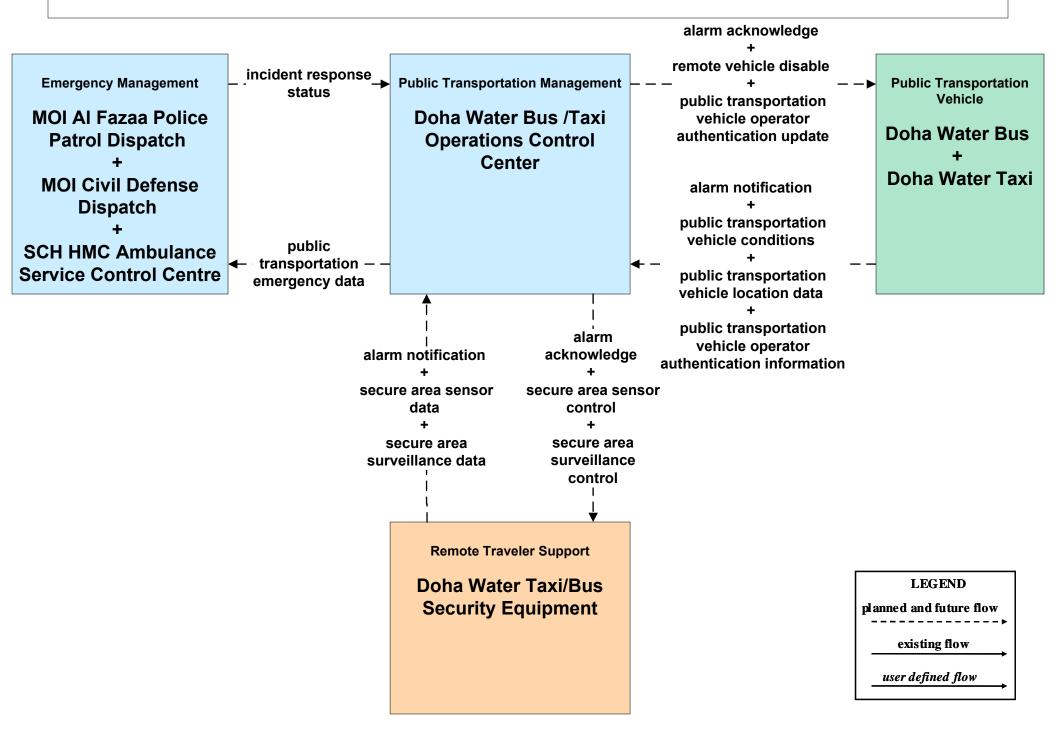
APTS04 - Public Transportation Passenger and Fare Payment Public Transportation Fare Coordination



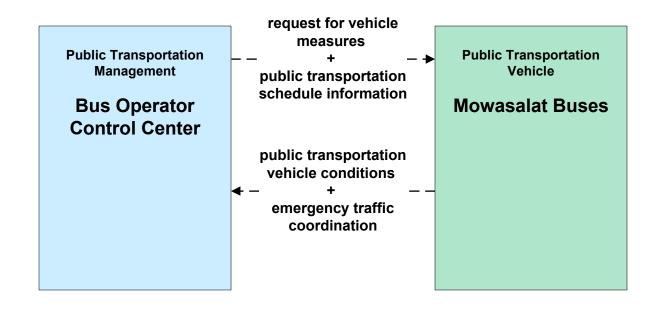
APTS05 - Public Transportation Security Mowasalat Bus

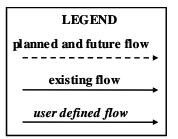


APTS05 - Public Transportation Security Doha Water Bus and Taxi

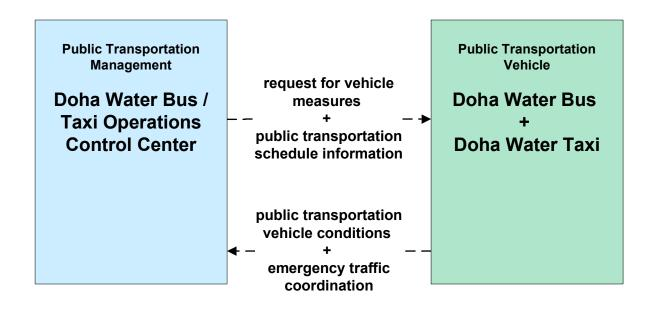


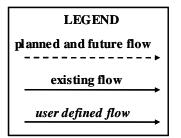
APTS06 - Public Transportation Fleet Management Mowasalat Bus



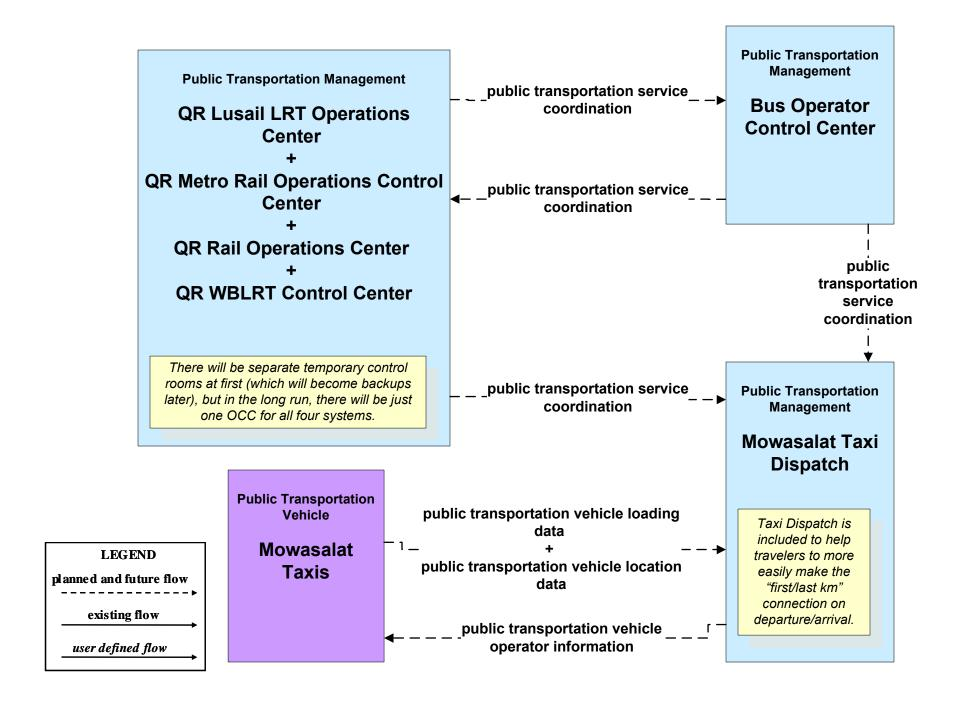


APTS06 - Public Transportation Fleet Management Doha Water Bus

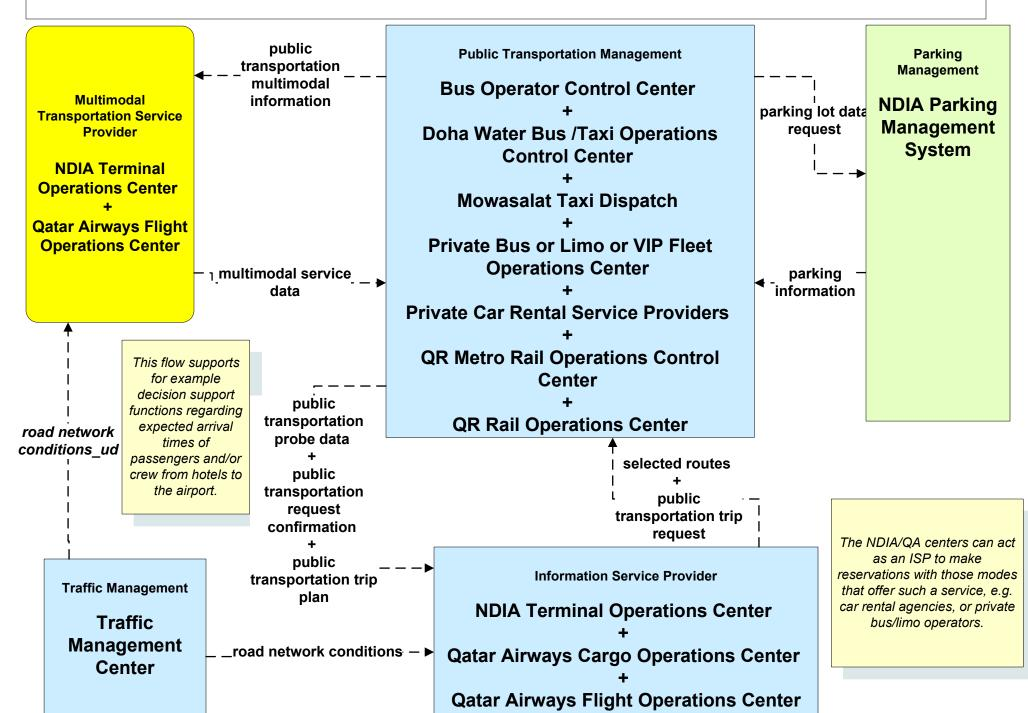




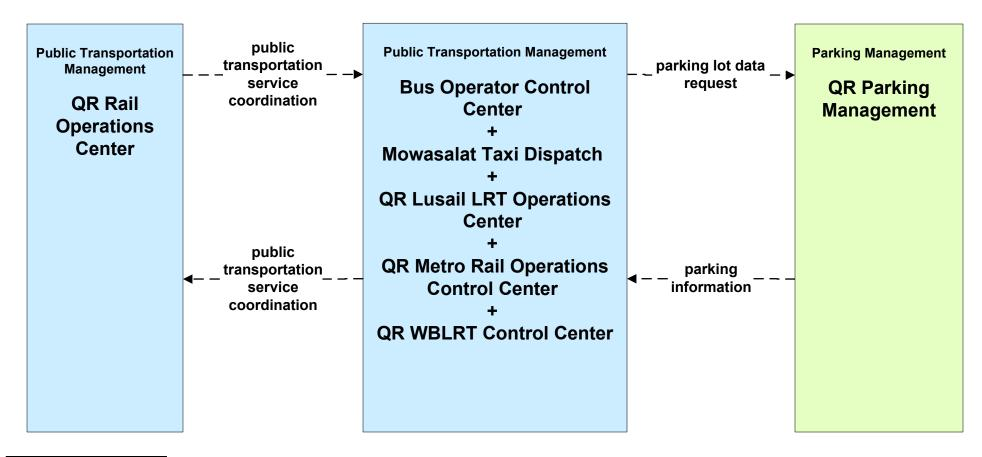
APTS07 - Multimodal Coordination Public Transportation Information Exchange



APTS07 - Multimodal Coordination NDIA



APTS07 - Multimodal Coordination Qatar Railways



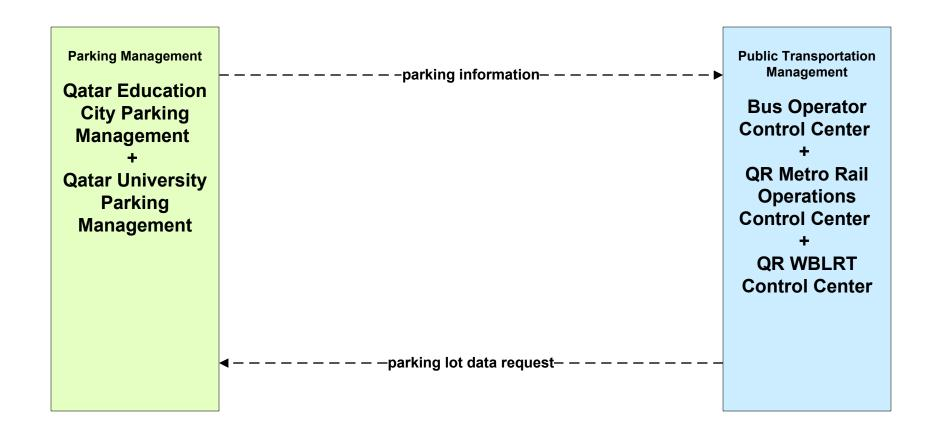
LEGEND

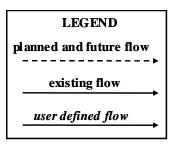
planned and future flow

existing flow

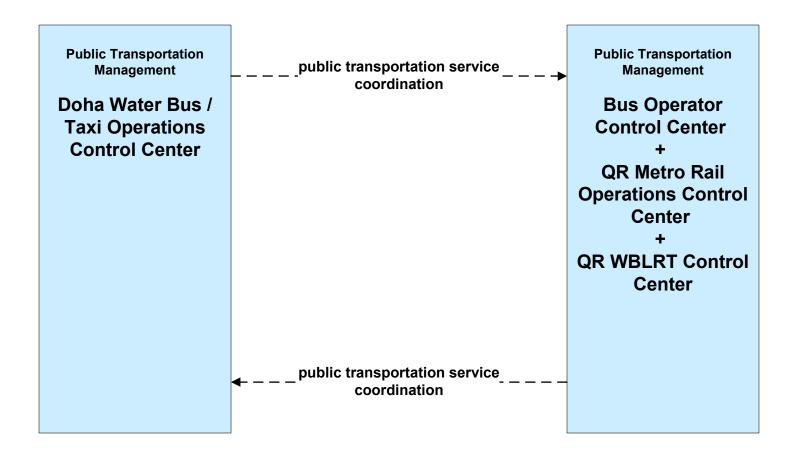
user defined flow

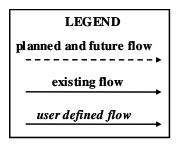
APTS07 - Multimodal Coordination Qatar Education City and Qatar University



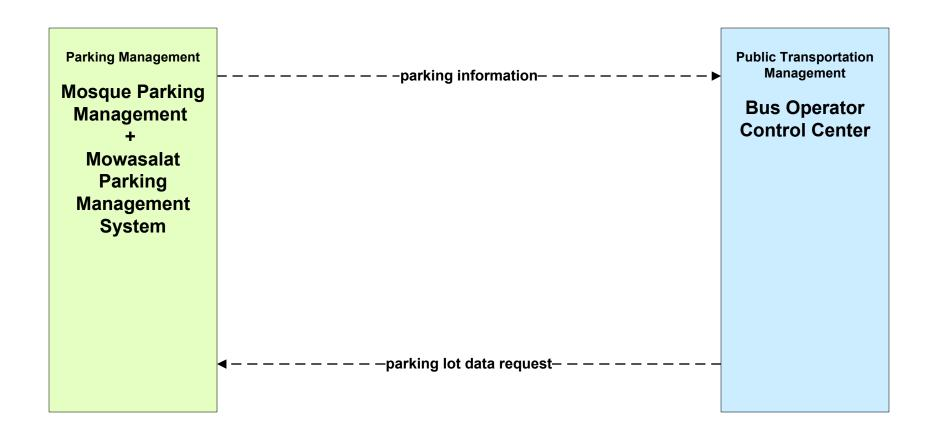



APTS07 - Multimodal Coordination Doha Bay Water Bus and Taxi



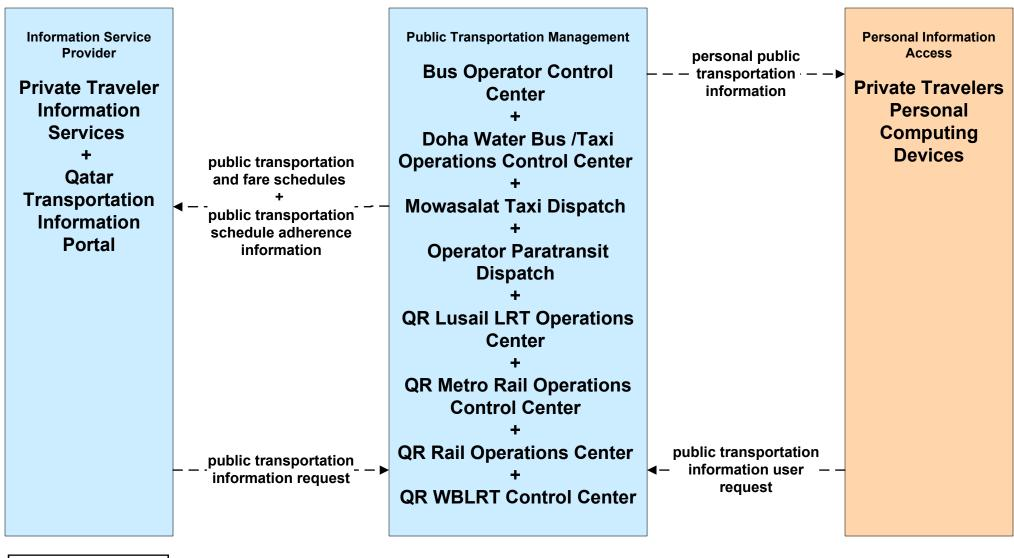


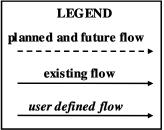
APTS07 - Multimodal Coordination Mosque Parking



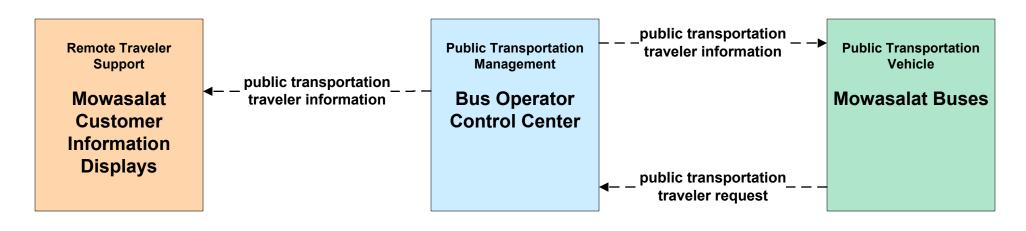


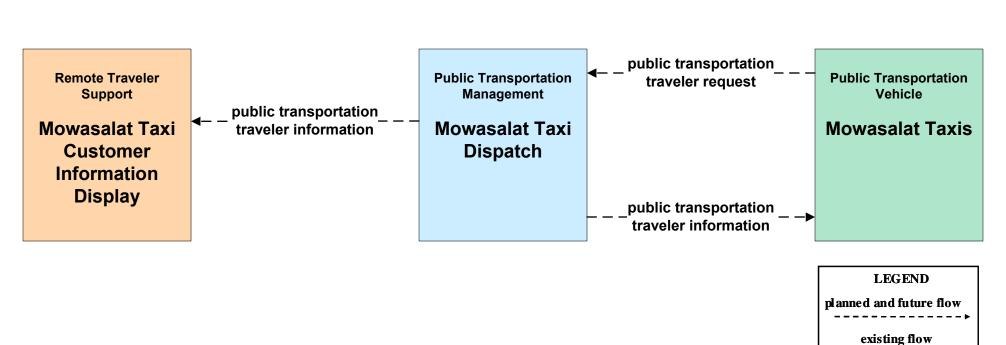
APTS08 - Public Transportation Traveler Information Private Traveler Information





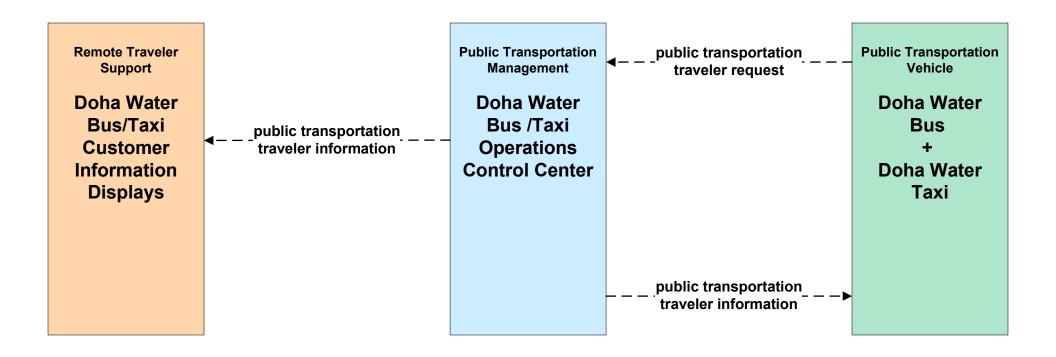
APTS08 - Public Transportation Traveler Information Mowasalat

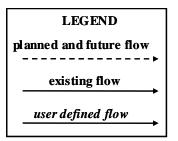




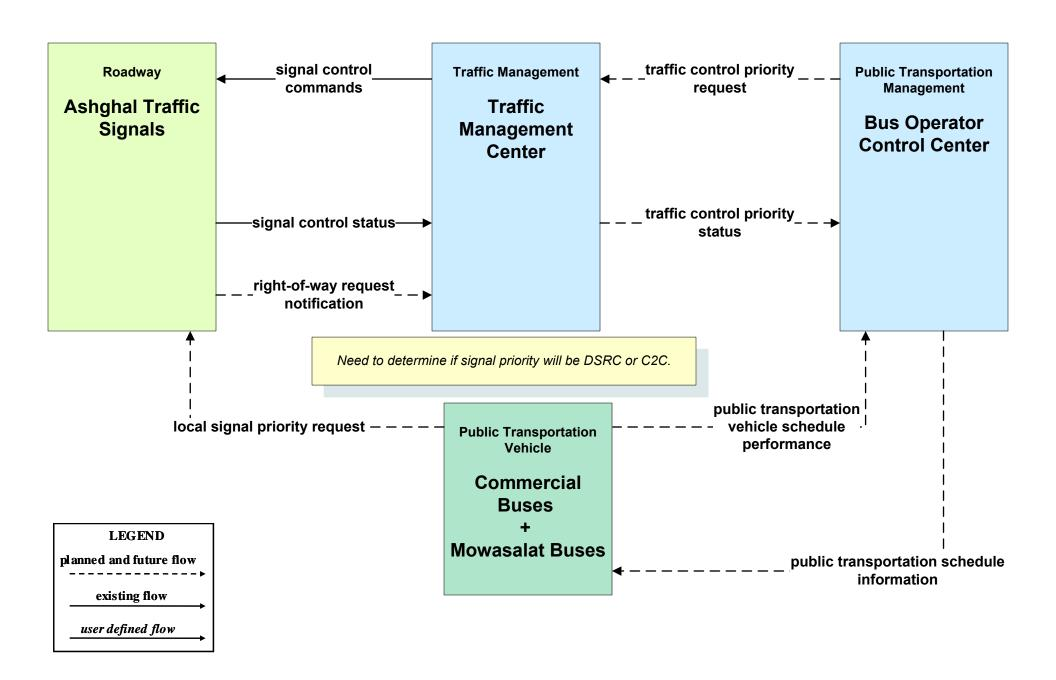
user defined flow

APTS08 - Public Transportation Traveler Information Doha Bay Water Taxi

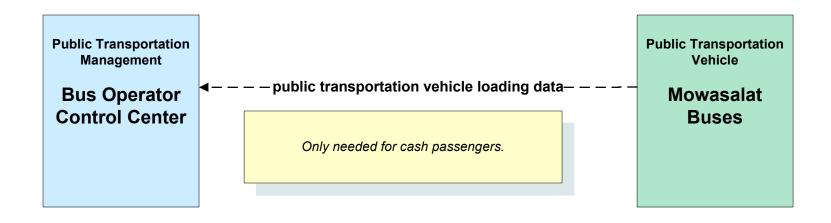


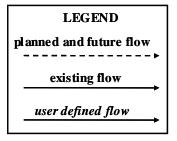


APTS09 - Public Transportation Signal Priority Mowasalat Buses

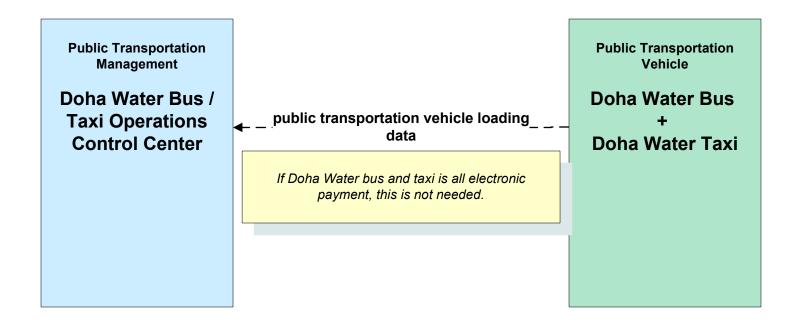


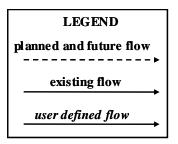
APTS10 – Public Transportation Passenger Counting Mowasalat



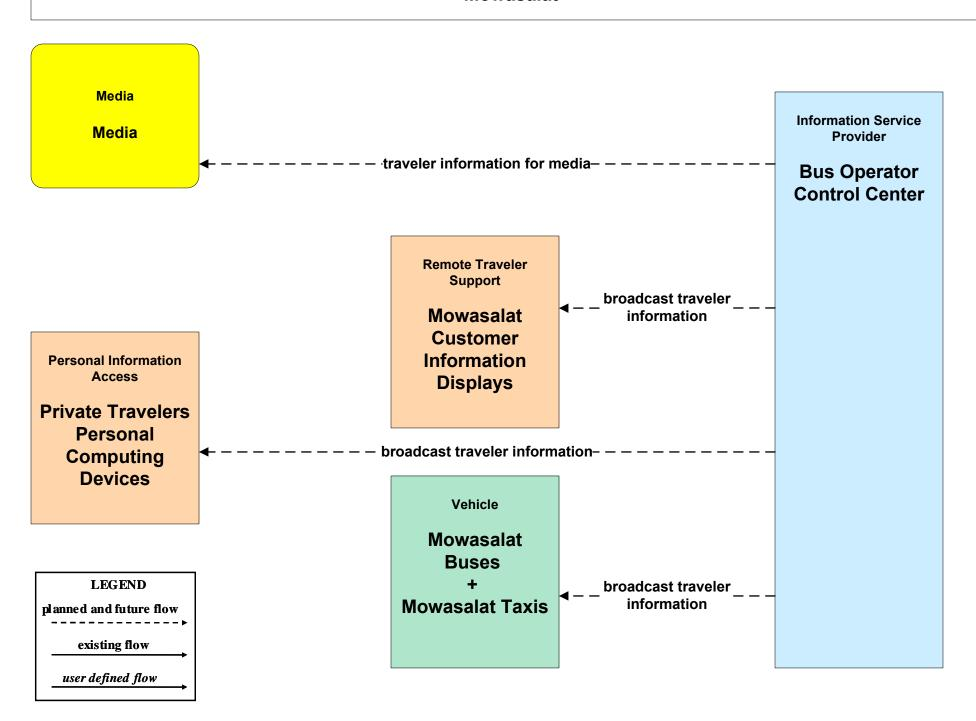


APTS10 – Public Transportation Passenger Counting Doha Bay Water Taxi

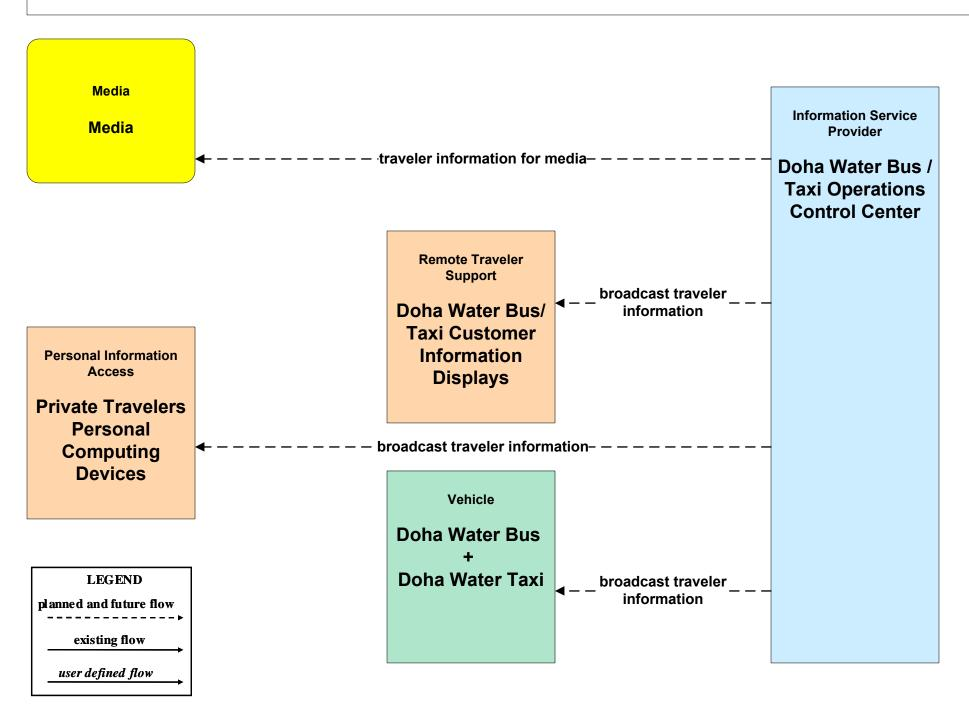




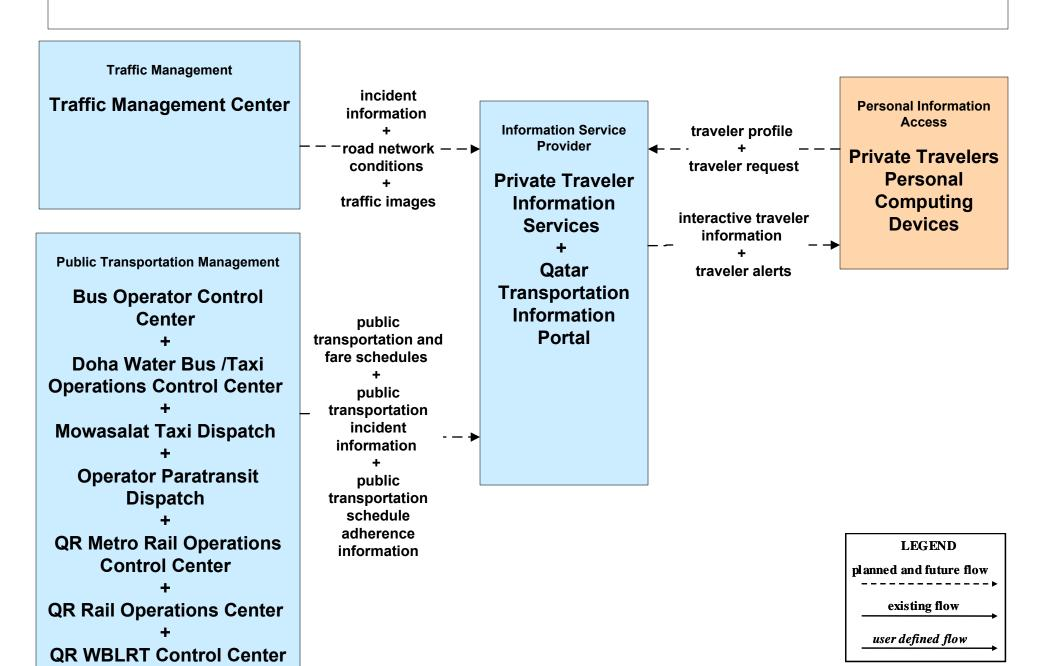
ATIS01 - Broadcast Traveler Information Mowasalat



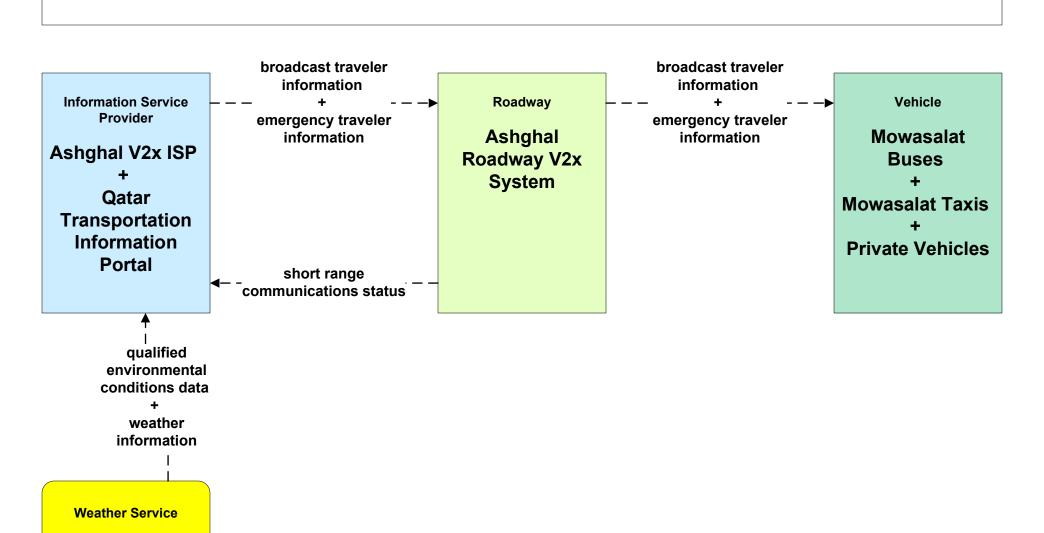
ATIS01 - Broadcast Traveler Information Doha Bay Water Taxi and Bus



ATIS02 - Interactive Traveler Information

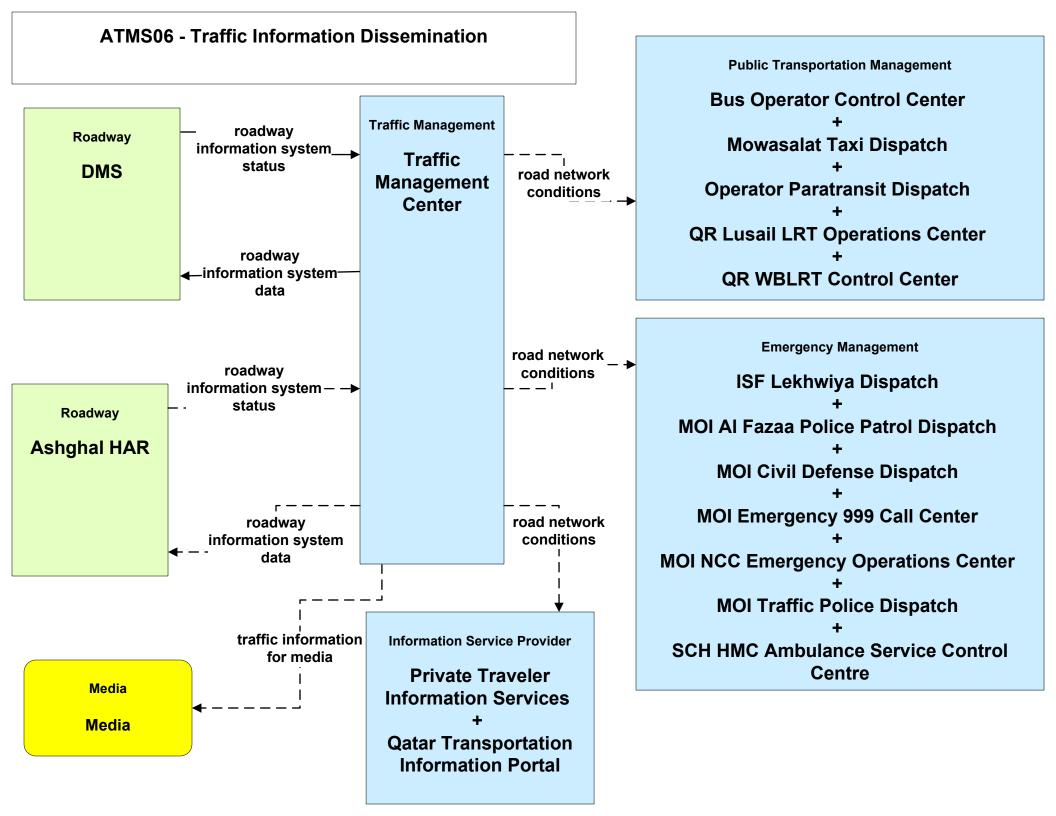


ATIS10 - SHORT Range Communications Traveler Information

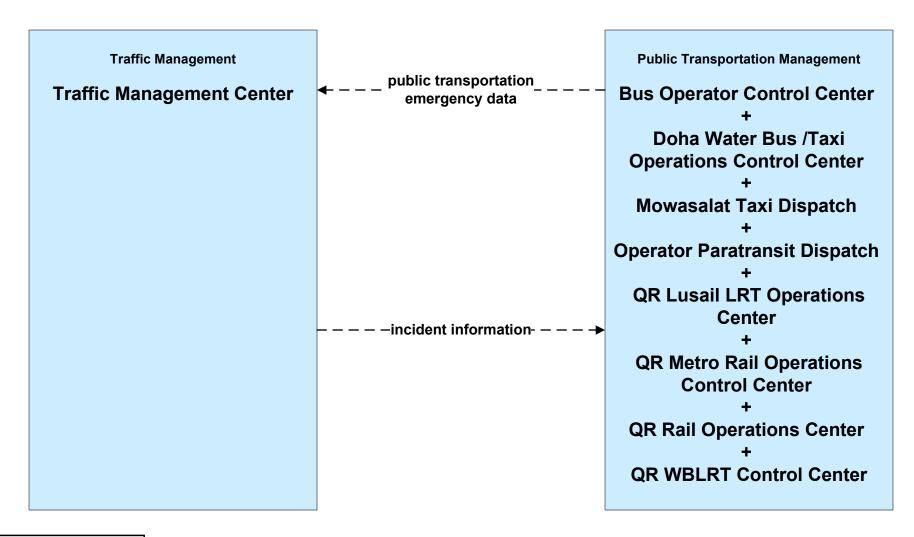


Qatar Meteorology Department

Private Weather Services

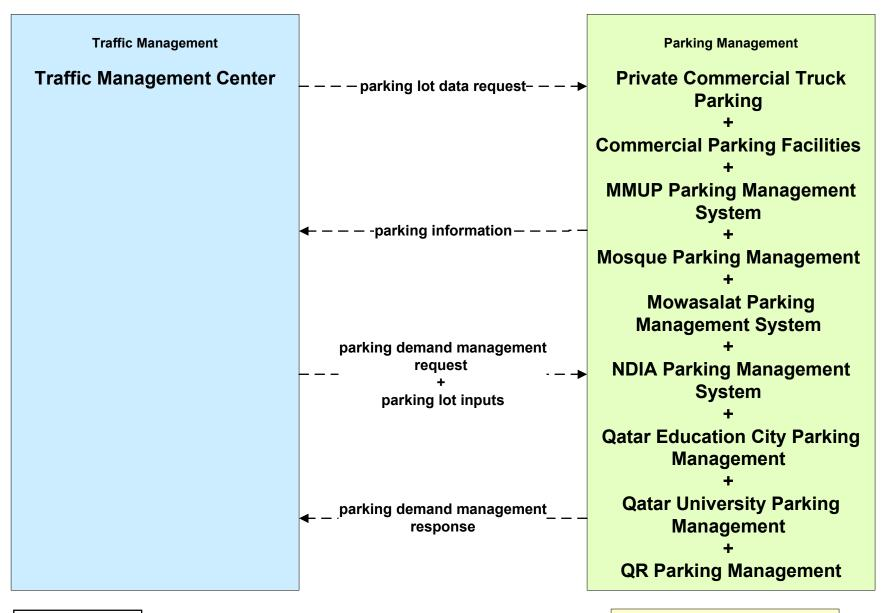


ATMS08 - Incident Management Public Transportation Operations



LEGEND
planned and future flow
existing flow
user defined flow

ATMS09 - Traffic Forecast and Demand Management Parking Management Systems for Special Events



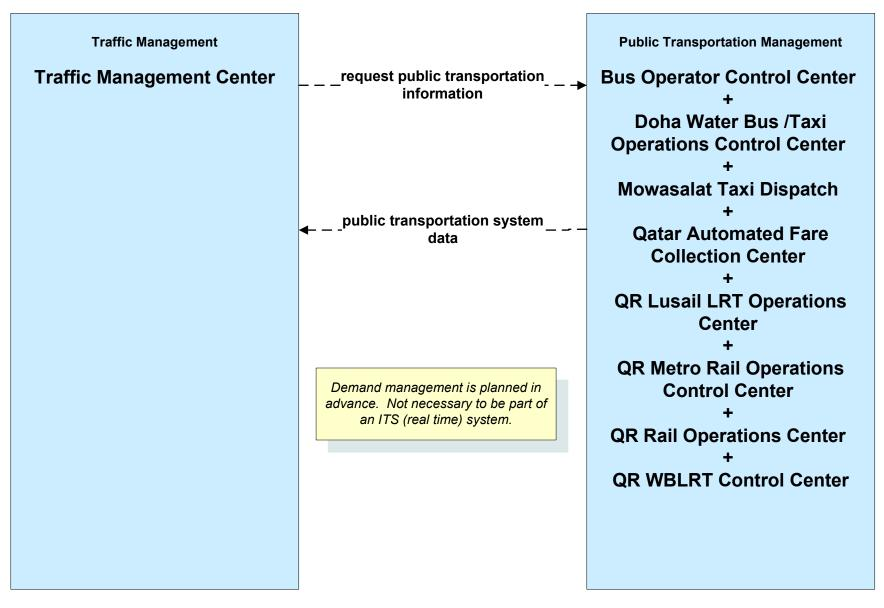
LEGEND
planned and future flow

existing flow

user defined flow

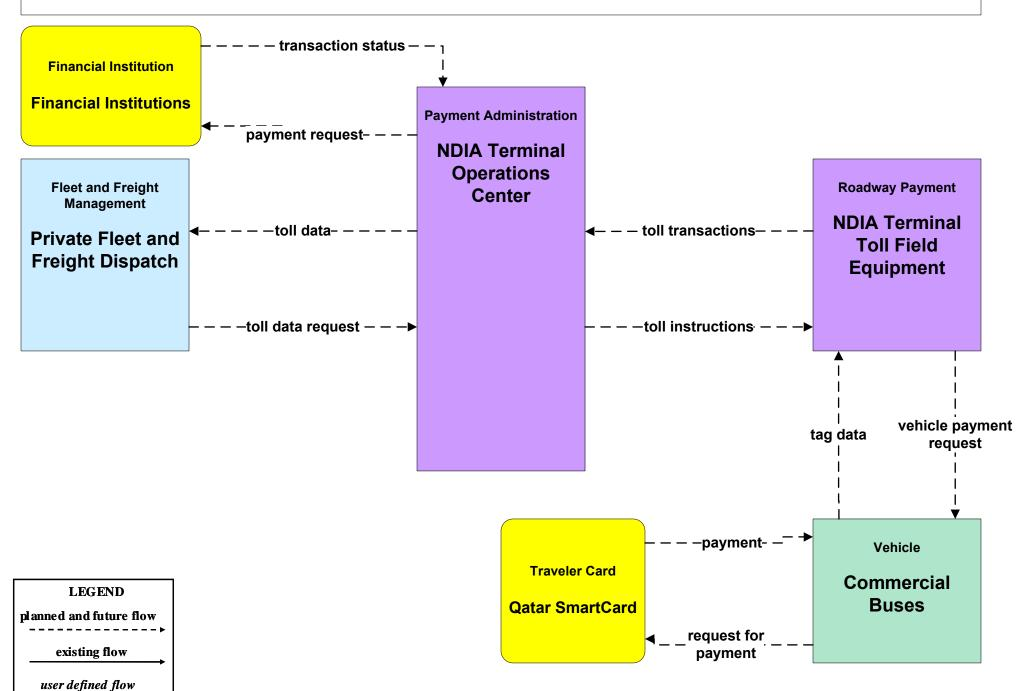
Will Ashghal include: Lusail Parking or Ashghal (TBD?) Park and Ride parking?

ATMS09 - Traffic Forecast and Demand Management Public Transportation Management Systems for Special Events

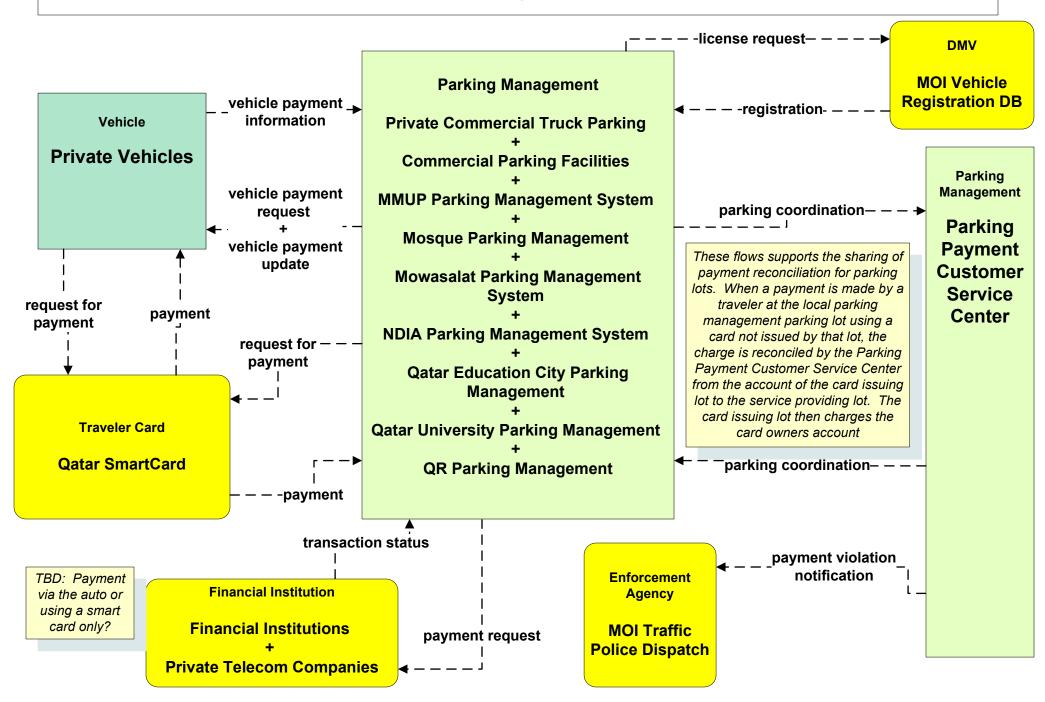


LEGEND
planned and future flow
existing flow
user defined flow

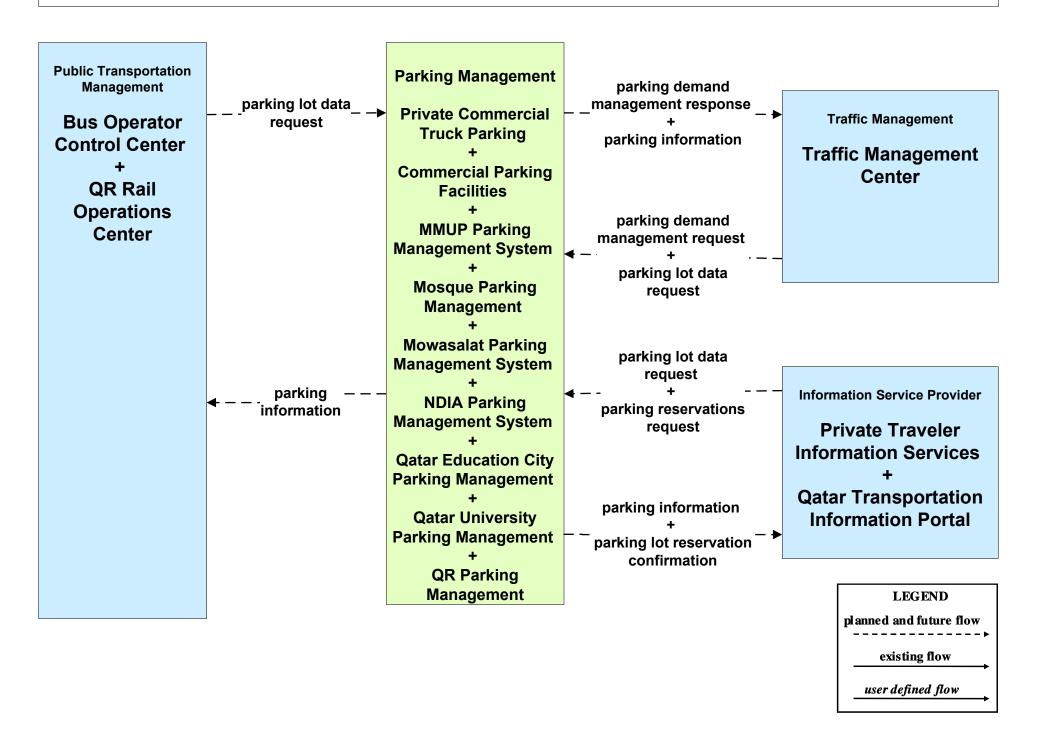
ATMS10 - Electronic Toll Collection NDIA Land-Side Congestion Management Operations



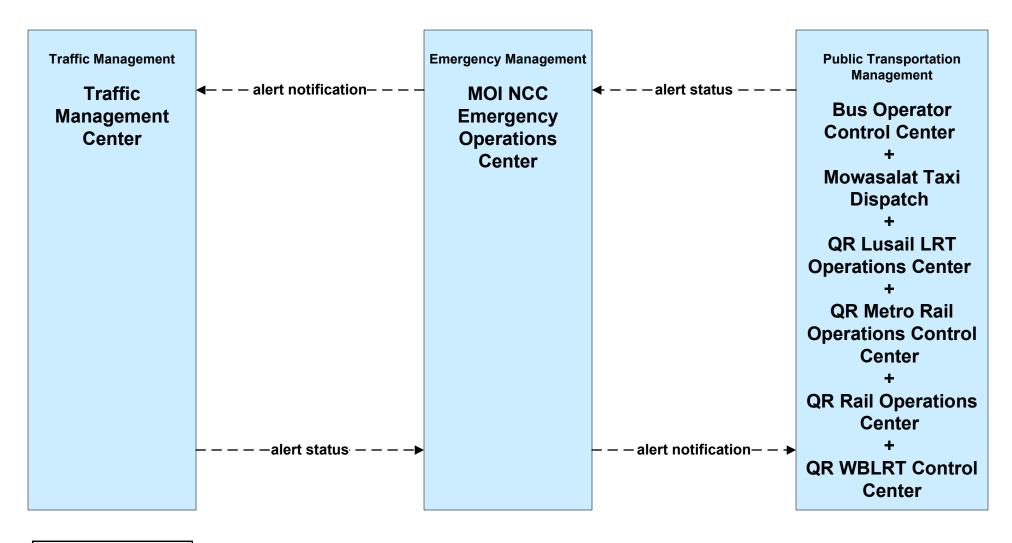
ATMS16 - Parking Facility Management Ashghal

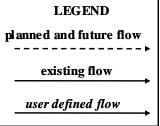


ATMS17 - Regional Parking Management

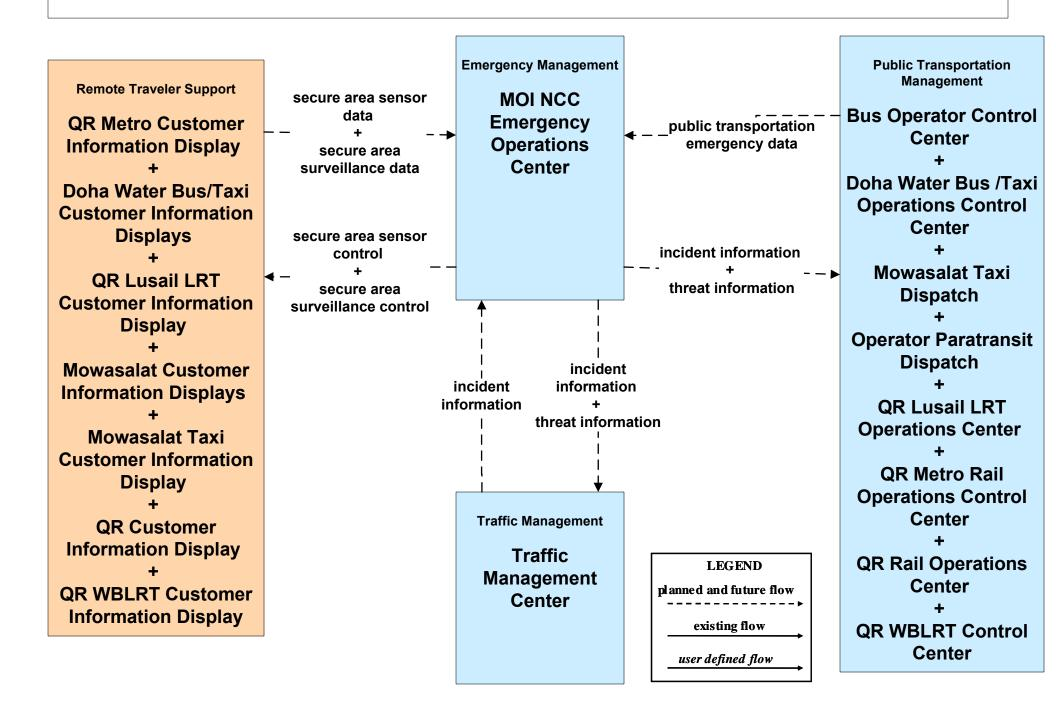


EM06 - Wide Area Alerts

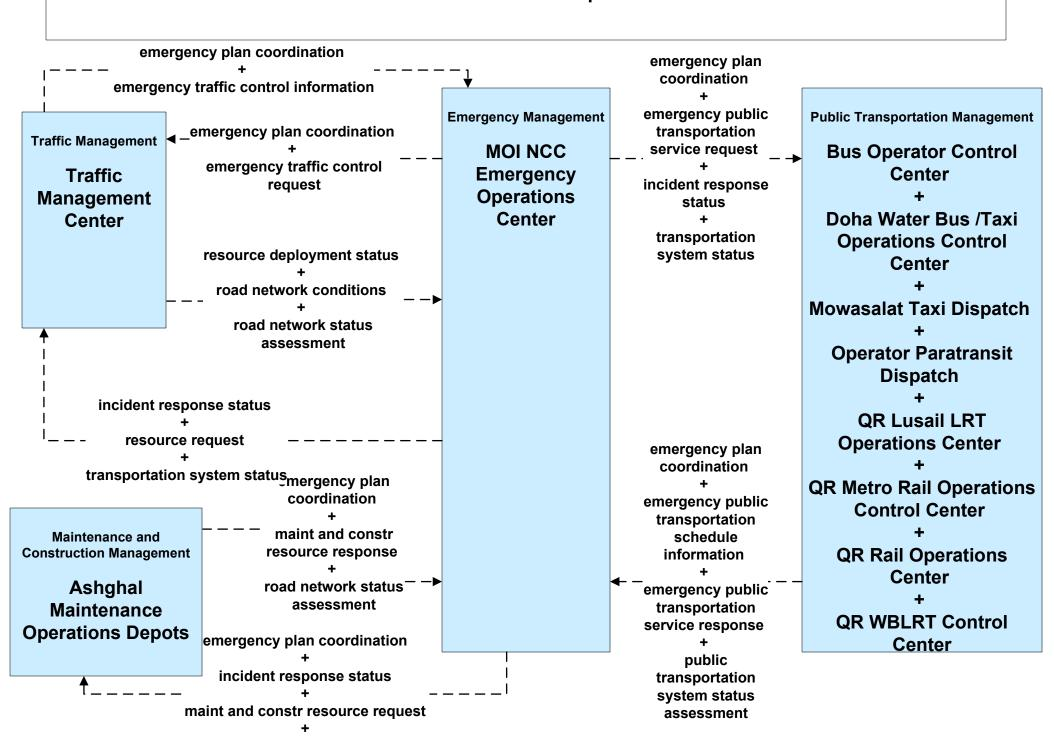




EM07 - Early Warning System

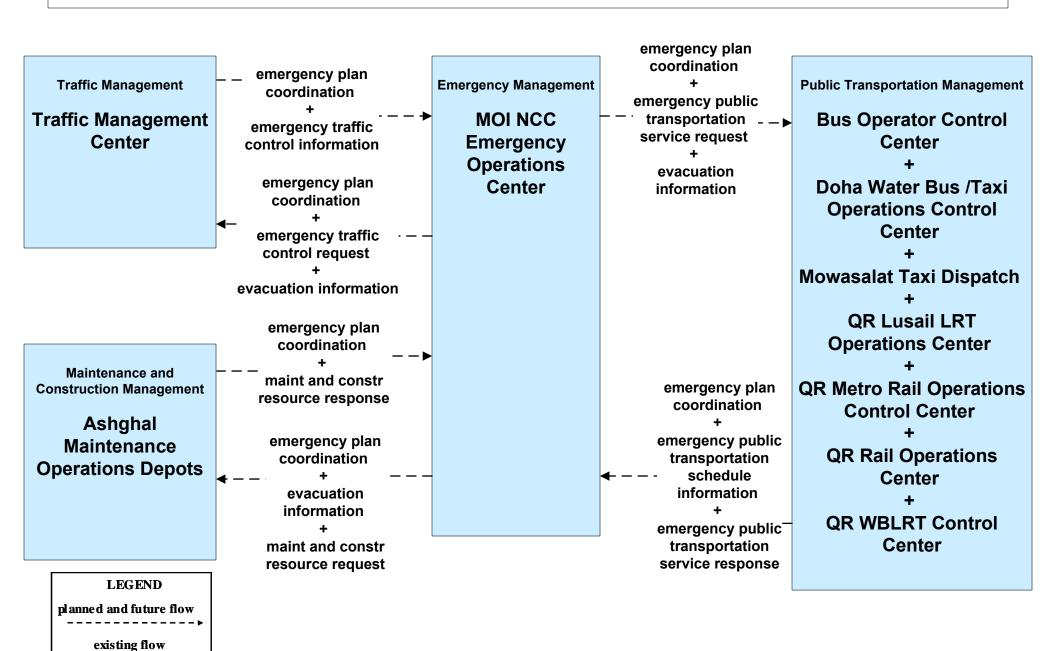


EM08 - Disaster Response



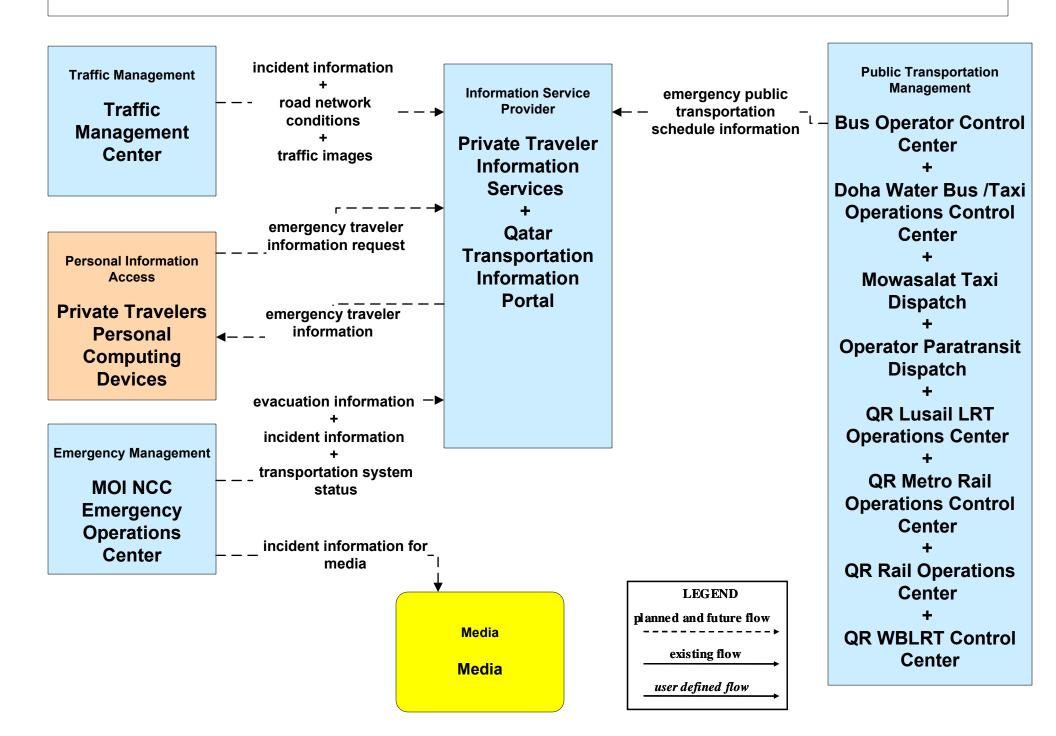
transportation system status

EM09 - Evacuation and Reentry Management

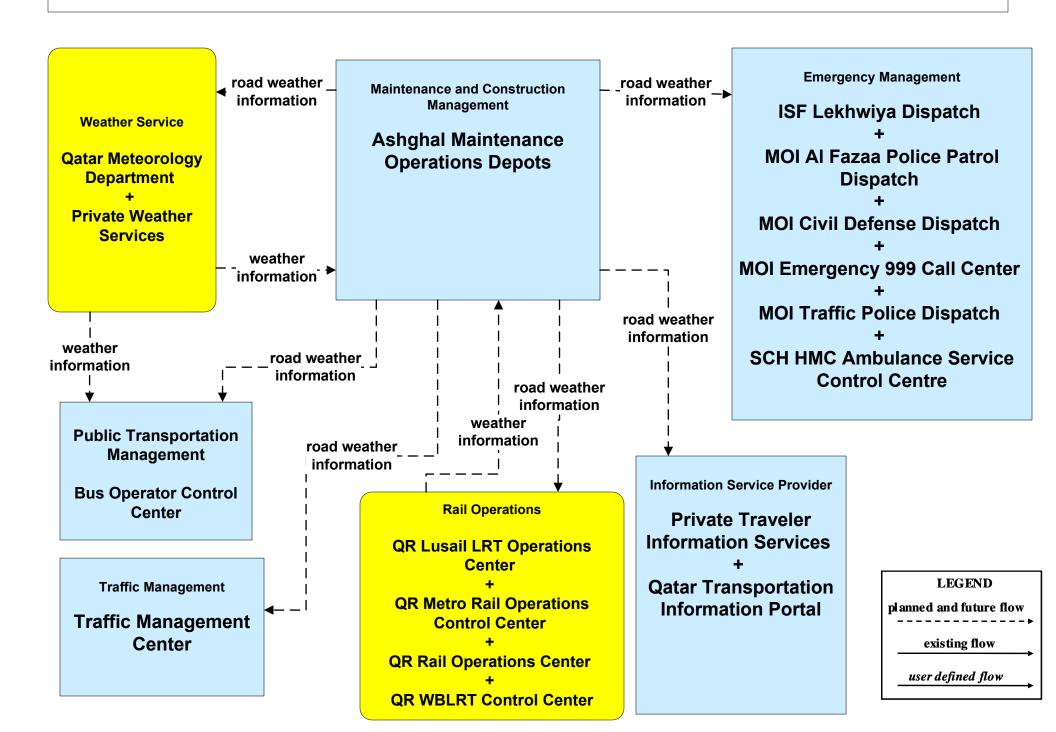


user defined flow

EM10 - Disaster Traveler Information



MC04 - Weather Information Processing and Distribution



MC10 - Maintenance and Construction Activity Coordination Restrictions, Work Plans and Feedback

