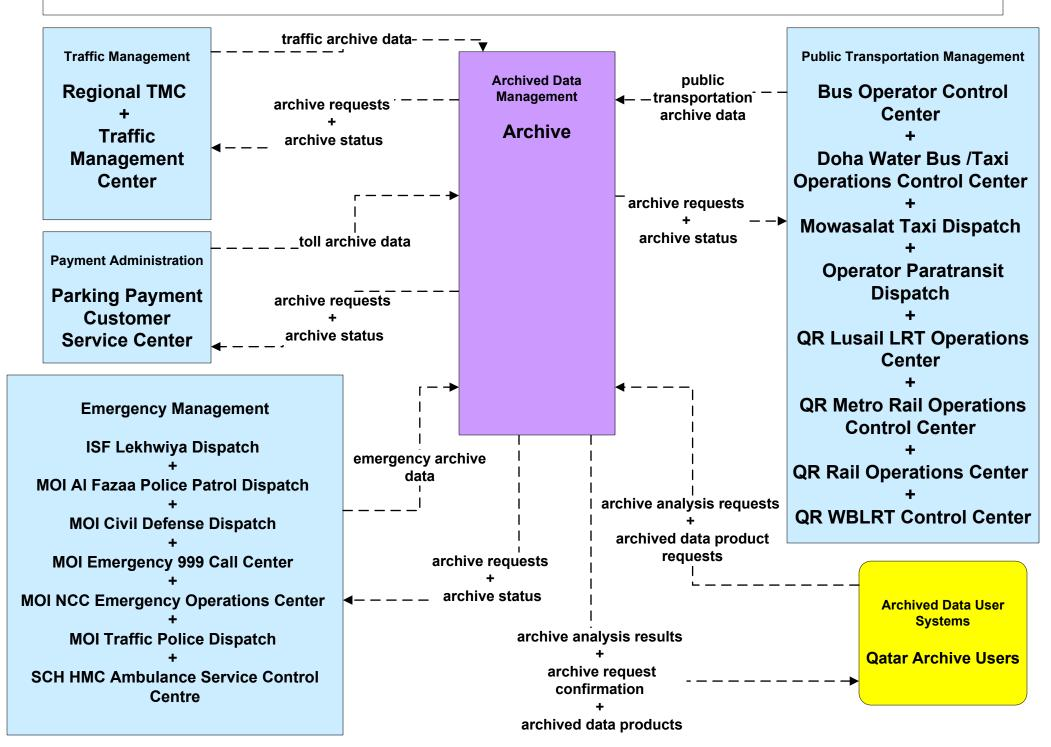
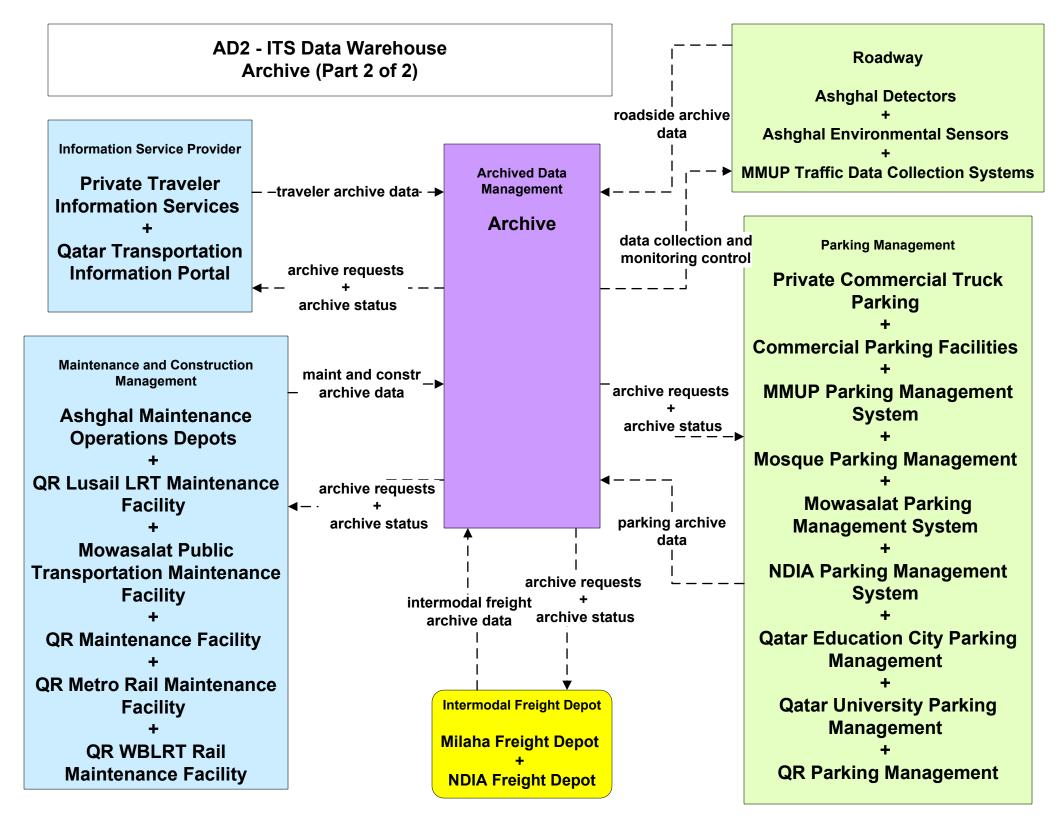
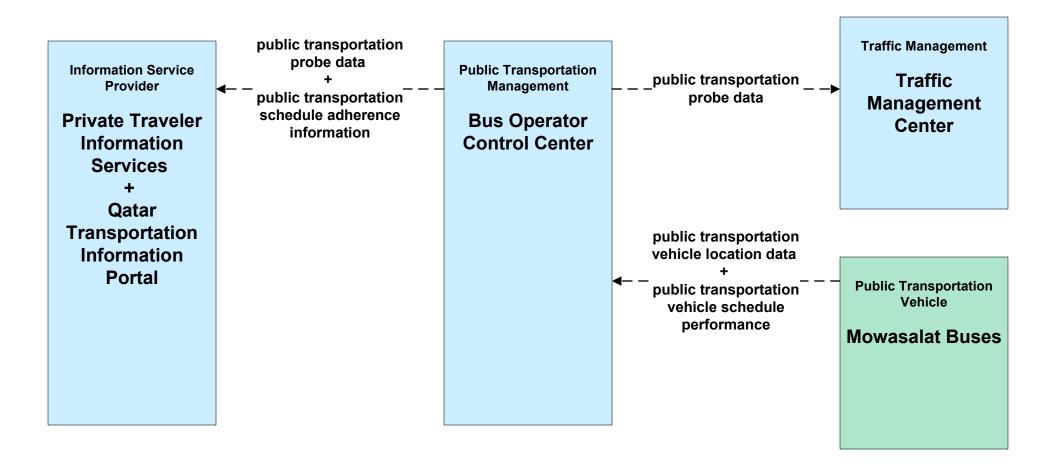
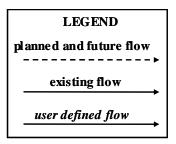
AD2 - ITS Data Warehouse Archive (Part 1 of 2)



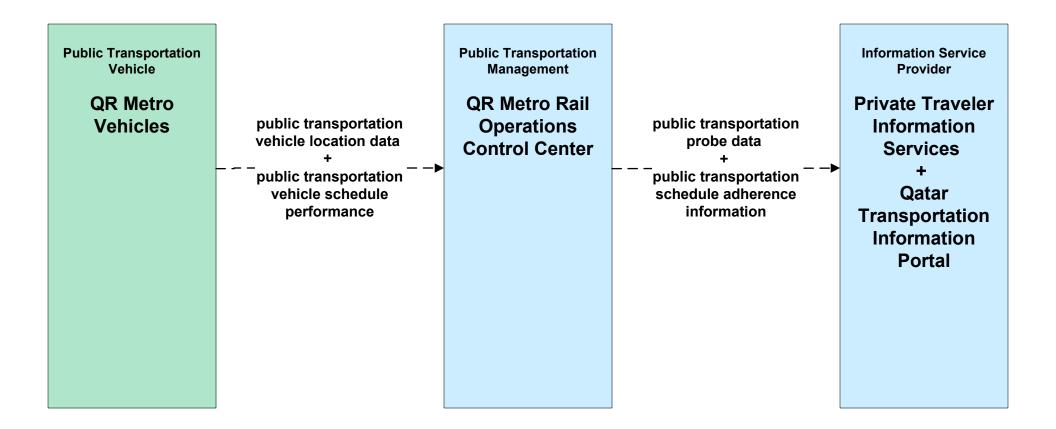


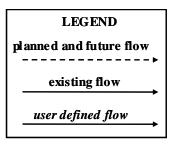
APTS01 - Public Transportation Vehicle Tracking Mowasalat Buses



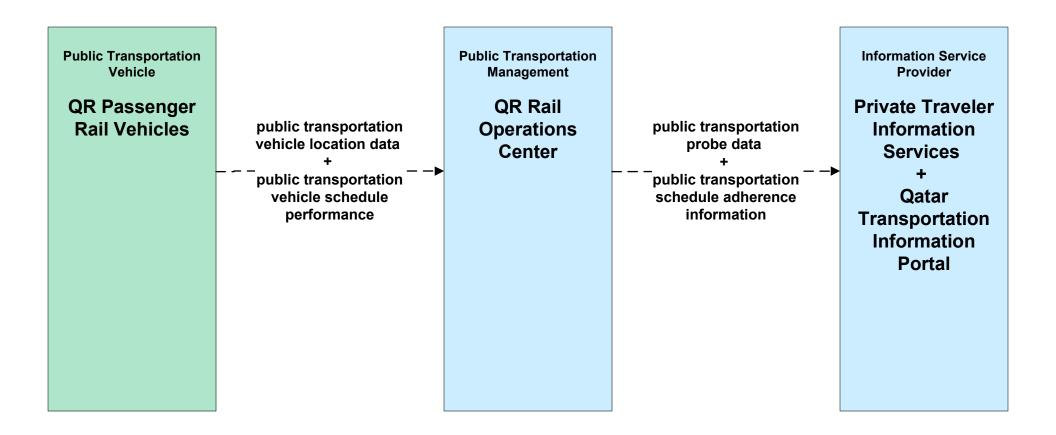


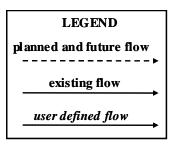
APTS01 - Public Transportation Vehicle Tracking Doha Metro



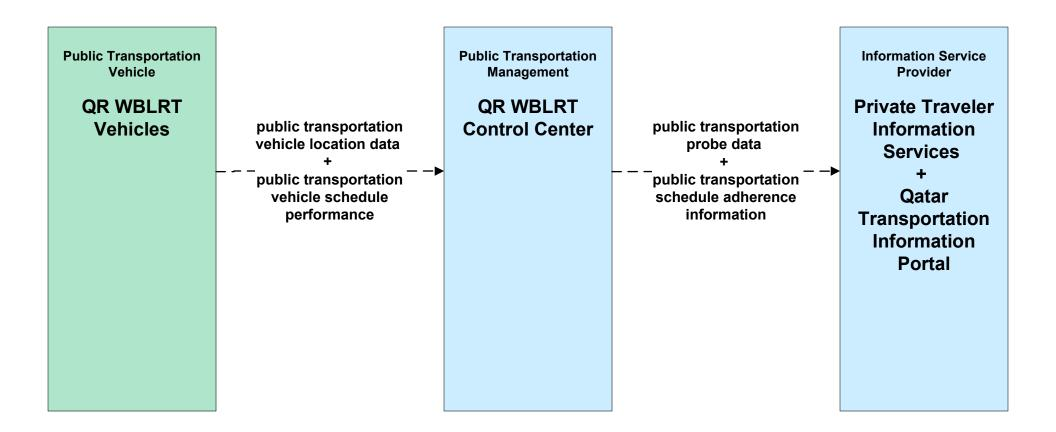


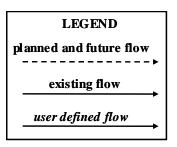
APTS01 - Public Transportation Vehicle Tracking Qatar Railways Passenger Rail



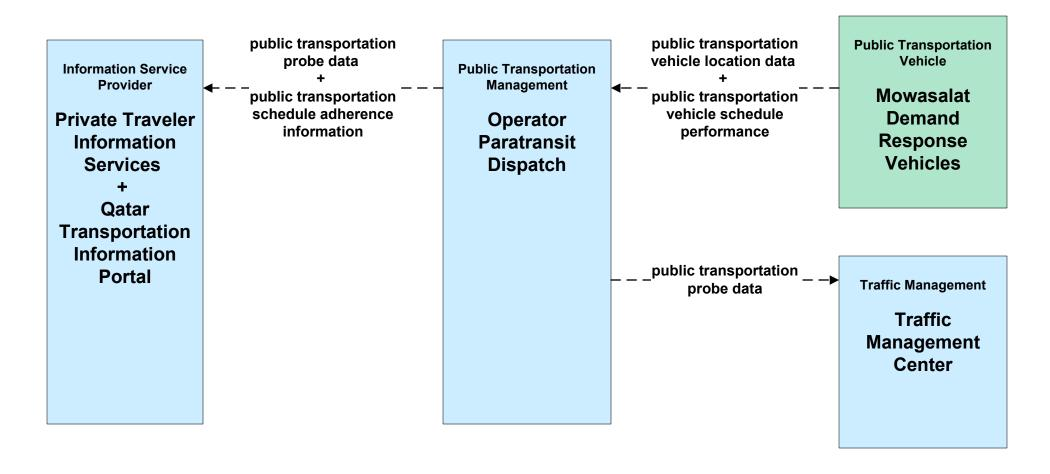



APTS01 - Public Transportation Vehicle Tracking West Bay LRT



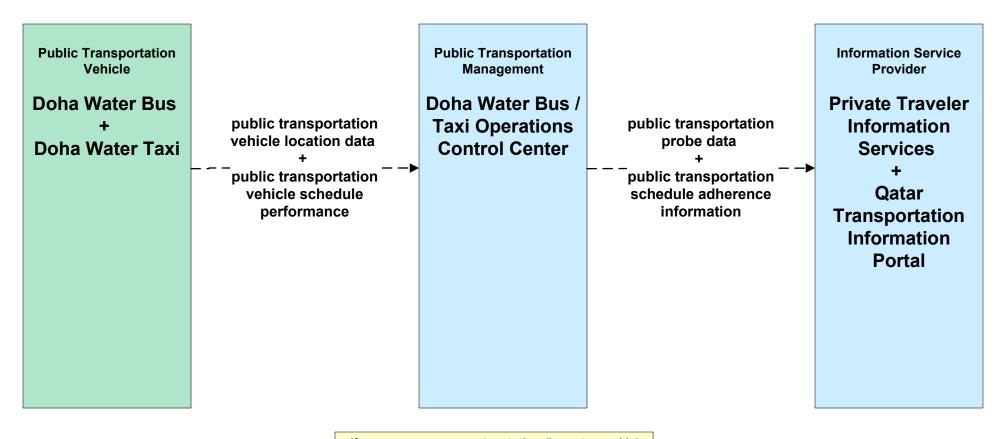


APTS01 - Public Transportation Vehicle Tracking Mowasalat Paratransit





APTS01 - Public Transportation Vehicle Tracking Doha Bay Water Bus and Taxi



LEGEND

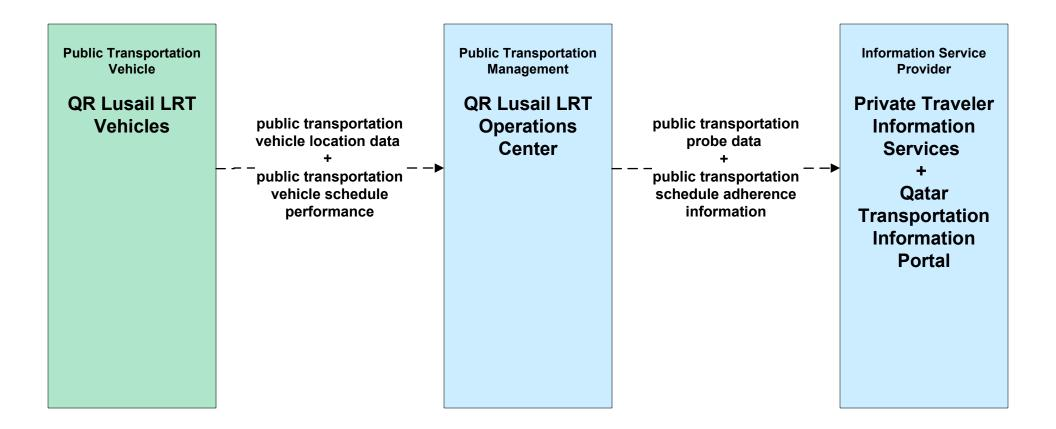
planned and future flow

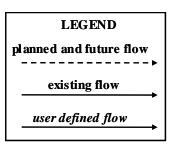
existing flow

user defined flow

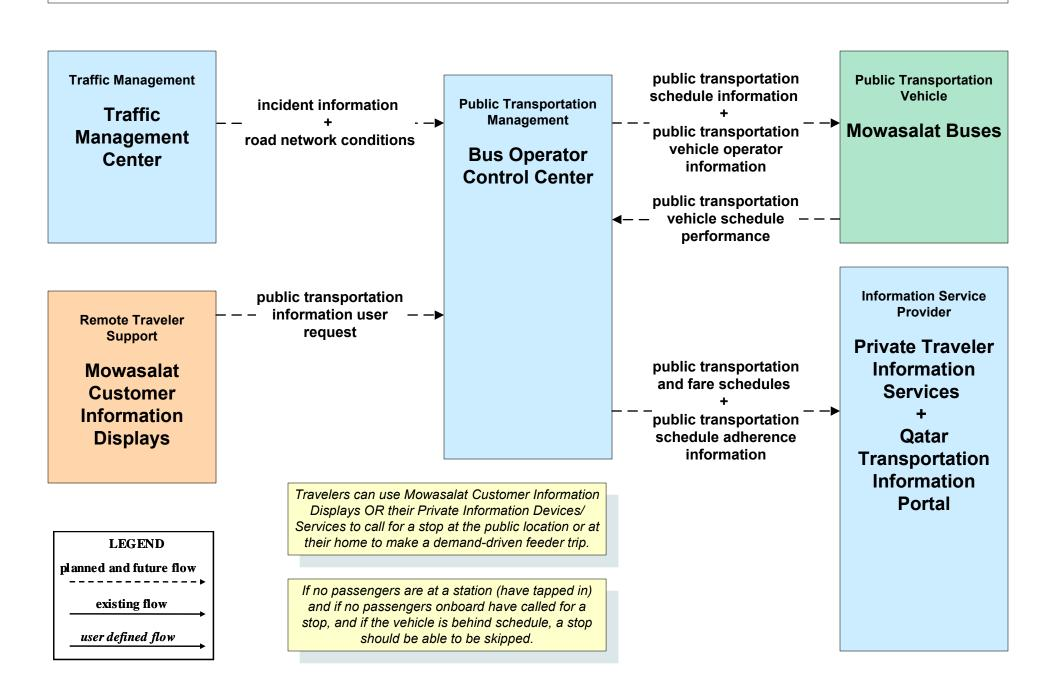
If no passengers are at a station (have tapped in) and if no passengers onboard have called for a stop, and if the vehicle is behind schedule, a stop should be able to be skipped.

APTS01 - Public Transportation Vehicle Tracking Lusail LRT

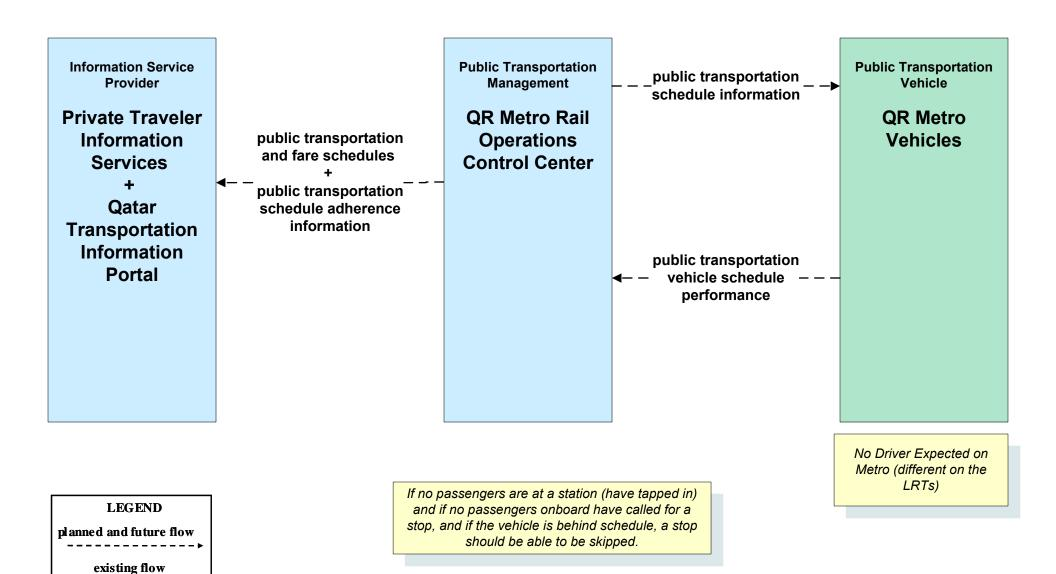




APTS02 - Public Transportation Fixed-Route Operations Mowasalat Bus

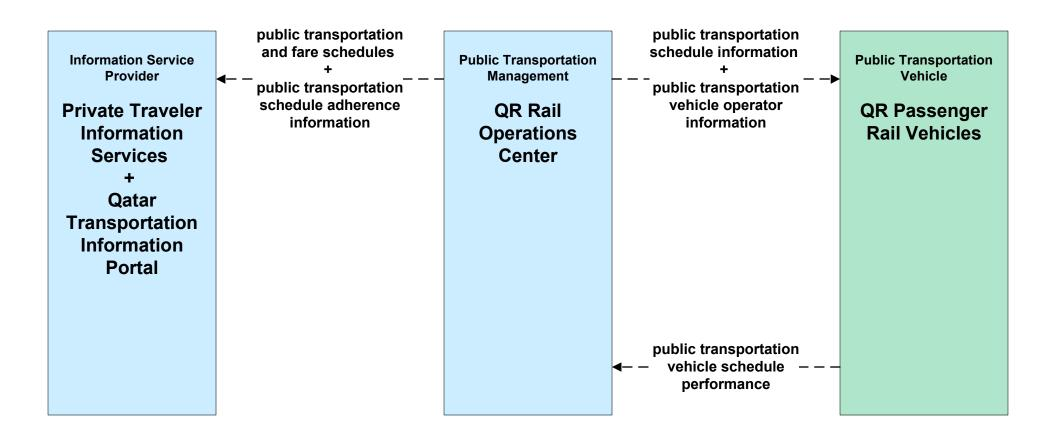


APTS02 - Public Transportation Fixed-Route Operations QR Metro Rail Operations Control Center



user defined flow

APTS02 - Public Transportation Fixed-Route Operations Qatar Passenger Rail



LEGEND

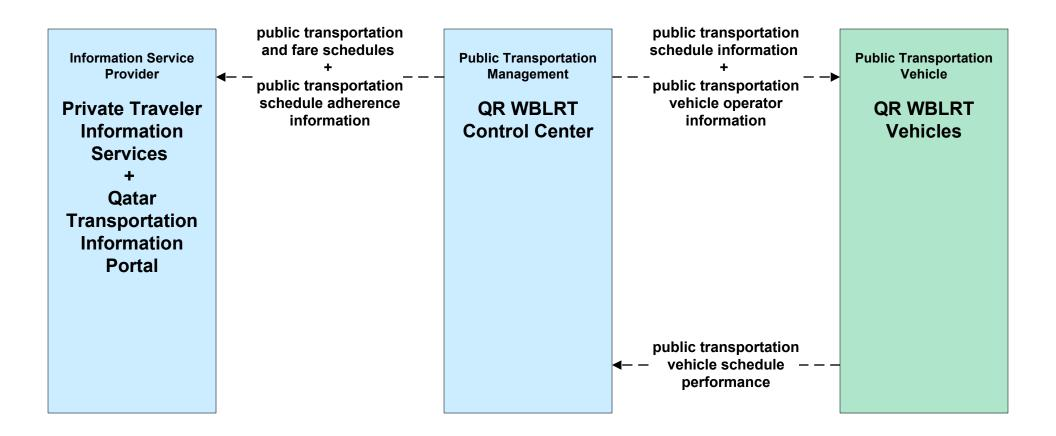
planned and future flow

existing flow

user defined flow

If no passengers are at a station (have tapped in) and if no passengers onboard have called for a stop, and if the vehicle is behind schedule, a stop should be able to be skipped.

APTS02 - Public Transportation Fixed-Route Operations WBLRT



LEGEND

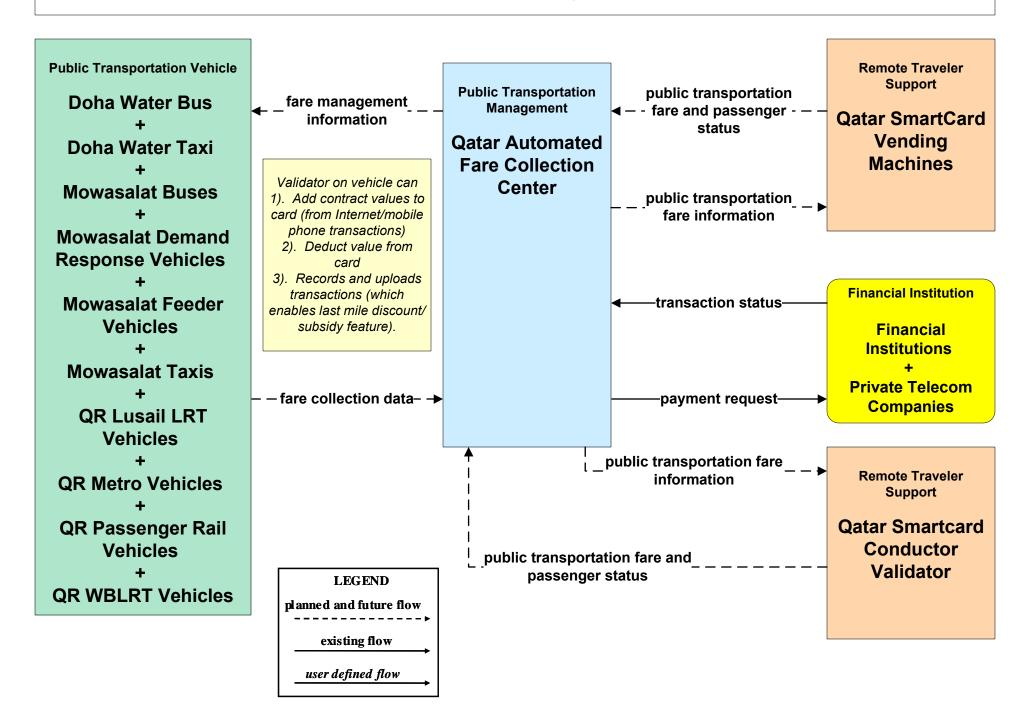
planned and future flow

existing flow

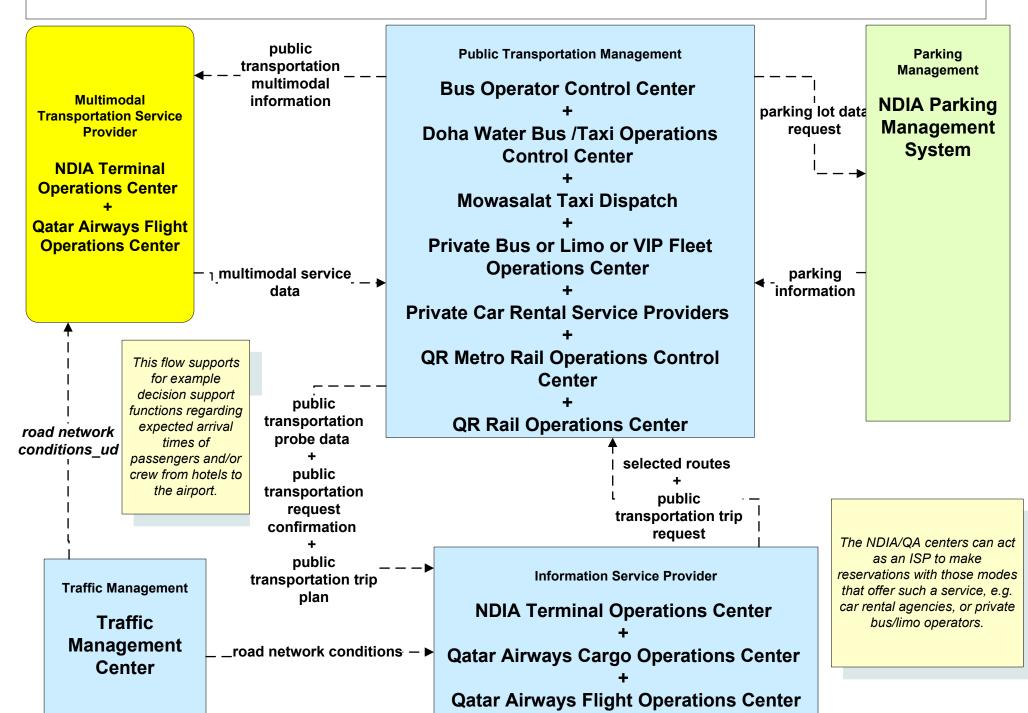
user defined flow

If no passengers are at a station (have tapped in) and if no passengers onboard have called for a stop, and if the vehicle is behind schedule, a stop should be able to be skipped.

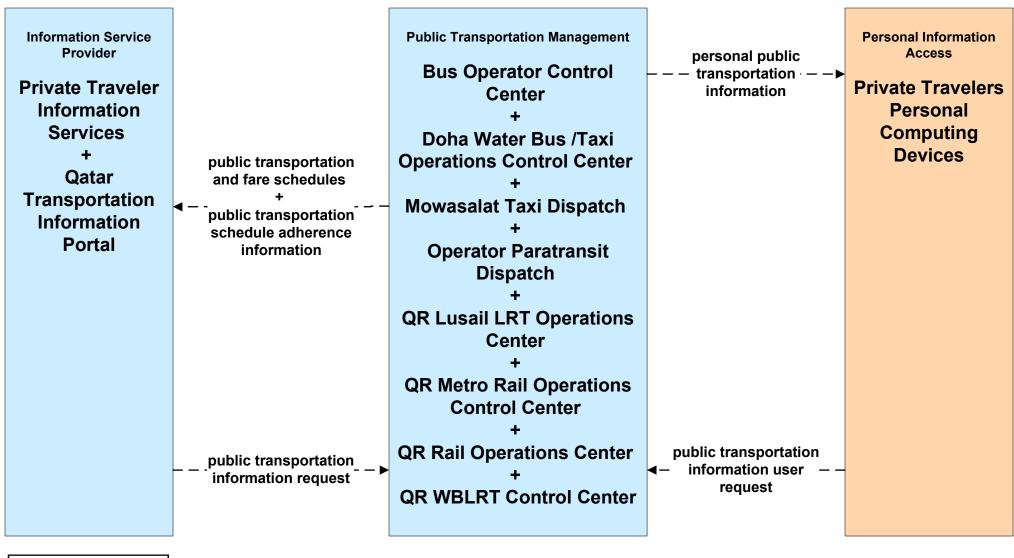
APTS04 - Public Transportation Passenger and Fare Payment Qatar SmartCard System

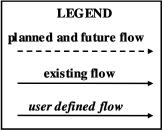


APTS07 - Multimodal Coordination NDIA

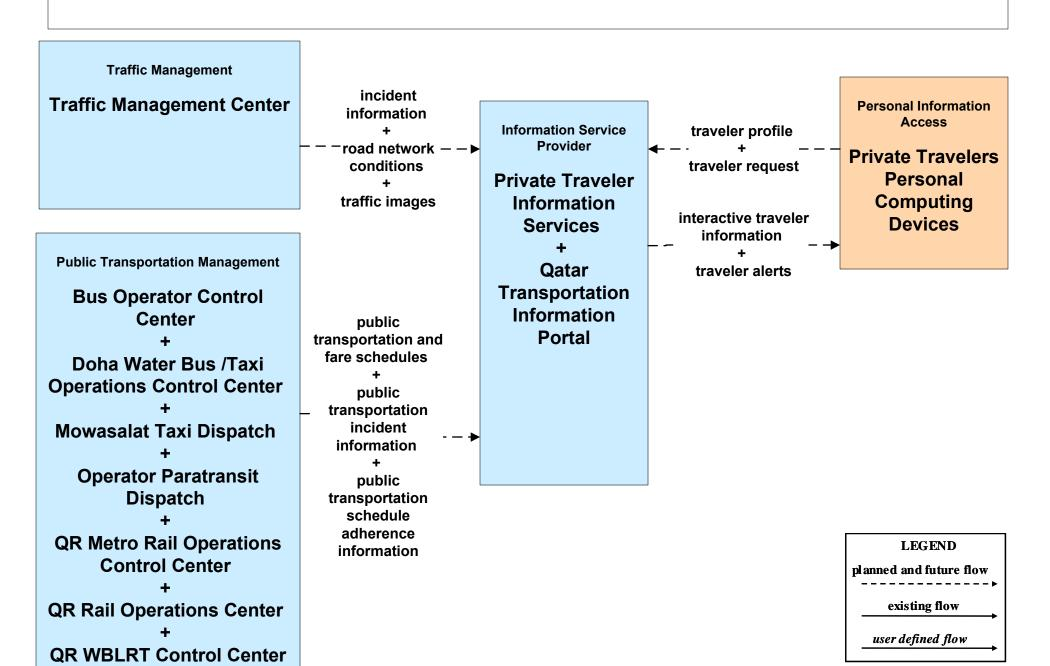


APTS08 - Public Transportation Traveler Information Private Traveler Information

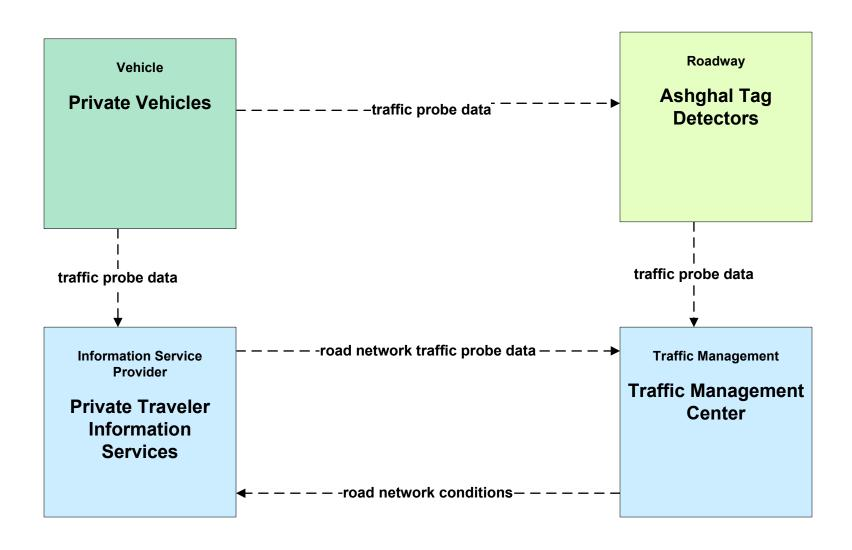


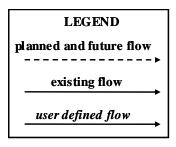


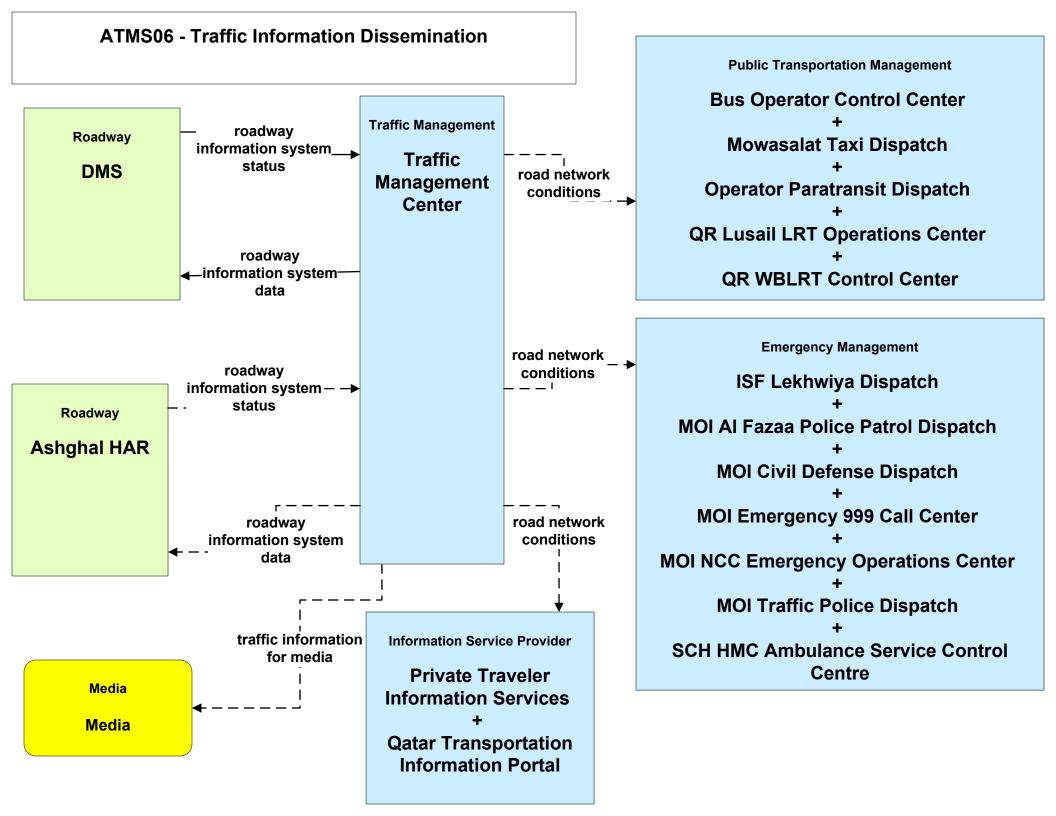
ATIS02 - Interactive Traveler Information



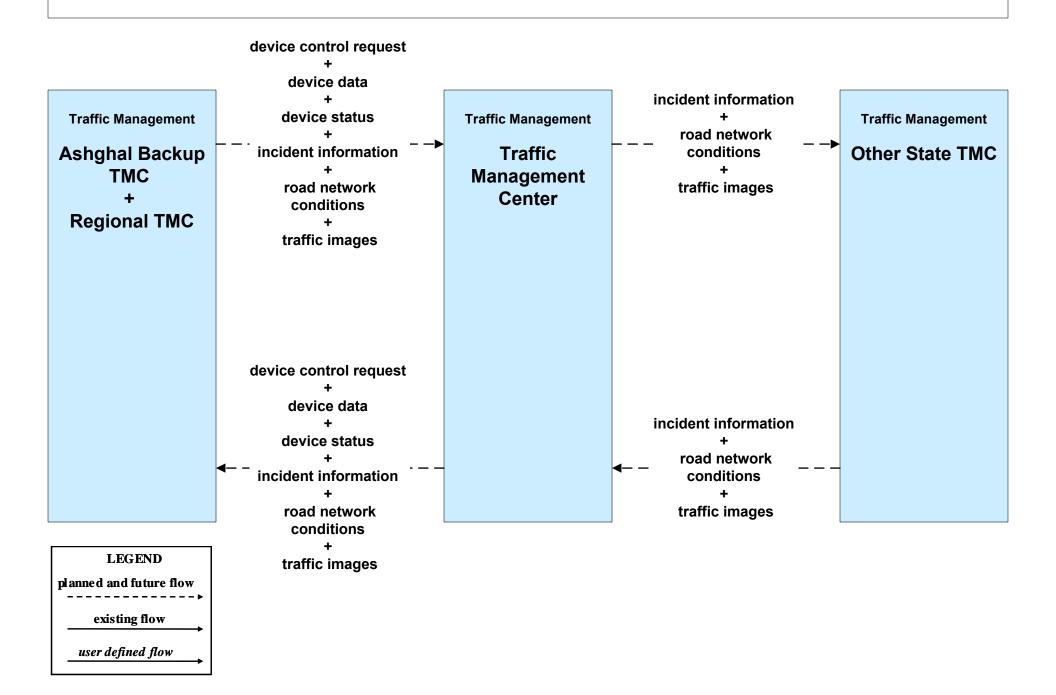
ATMS02 - Probe Surveillance



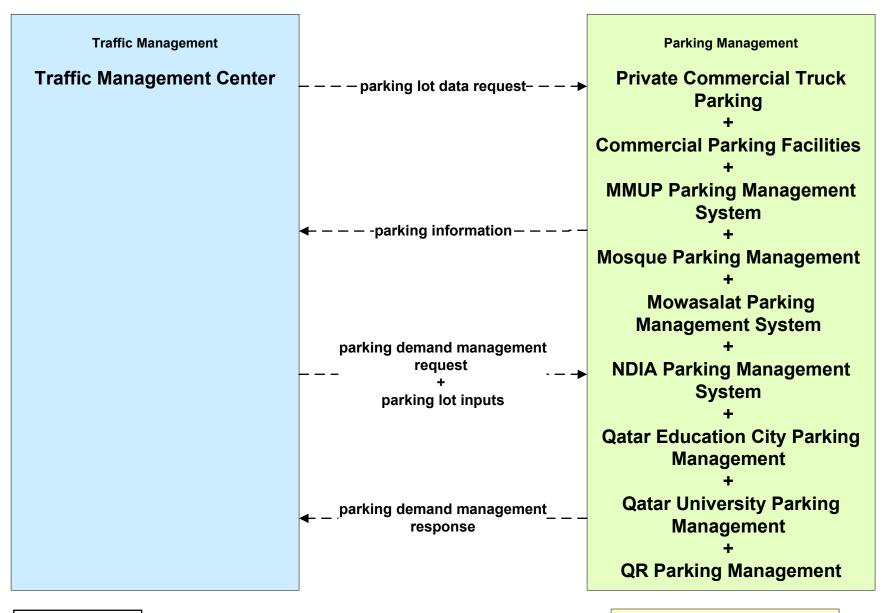




ATMS07 - Regional Traffic Control



ATMS09 - Traffic Forecast and Demand Management Parking Management Systems for Special Events



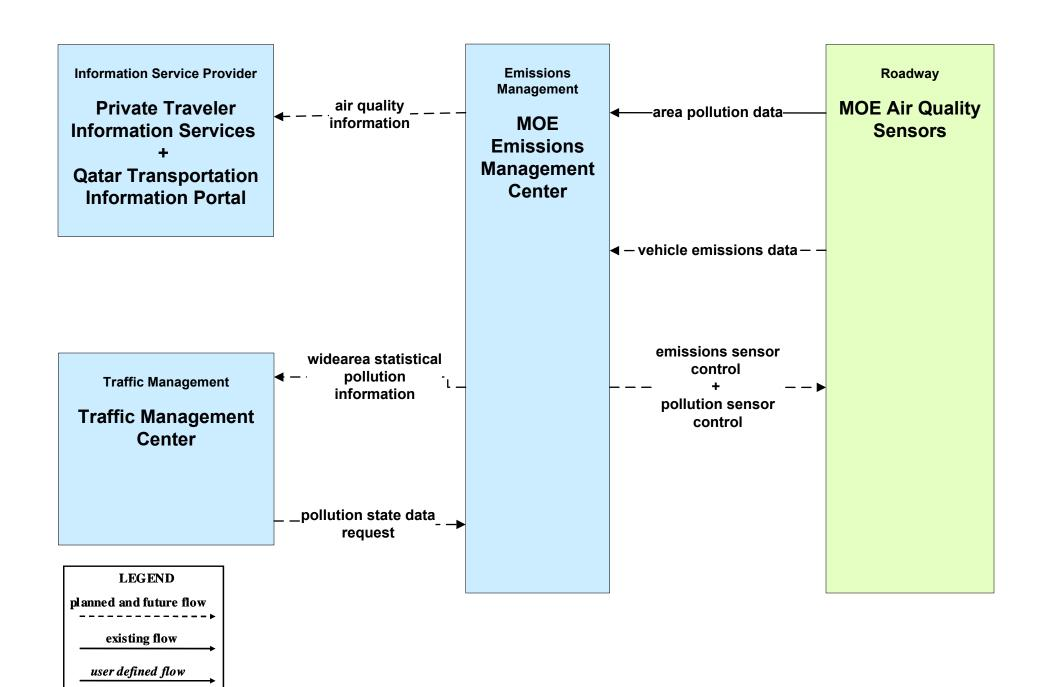
LEGEND
planned and future flow

existing flow

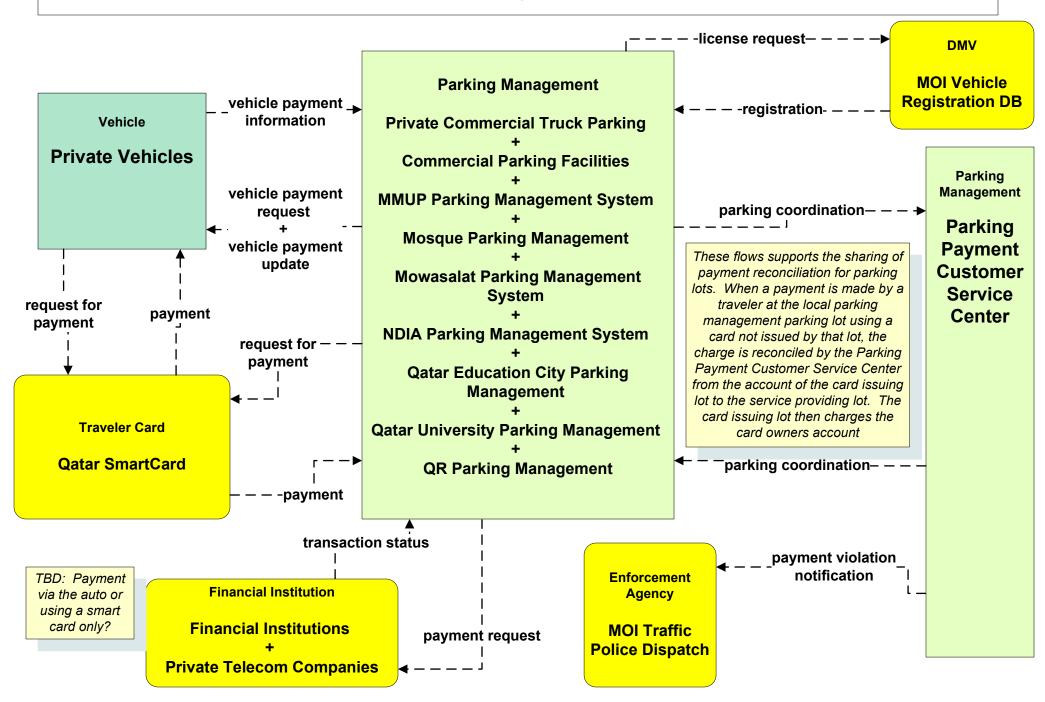
user defined flow

Will Ashghal include: Lusail Parking or Ashghal (TBD?) Park and Ride parking?

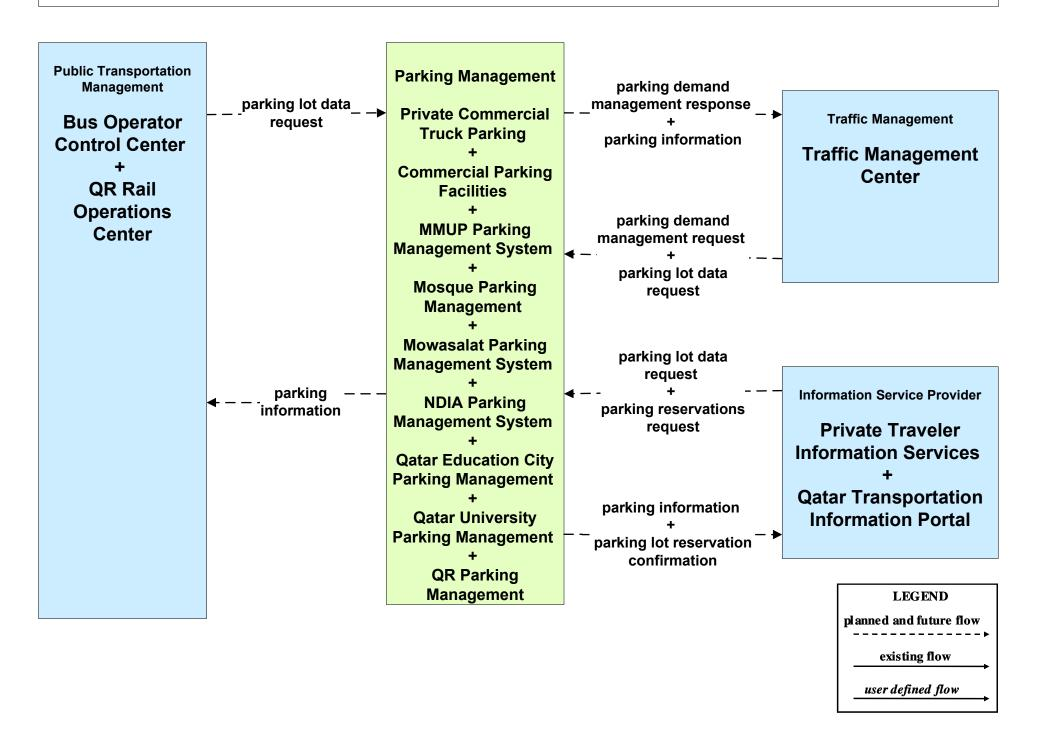
ATMS11 - Emissions Monitoring and Management Ministry of Environment



ATMS16 - Parking Facility Management Ashghal



ATMS17 - Regional Parking Management



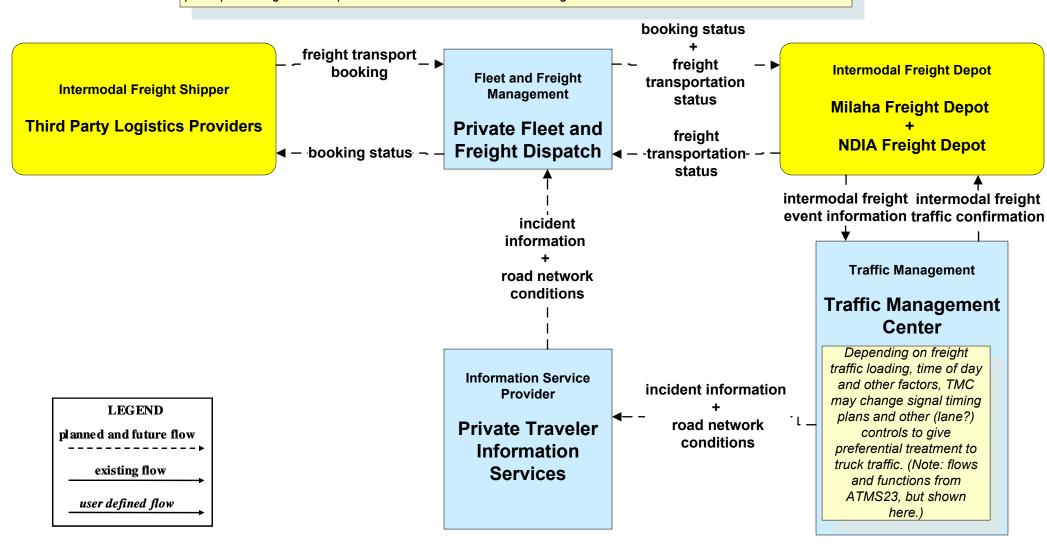
CVO13 - Freight Assignment Tracking Logistics

freight transportation status (CVO02):

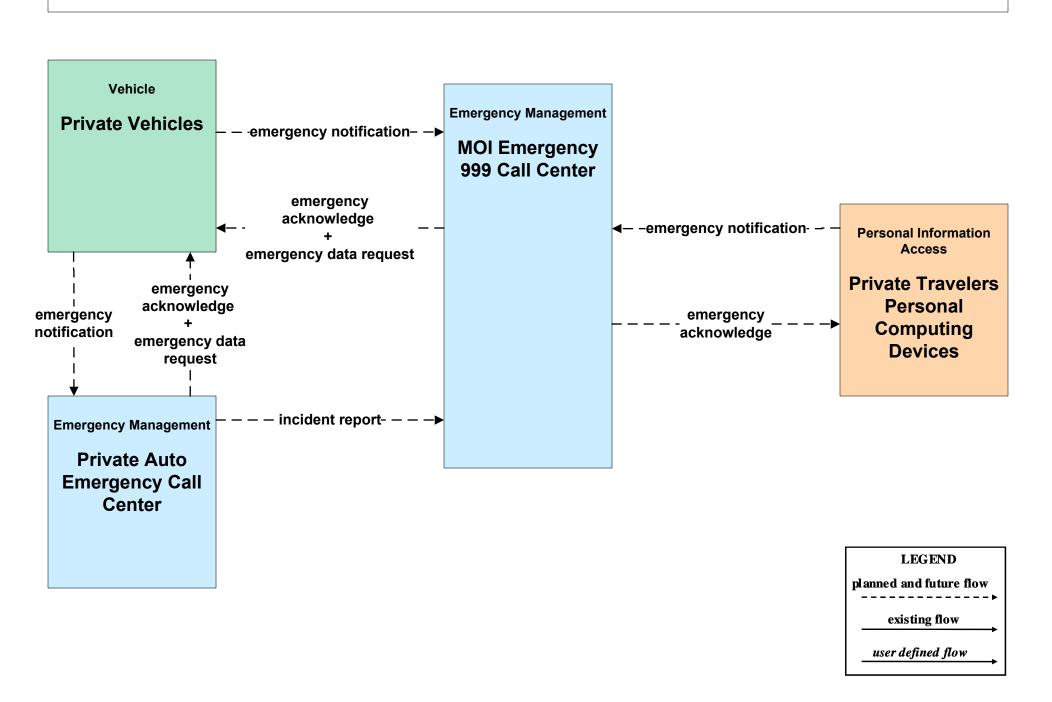
A time-stamped status of a freight shipment as it passes through the supply chain from manufacturer through arrival at its final destination; including cargo movement logs, routing information, and cargo ID's.

booking status (CVO13):

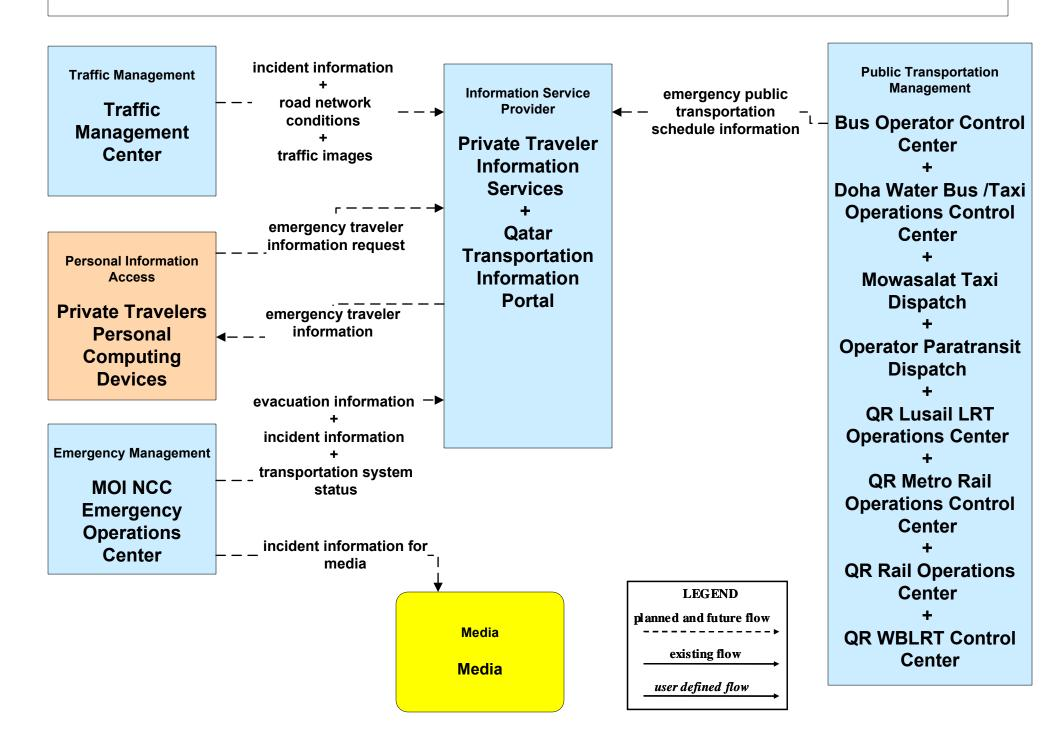
Status of the freight transport booking that includes the identities of the Commercial Vehicle and driver who will pick-up the freight or a request for more information from the originator.



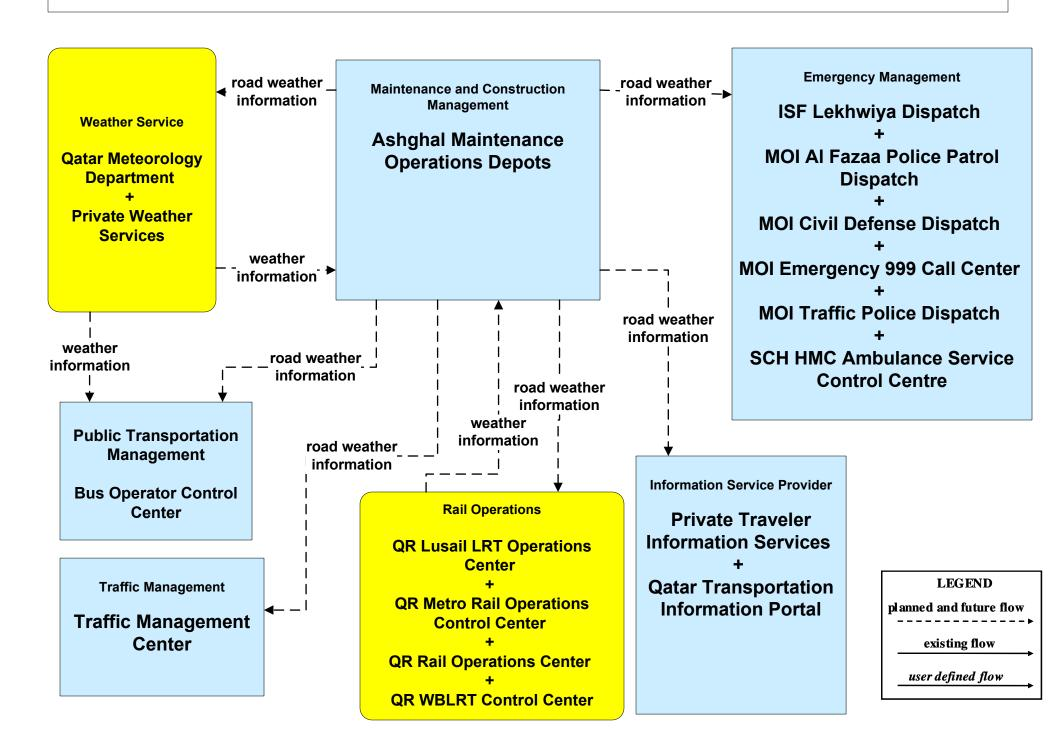
EM03 - Mayday Support MOI Emergency 999 Call Center



EM10 - Disaster Traveler Information



MC04 - Weather Information Processing and Distribution



MC10 - Maintenance and Construction Activity Coordination Restrictions, Work Plans and Feedback

