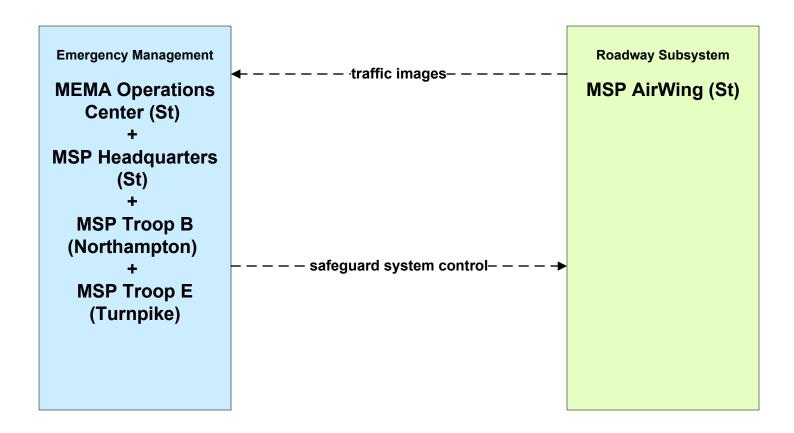
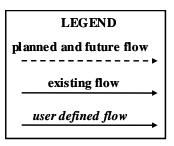
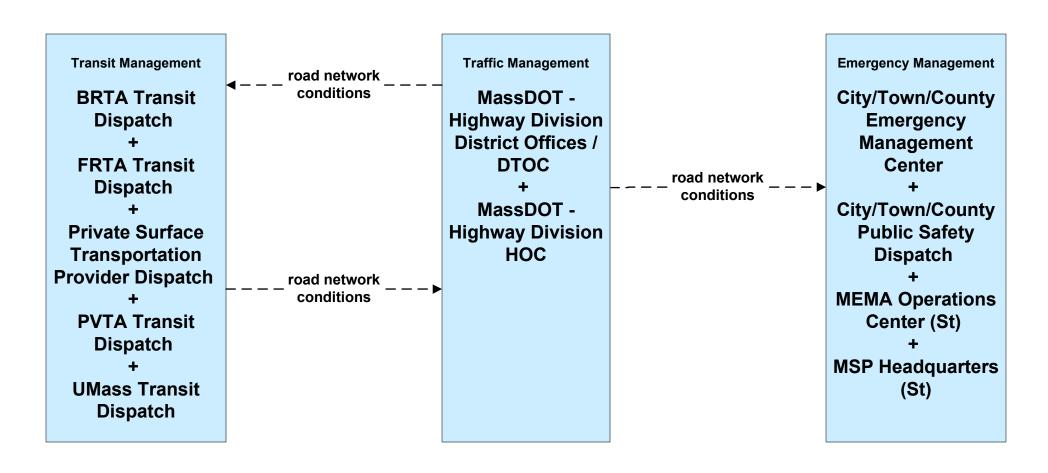
### ATMS01 - Network Surveillance MSP





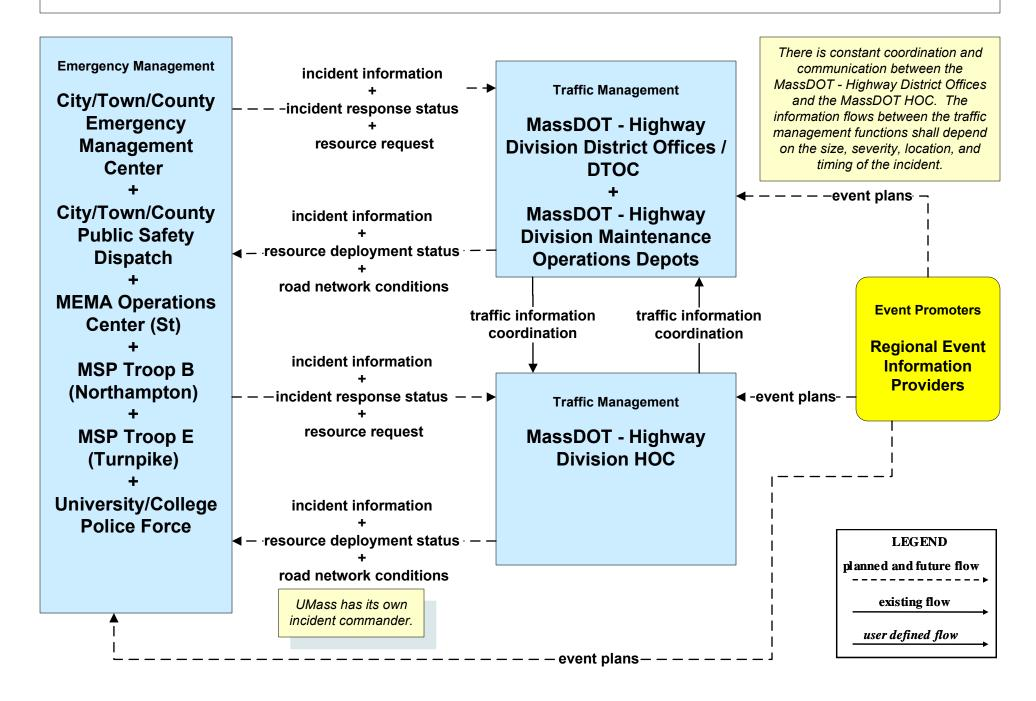
#### ATMS06 - Traffic Information Dissemination MassDOT - Highway Division (2 of 2)



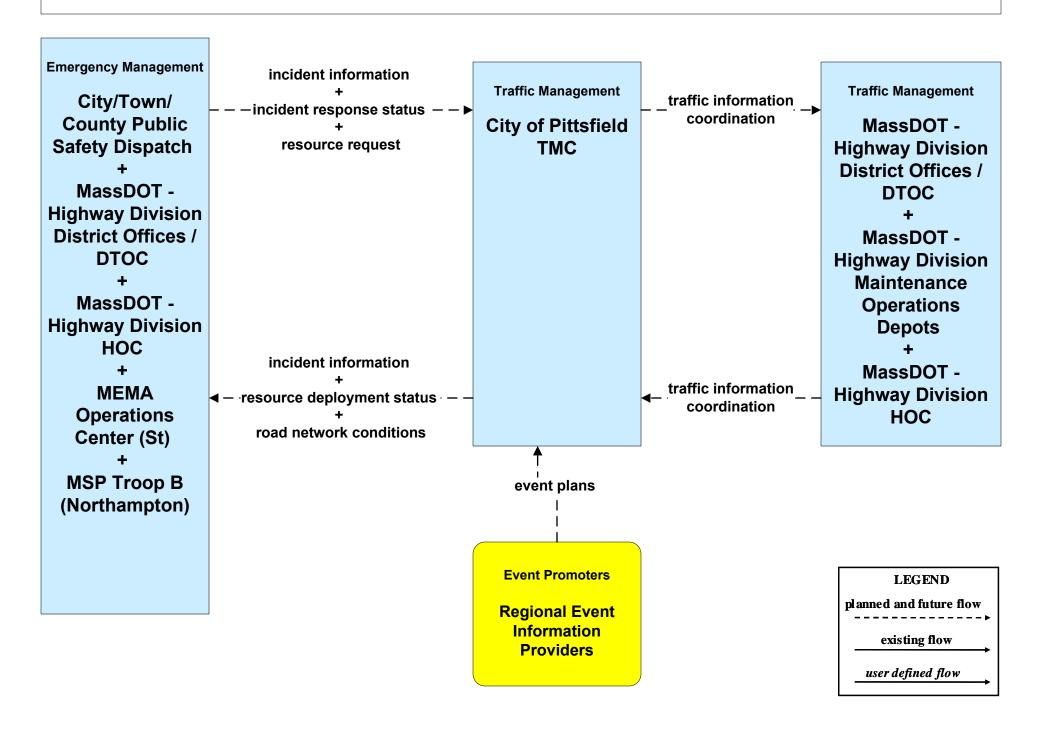
LEGEND
planned and future flow
existing flow
user defined flow

MassDOT HOC shall provide information dissemination services in the event the MassDOT - Highway Division District Offices are closed or there is an outstanding emergency where it is deemed necessary to do so.

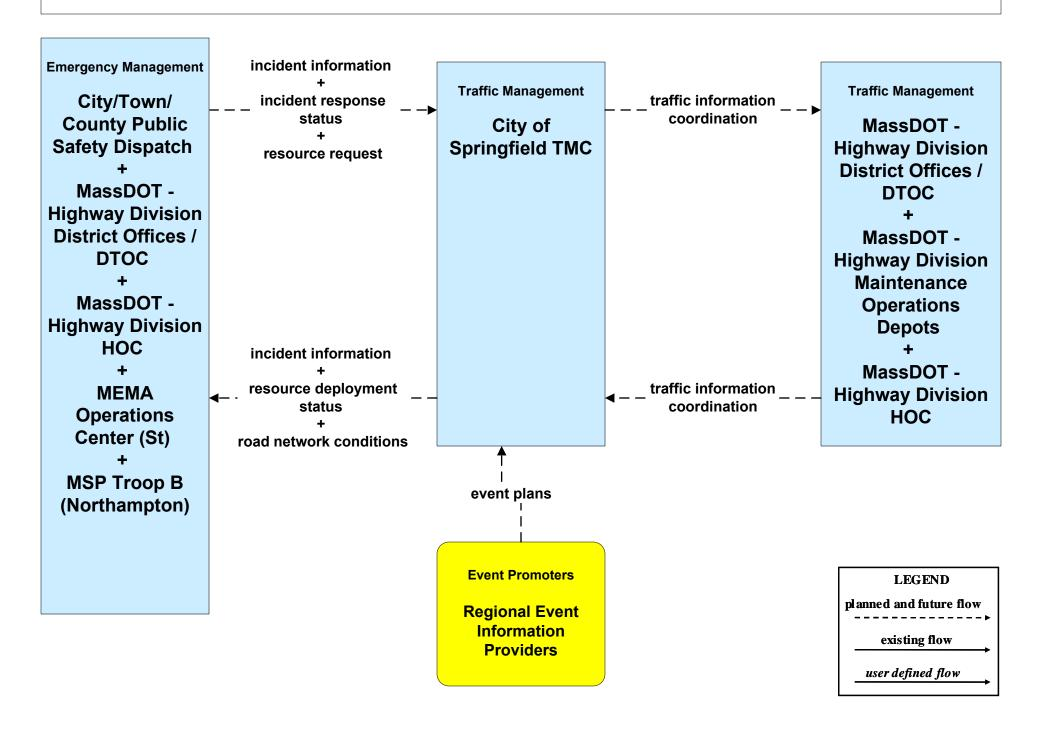
# ATMS08 - Incident Management MassDOT - Highway Division (TM to EM)



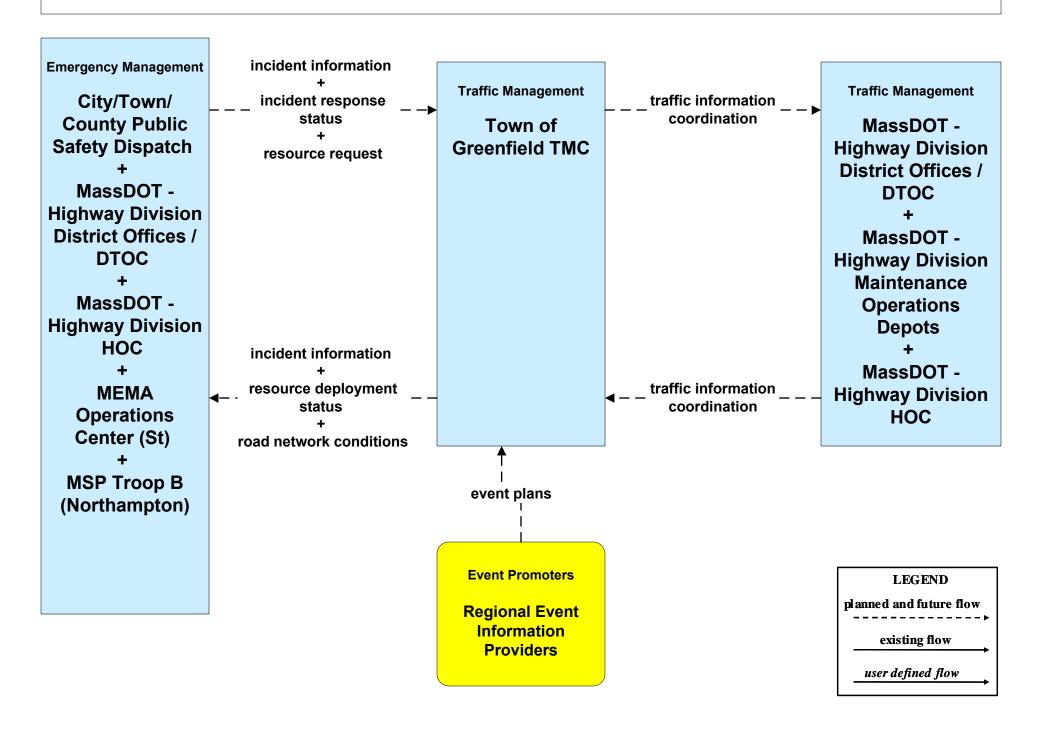
# ATMS08 - Incident Management City of Pittsfield (TM to EM)



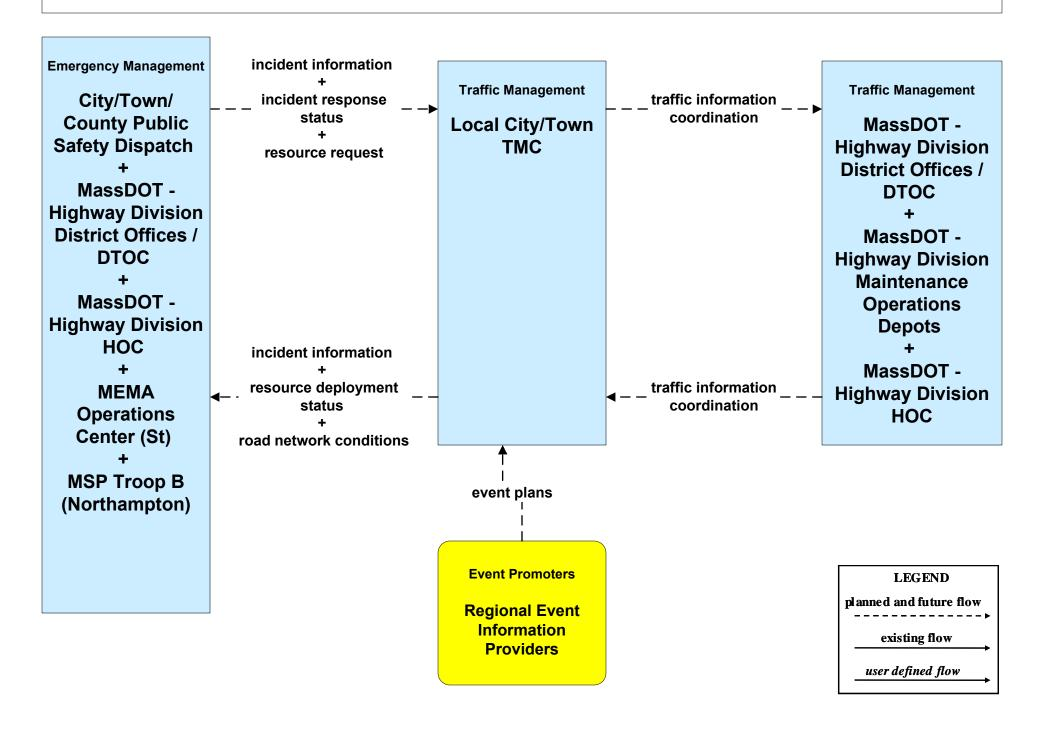
## ATMS08 - Incident Management City of Springfield (TM to EM)



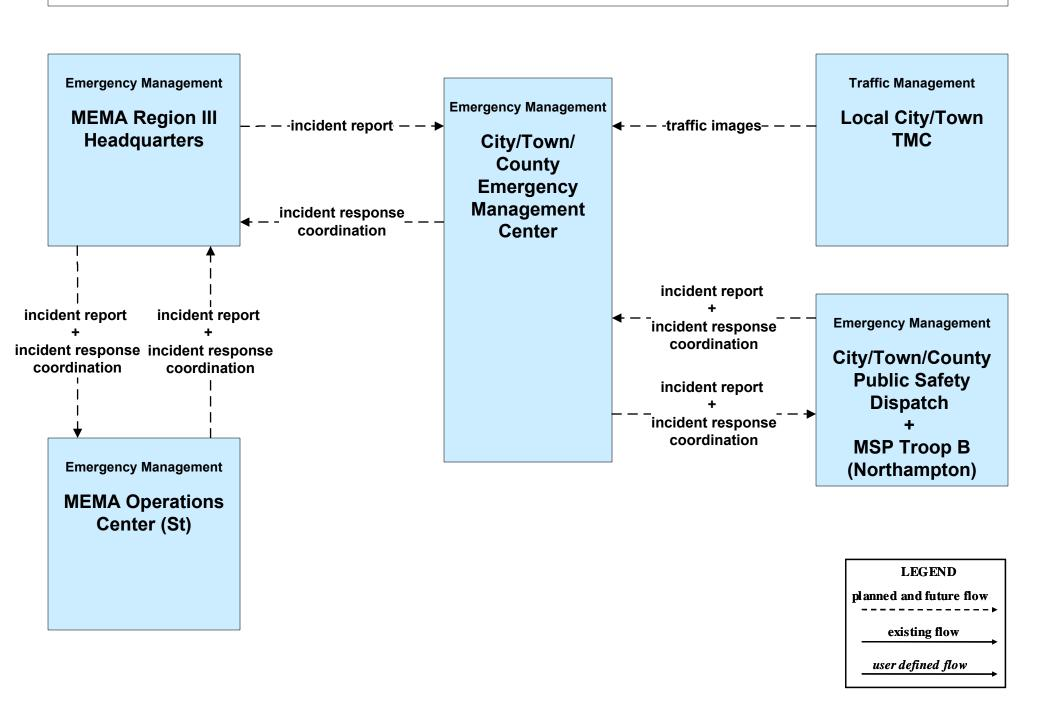
## ATMS08 - Incident Management Town of Greenfield (TM to EM)



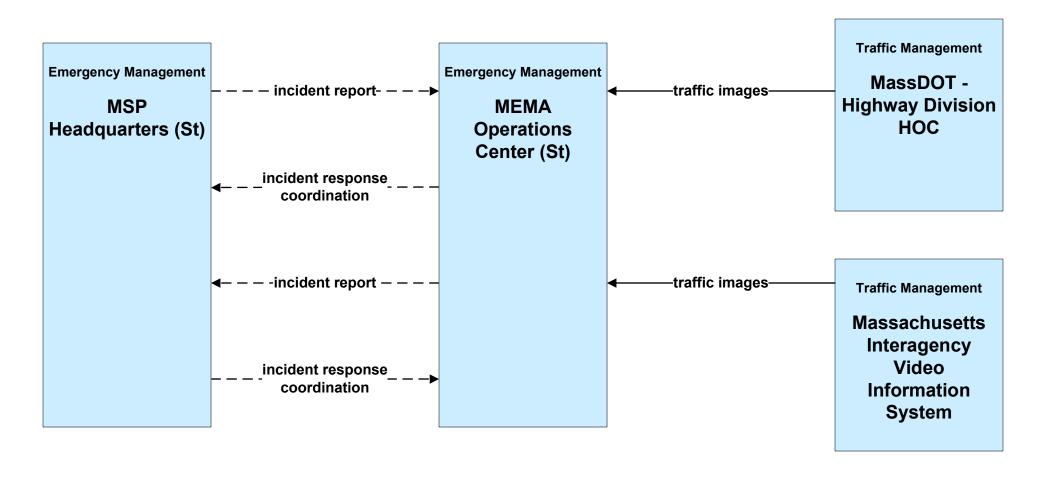
# ATMS08 - Incident Management Local City/Town (TM to EM)

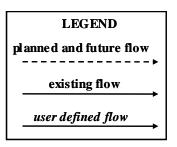


#### EM01 - Emergency Response Coordination Local City/Town/County

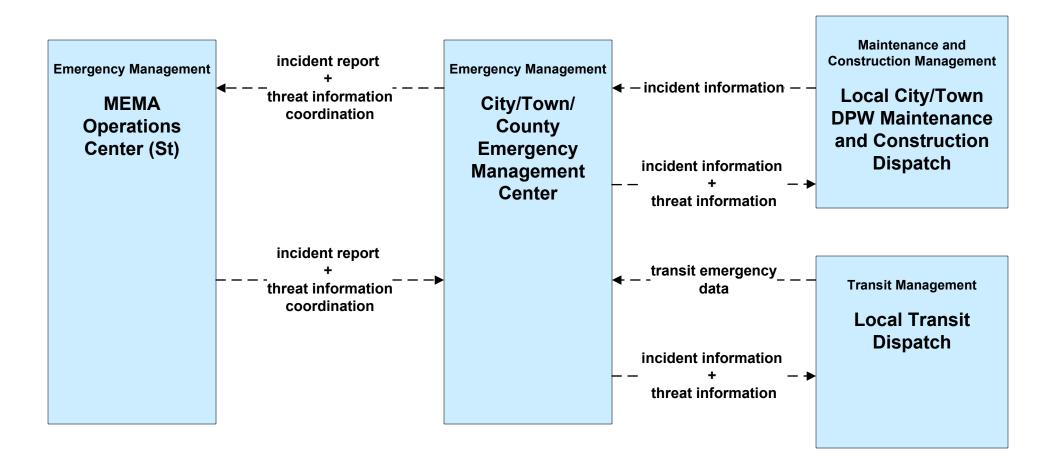


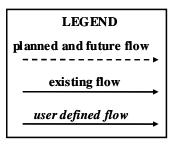
### EM01 - Emergency Response Coordination MEMA



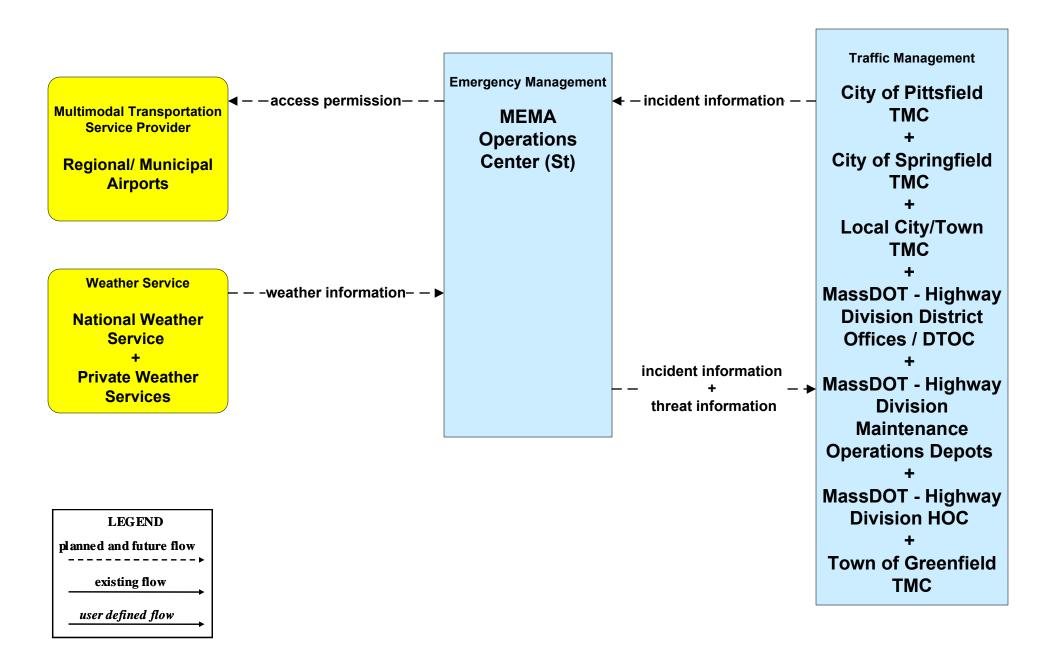


# EM07 - Early Warning System City/Town/County

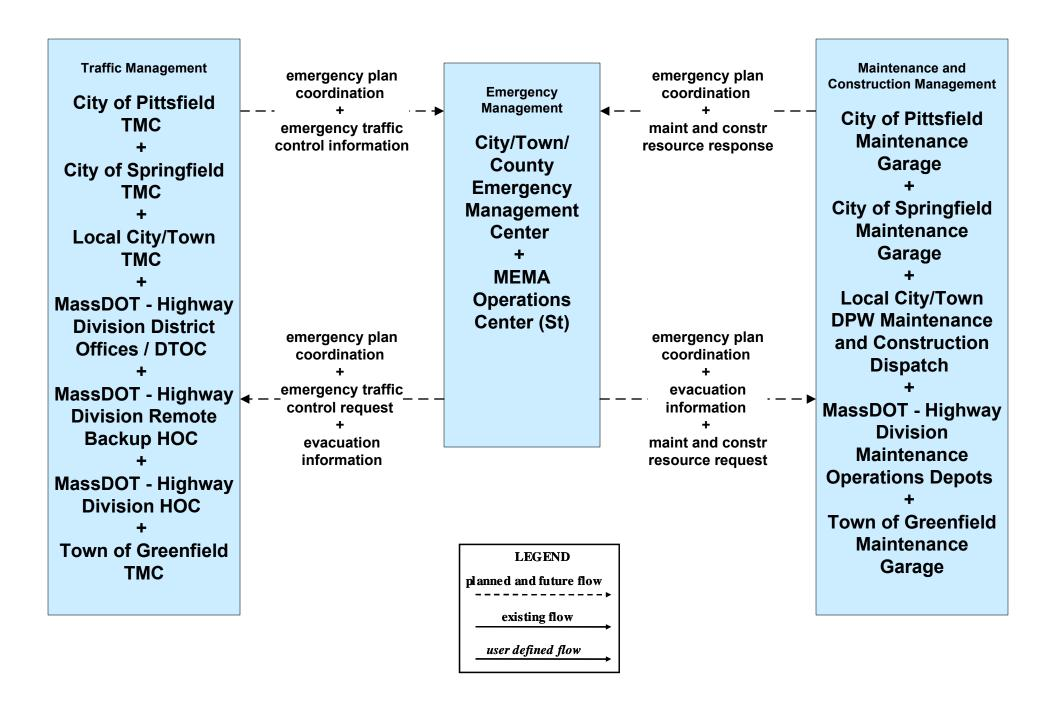




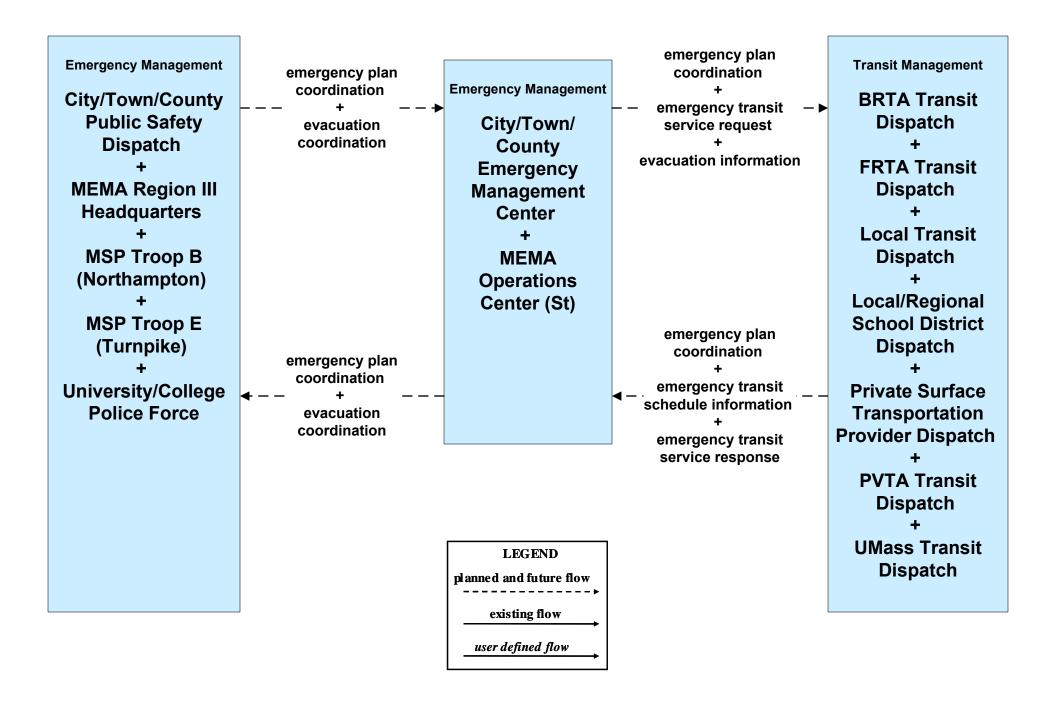
### EM07 - Early Warning System MEMA



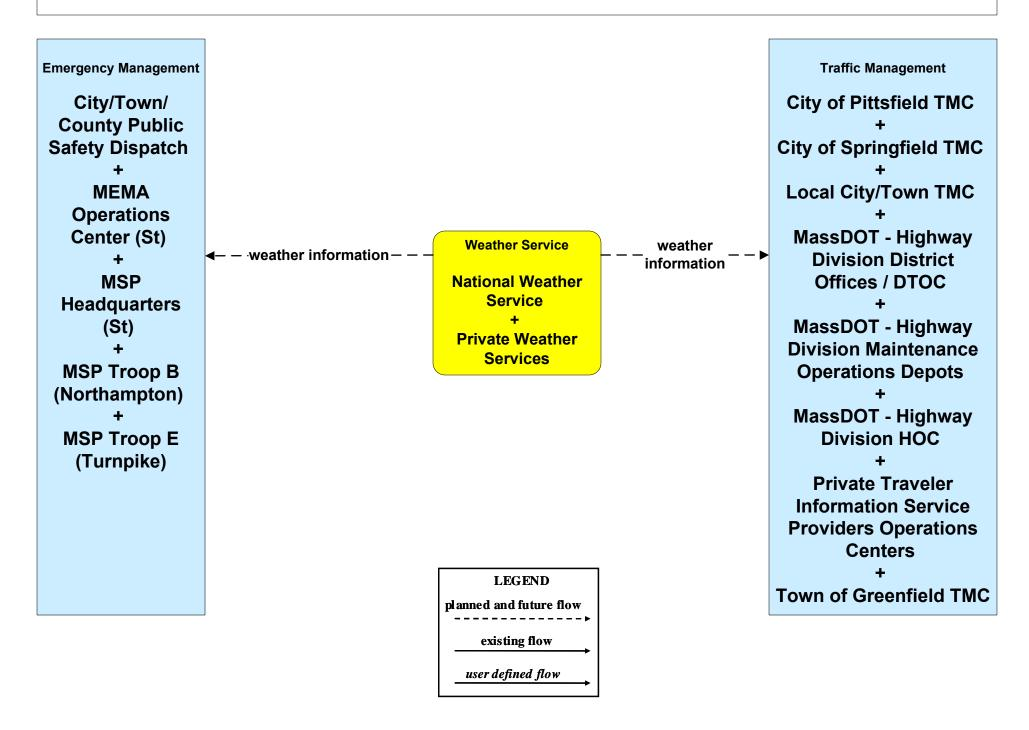
# EM09 - Evacuation and Reentry Management MEMA (1 of 2) (EM to TM, EM to MCM)



# EM09 - Evacuation and Reentry Management MEMA (2 of 2) (EM to EM, EM to TRMS)



# MC04 - Weather Information Processing and Distribution Weather Services (2 of 2)



#### MC04 - Weather Information Processing and Distribution MassDOT - Highway Division (1 of 2)

