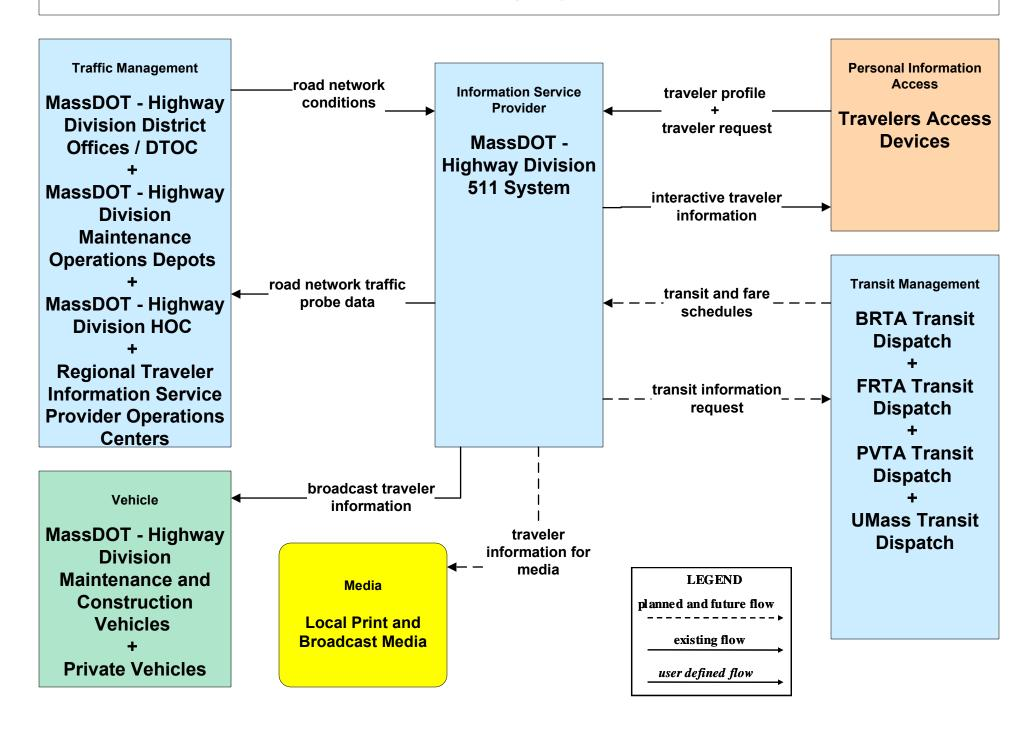
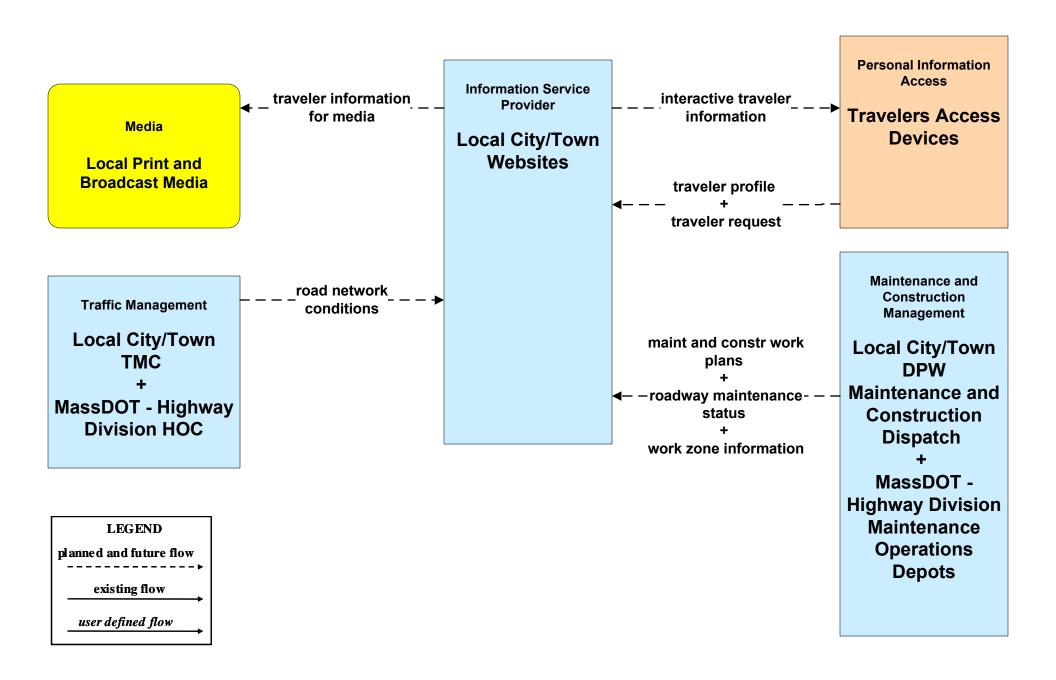
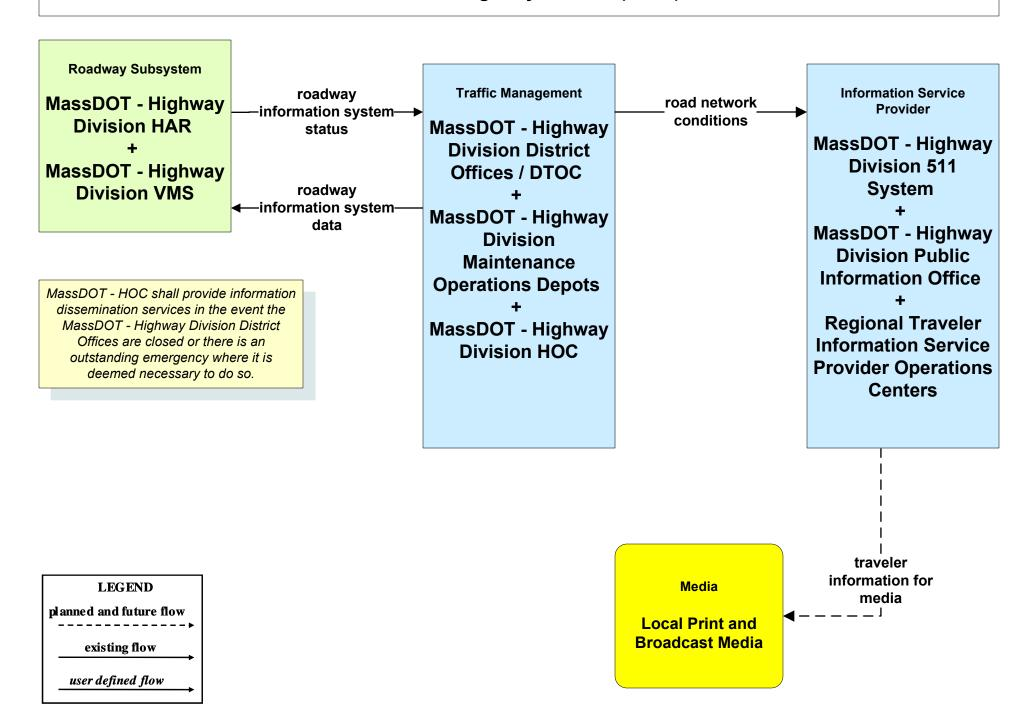
ATIS02 - Interactive Traveler Information MassDOT - Highway Division



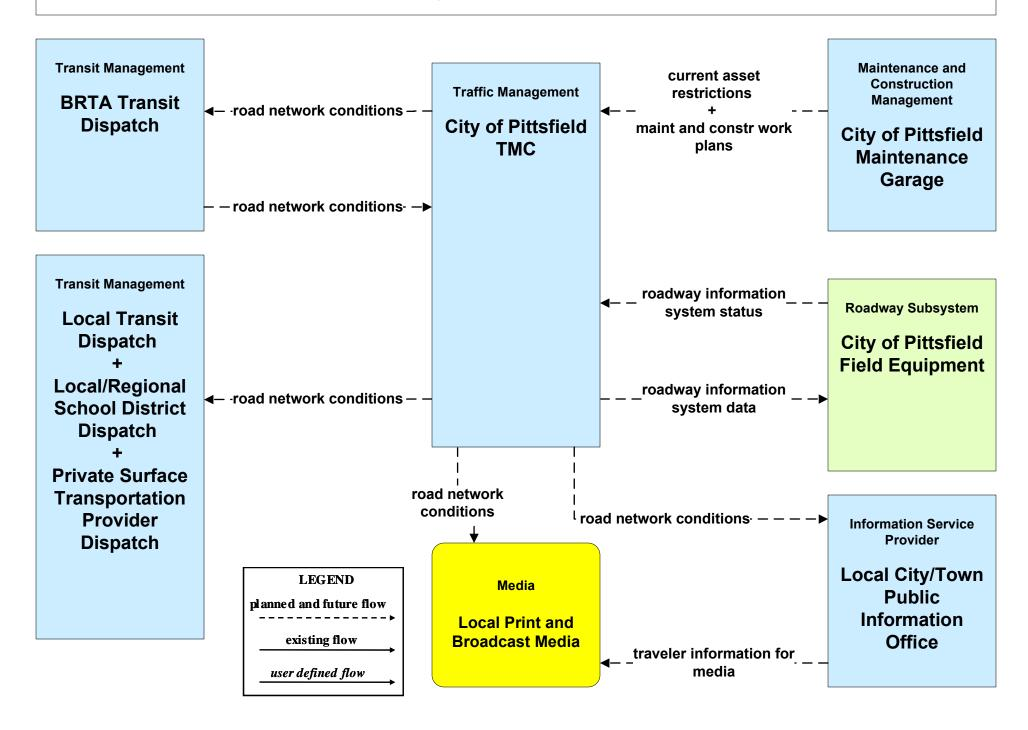
ATIS02 - Interactive Traveler Information Local City/Town



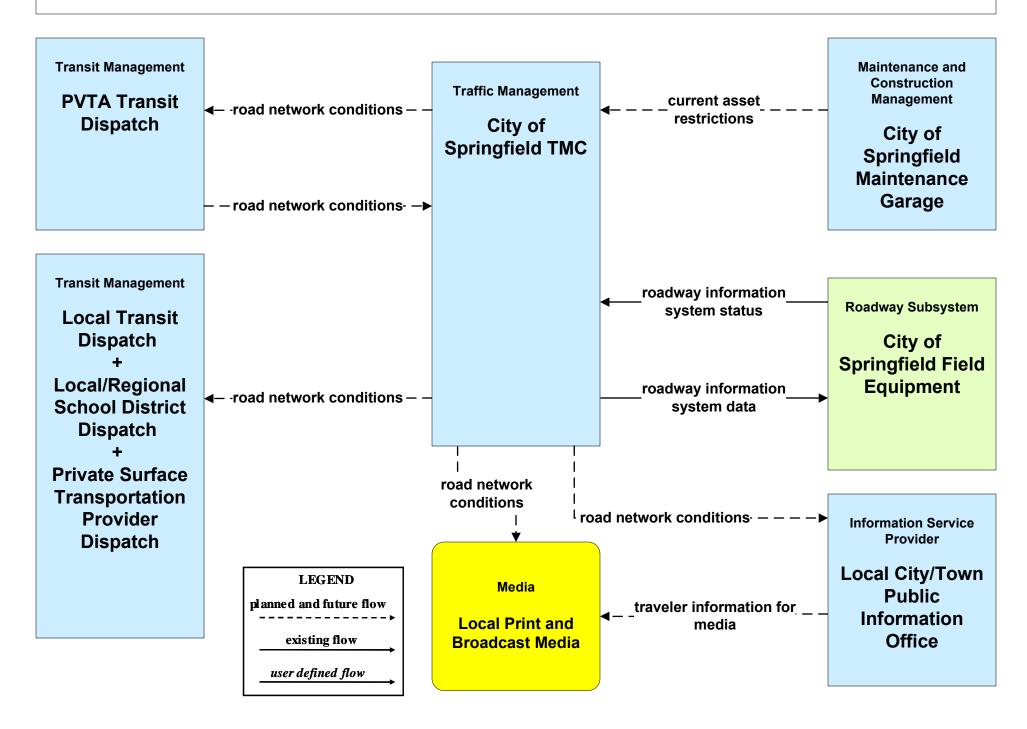
ATMS06 - Traffic Information Dissemination MassDOT - Highway Division (1 of 2)



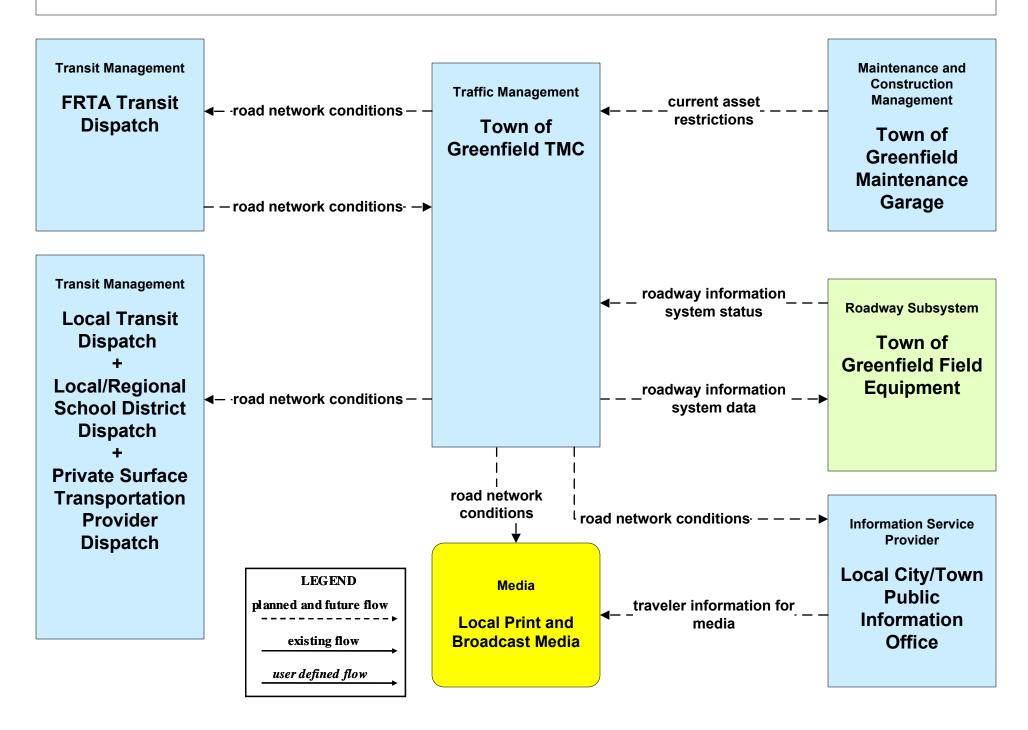
ATMS06 - Traffic Information Dissemination City of Pittsfield (1 of 2)



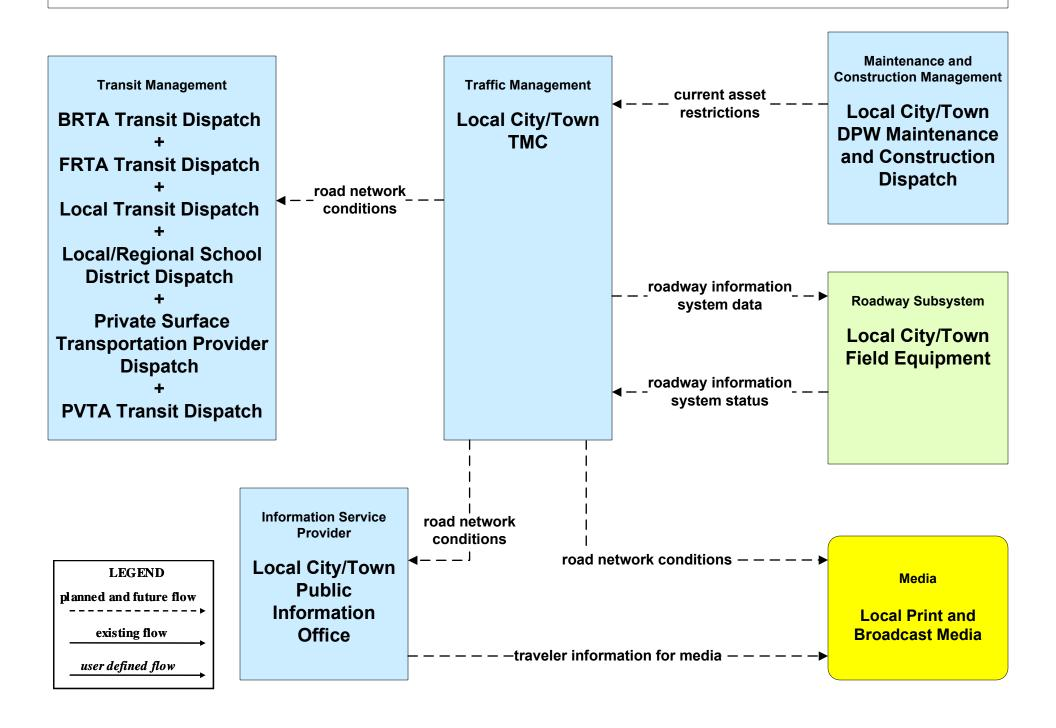
ATMS06 - Traffic Information Dissemination City of Springfield (1 of 2)



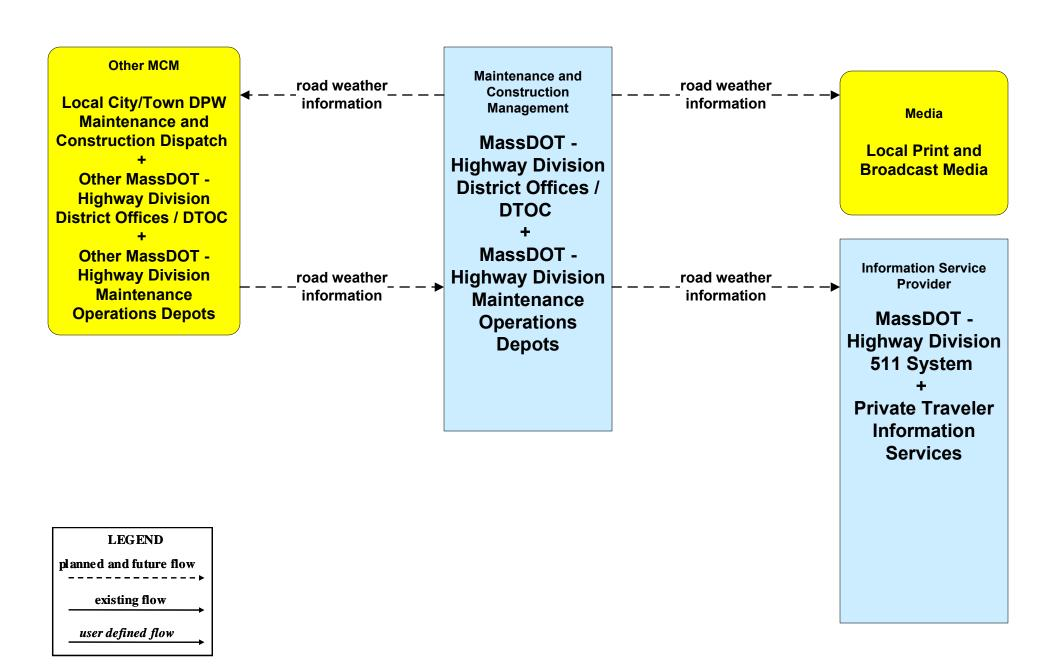
ATMS06 - Traffic Information Dissemination Town of Greenfield (1 of 2)



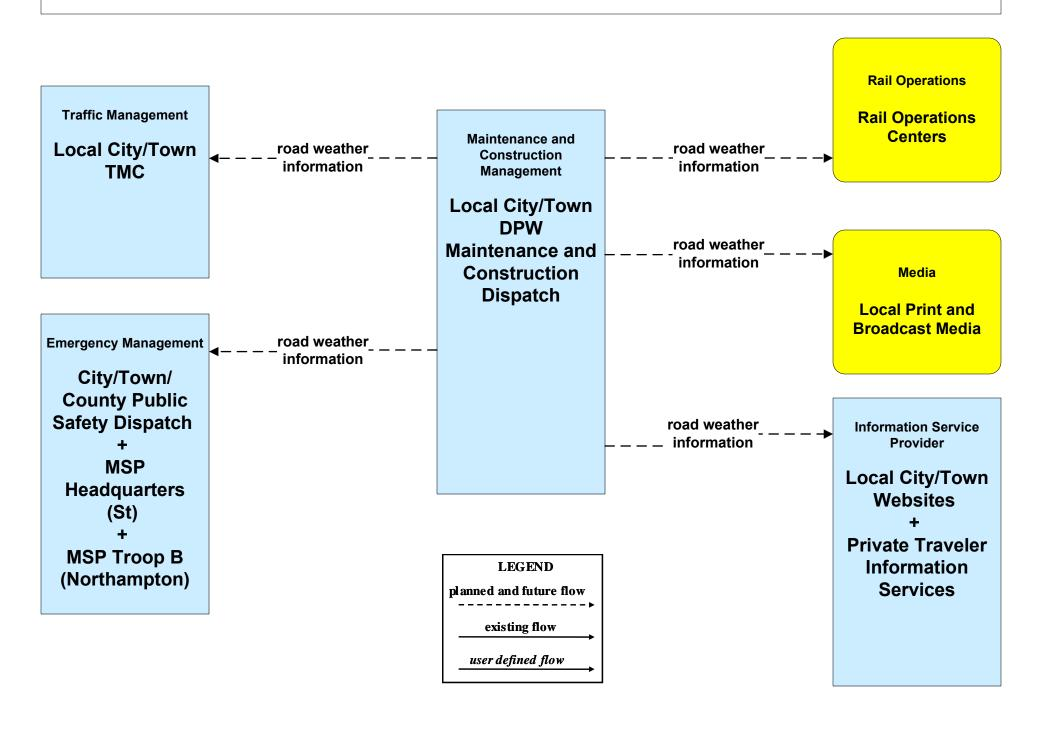
ATMS06 - Traffic Information Dissemination Local City/Town (1 of 2)



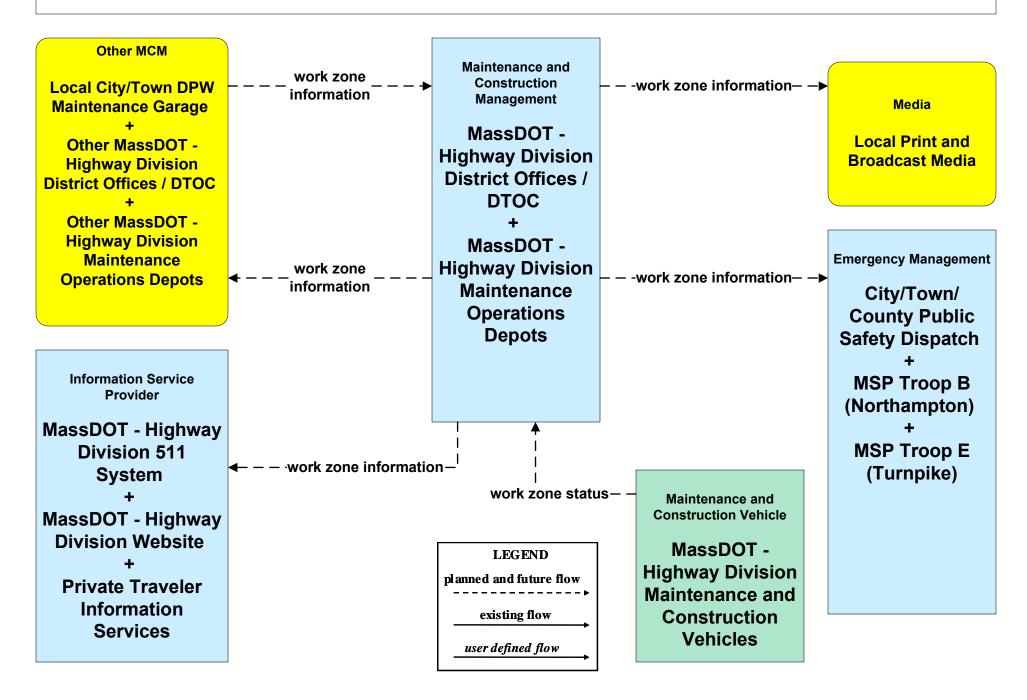
MC04 - Weather Information Processing and Distribution MassDOT - Highway Division (2 of 2)



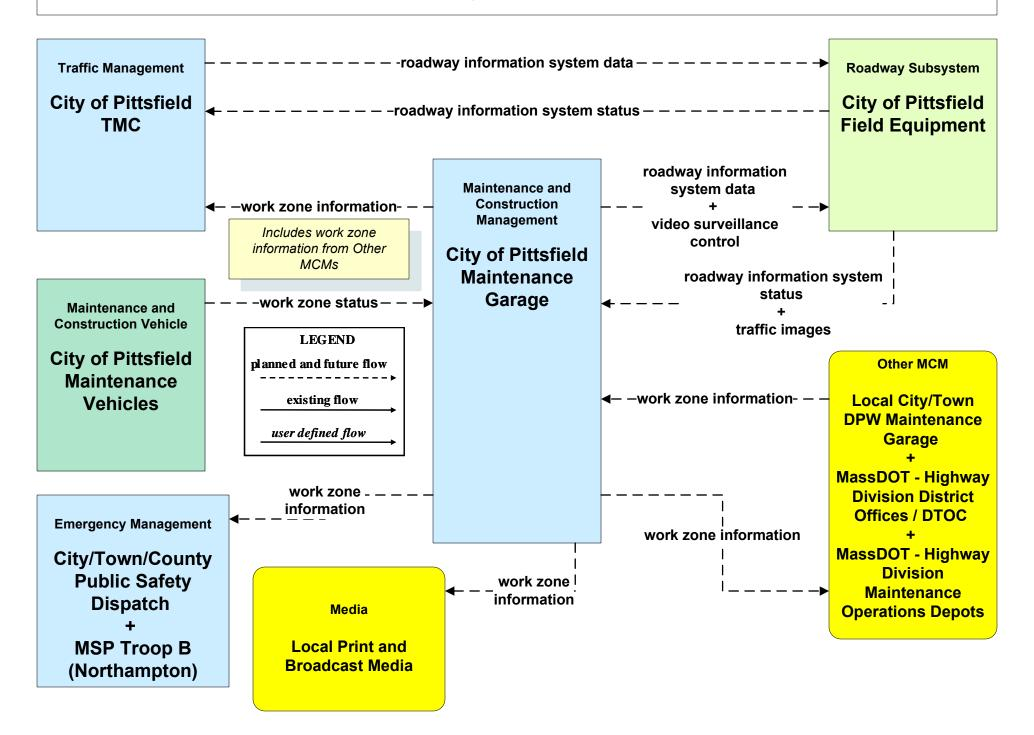
MC04 - Weather Information Processing and Distribution Local City/Town



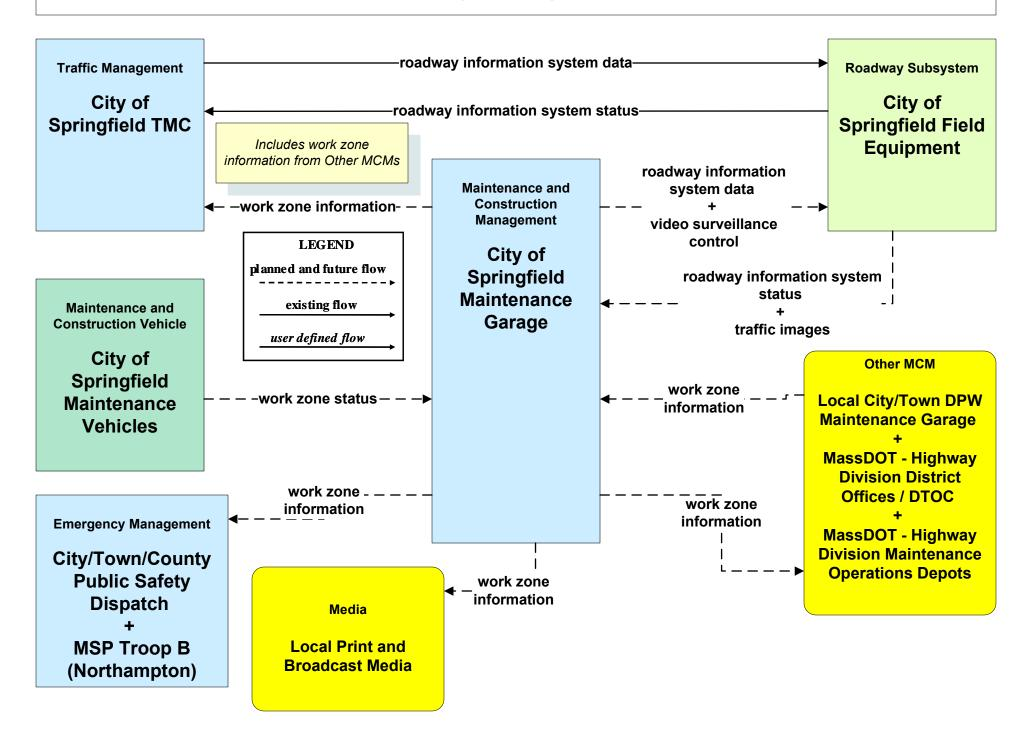
MC08 - Workzone Management MassDOT - Highway Division (2 of 2)



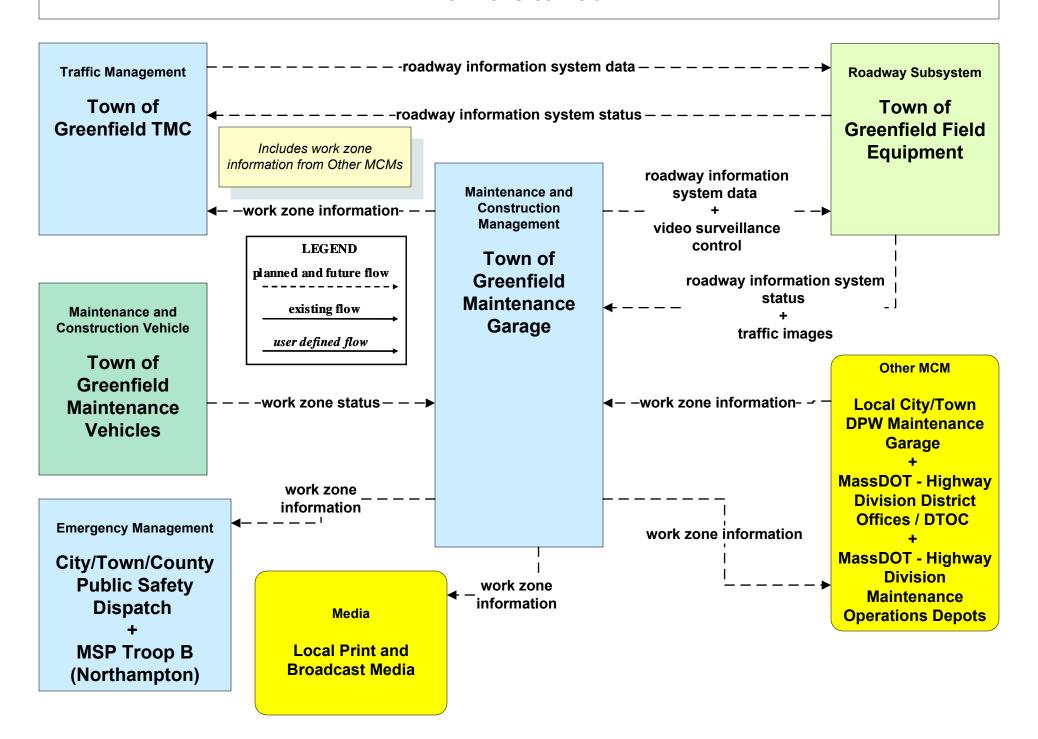
MC08 - Workzone Management City of Pittsfield



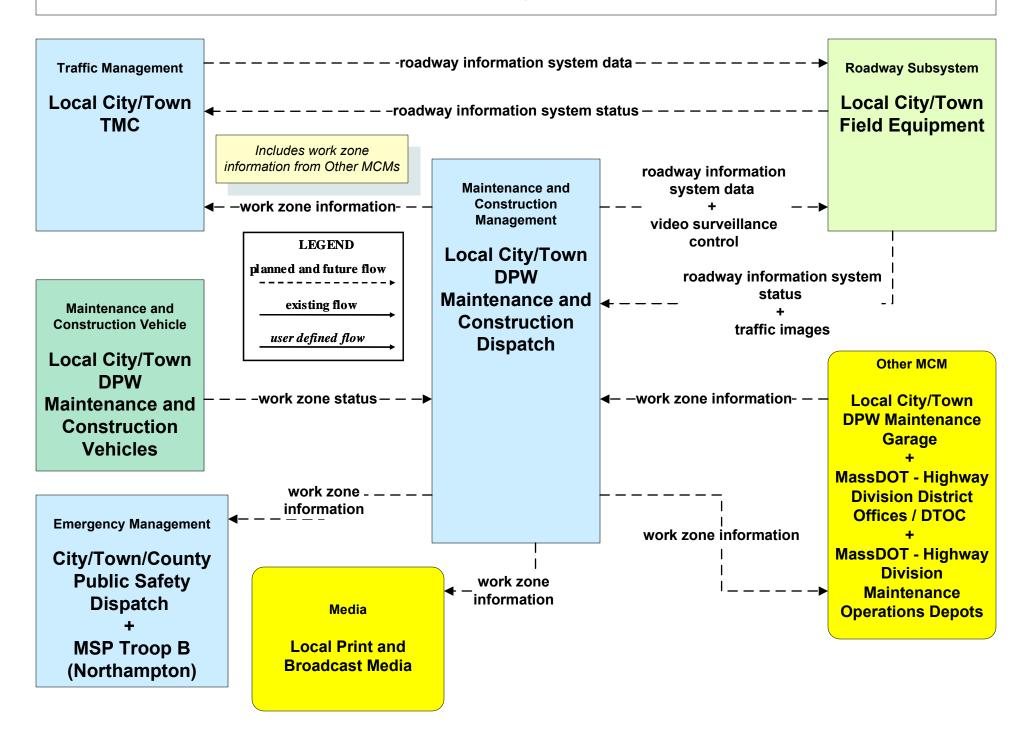
MC08 - Workzone Management City of Springfield



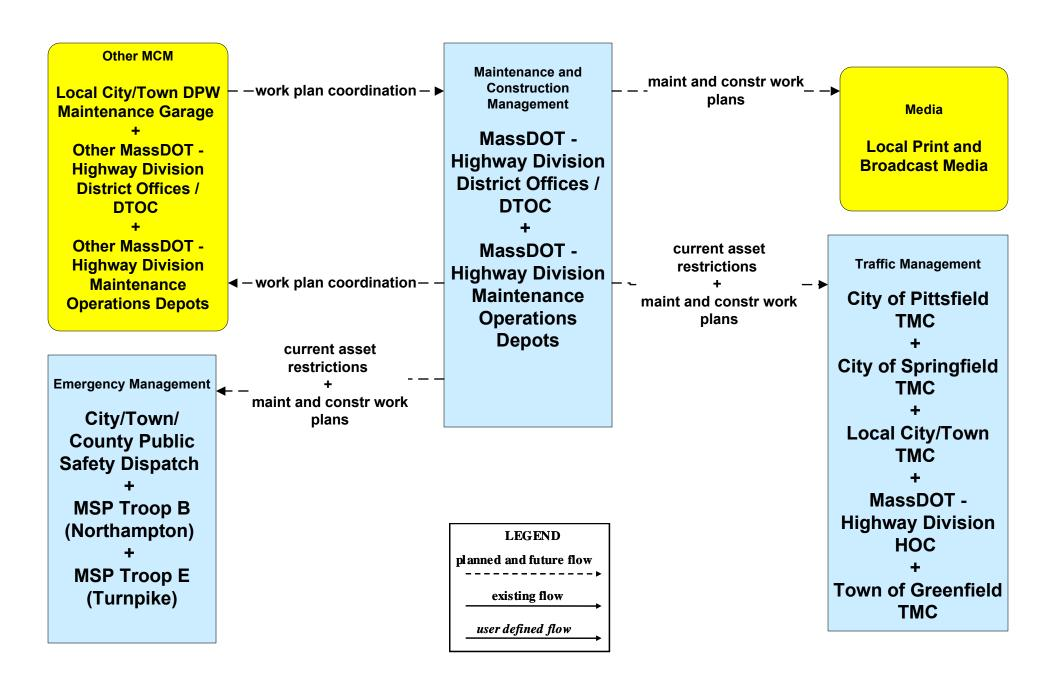
MC08 - Workzone Management Town of Greenfield



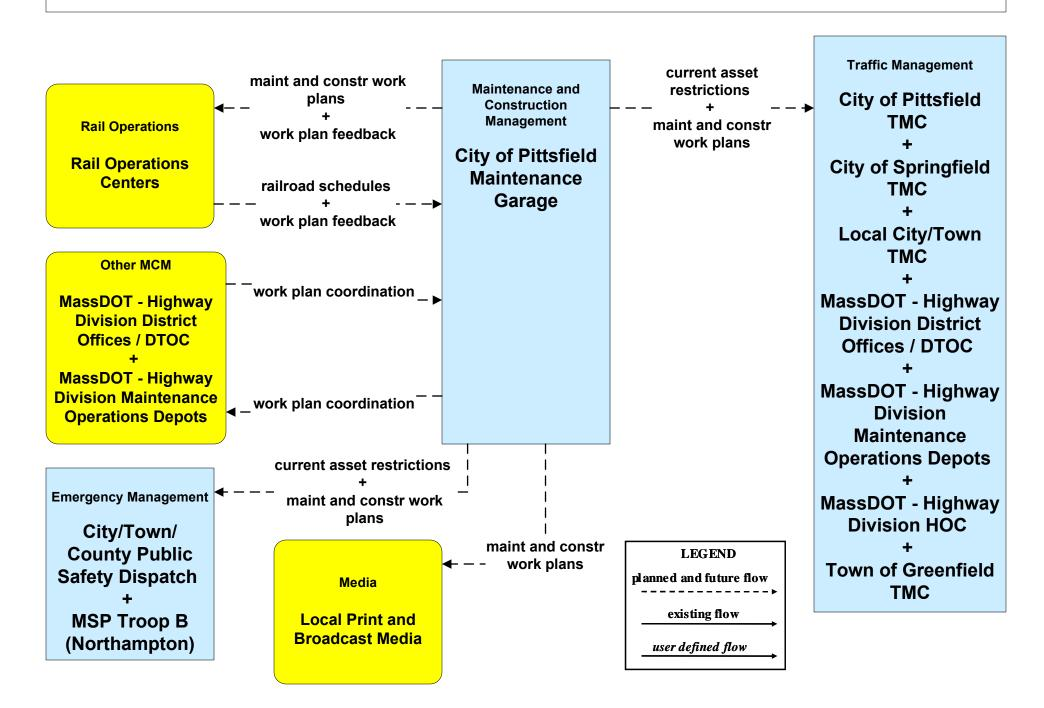
MC08 - Workzone Management Local City/Town



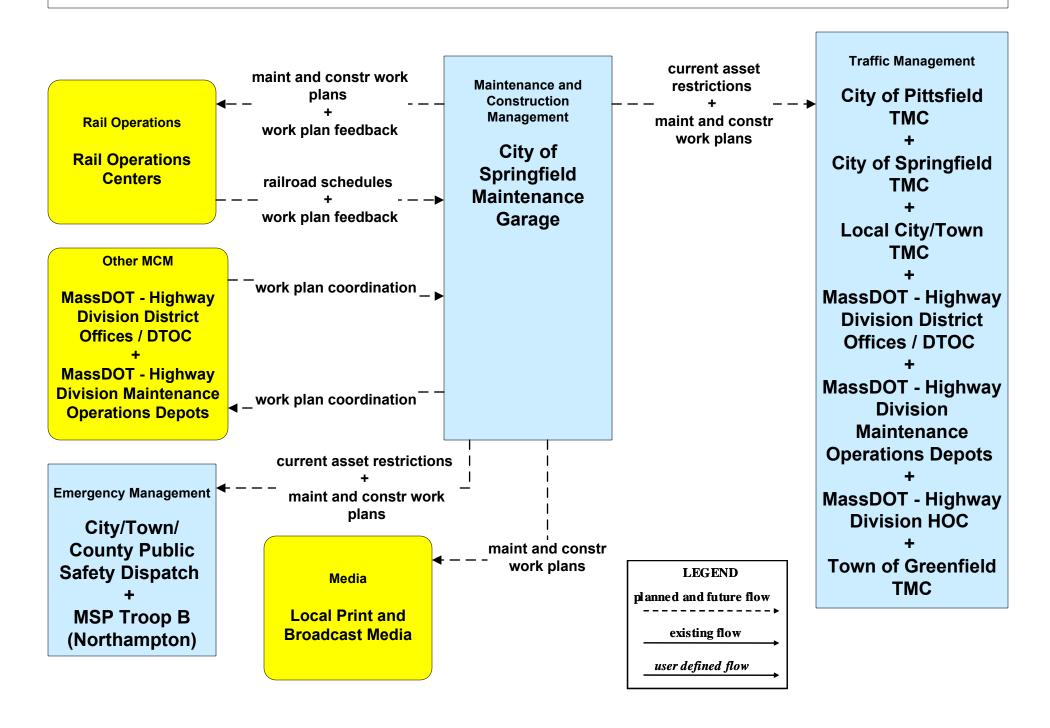
MC10 - Maintenance and Construction Activity Coordination MassDOT - Highway Division (1 of 2)



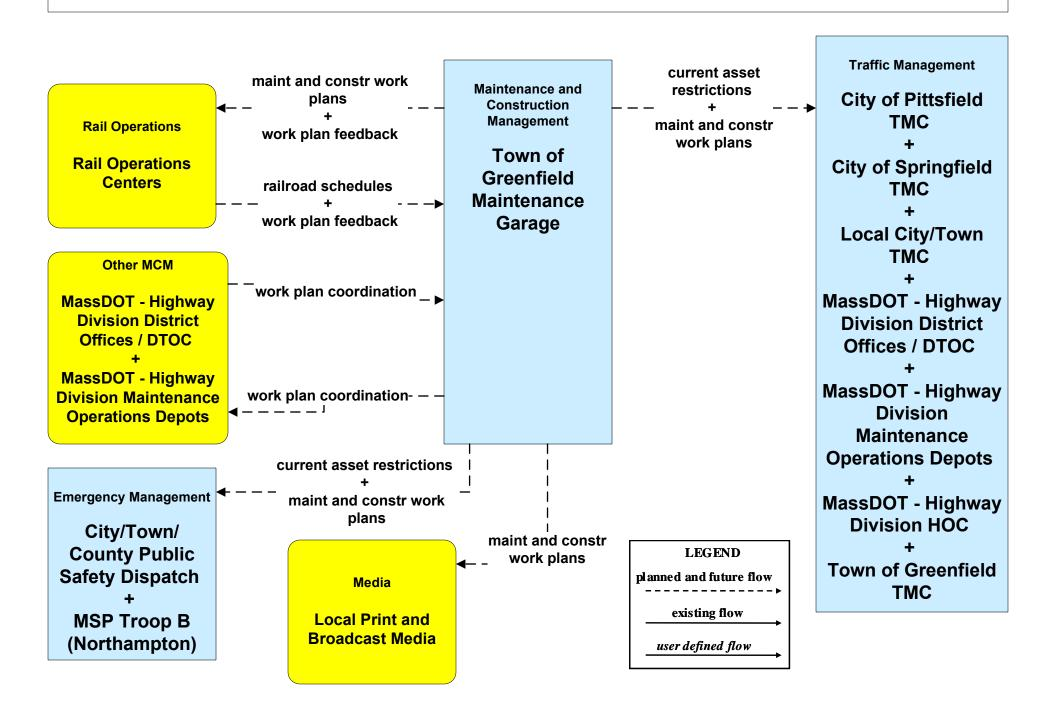
MC10 - Maintenance and Construction Activity Coordination City of Pittsfield



MC10 - Maintenance and Construction Activity Coordination City of Springfield



MC10 - Maintenance and Construction Activity Coordination Town of Greenfield



MC10 - Maintenance and Construction Activity Coordination Local City/Town

