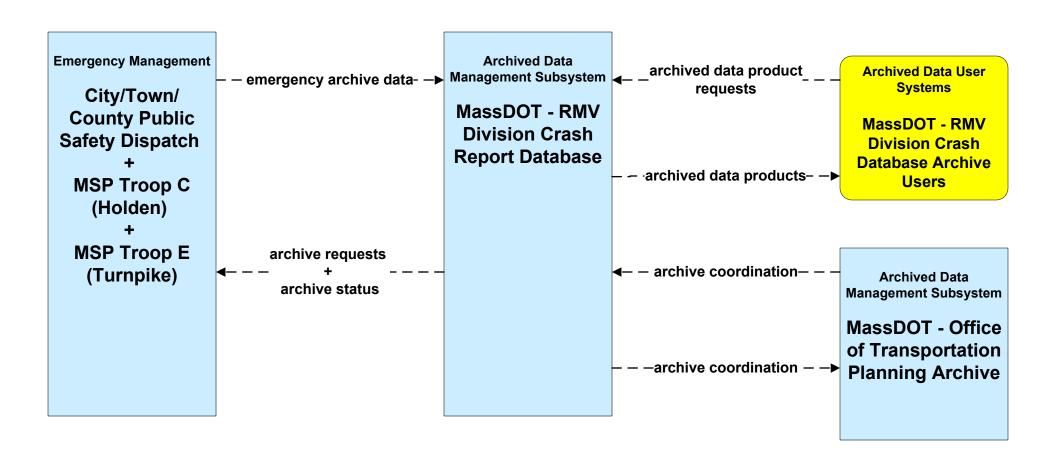
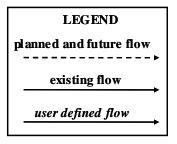
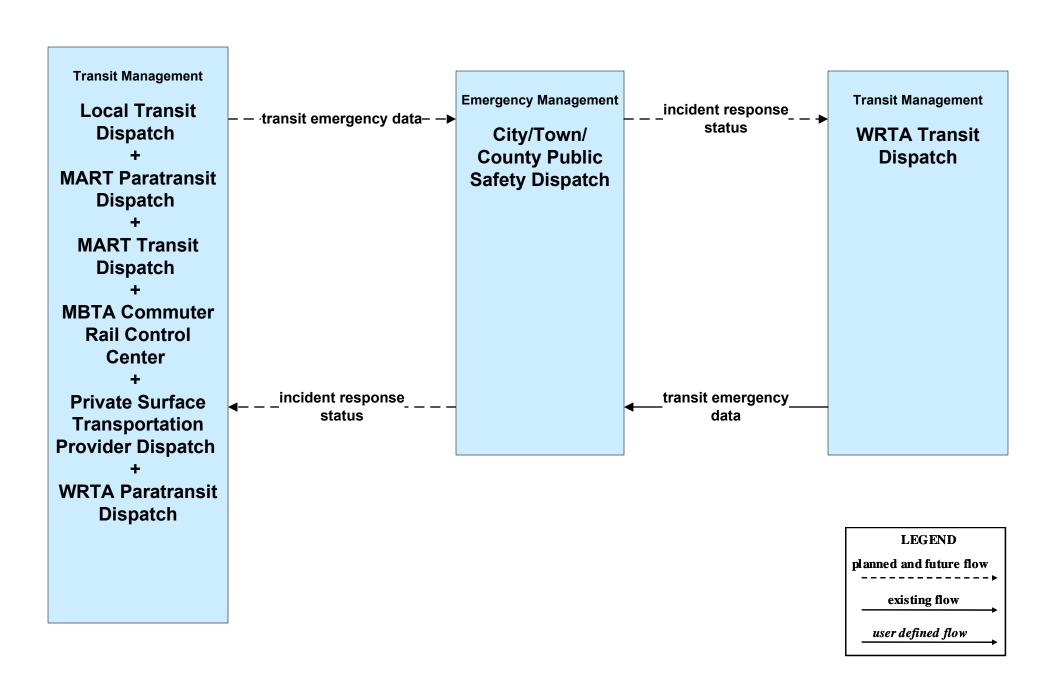
AD1 - ITS Data Mart MassDOT - RMV Crash Report Database

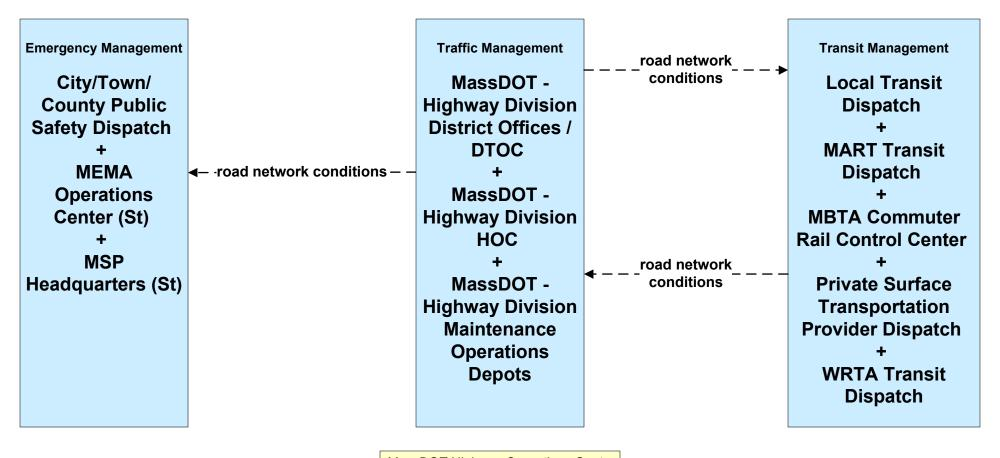




APTS05 - Transit Security City/Town/County



ATMS06 - Traffic Information Dissemination MassDOT - Highway Division (2 of 2)



LEGEND

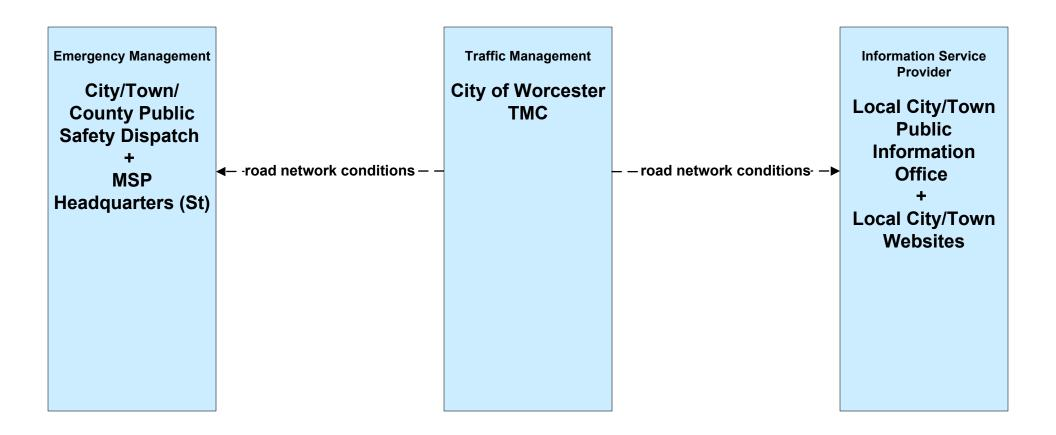
planned and future flow

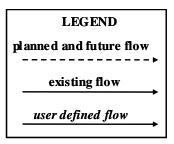
existing flow

user defined flow

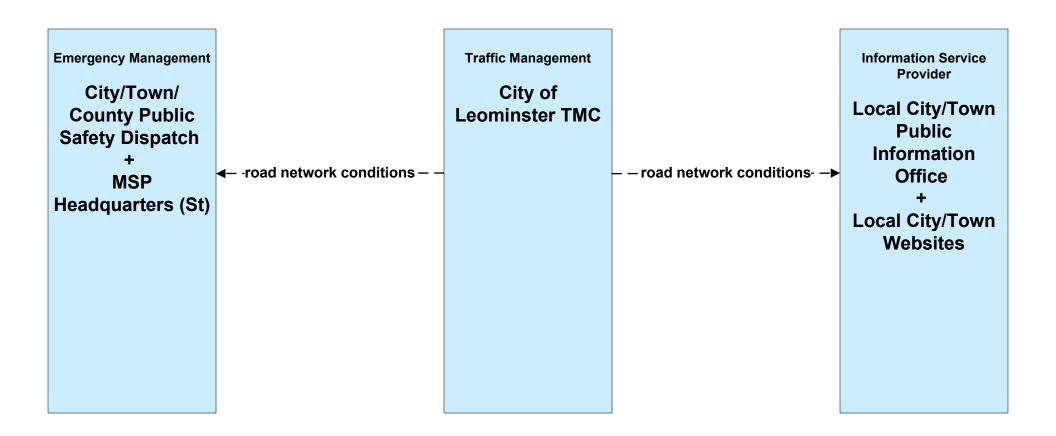
MassDOT Highway Operations Center shall provide information dissemination services in the event the MassDOT - Highway District Offices / DTOC are closed or there is an outstanding emergency where it is deemed necessary to do so.

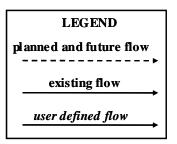
ATMS06 - Traffic Information Dissemination City of Worcester (TM to EM / ISP)



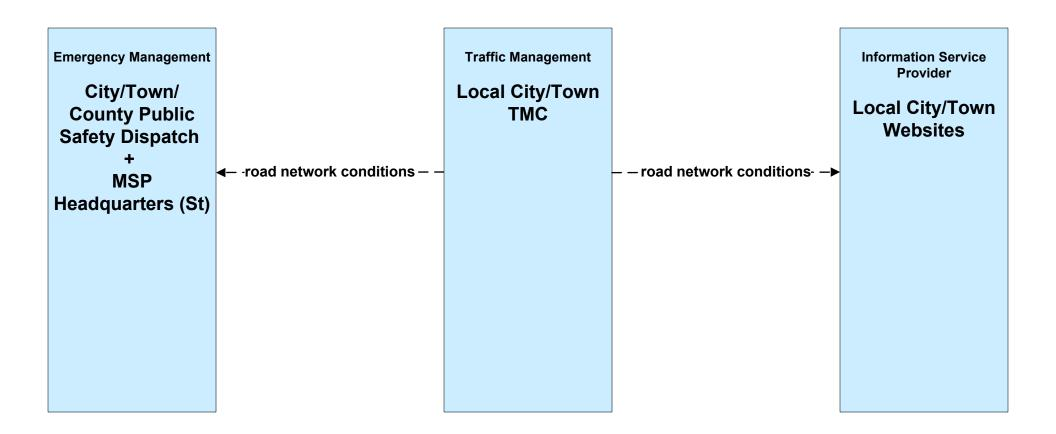


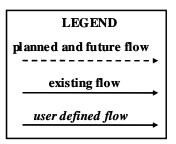
ATMS06 - Traffic Information Dissemination City of Leominster (TM to EM / ISP)



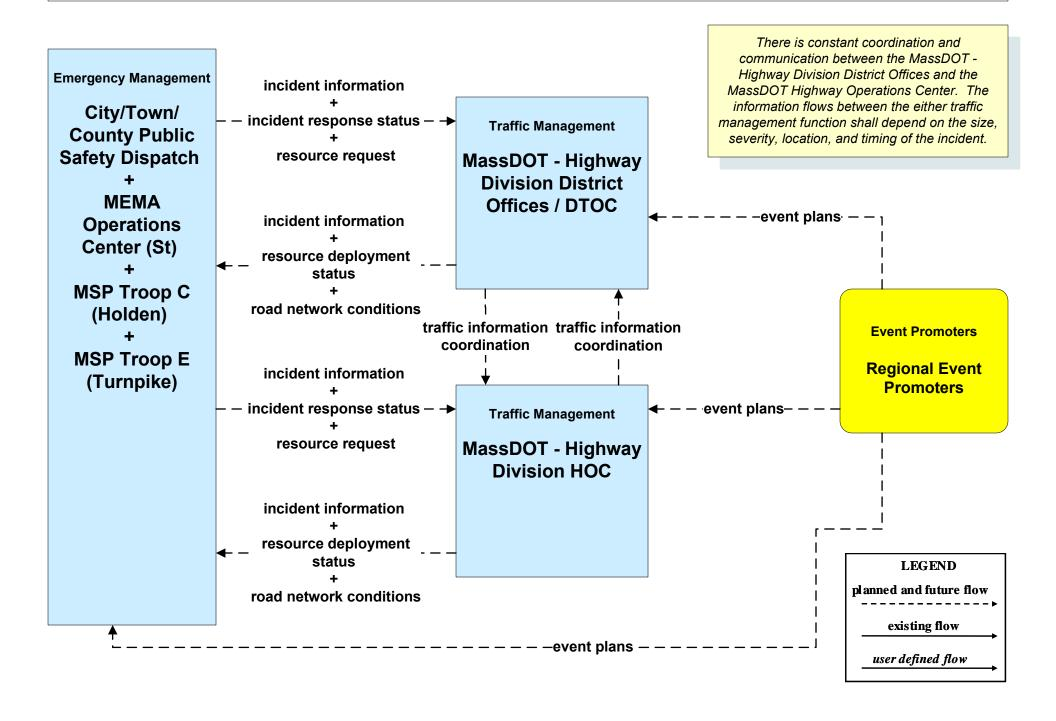


ATMS06 - Traffic Information Dissemination Local City/Town (TM to EM / ISP)

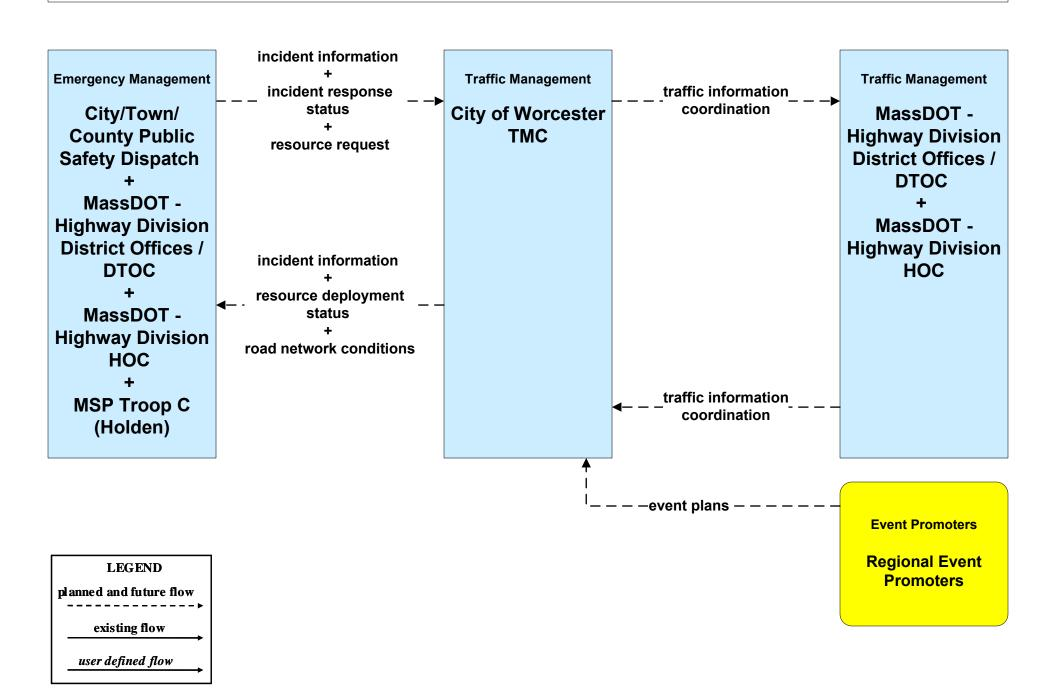




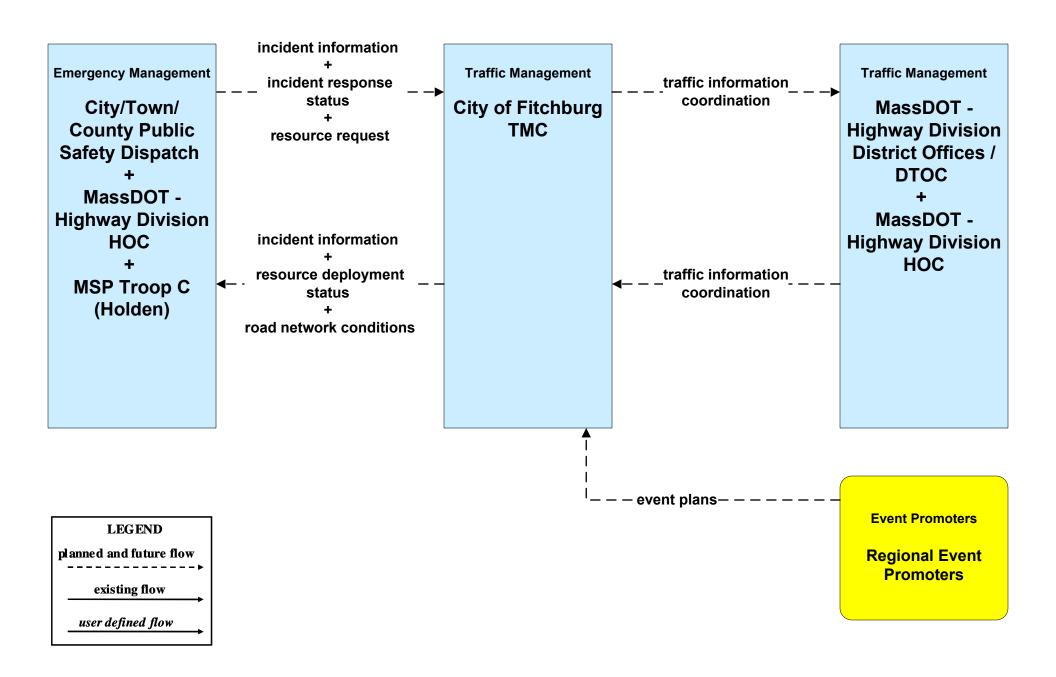
ATMS08 - Incident Management MassDOT - Highway Division (TM to EM)



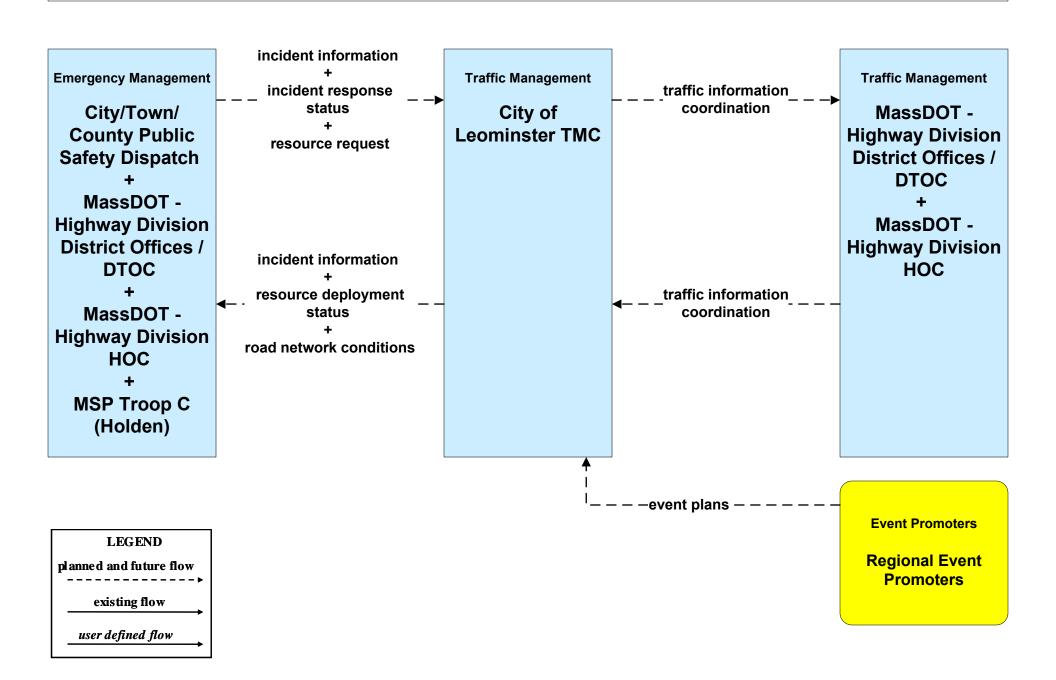
ATMS08 - Incident Management City of Worcester (TM to EM)



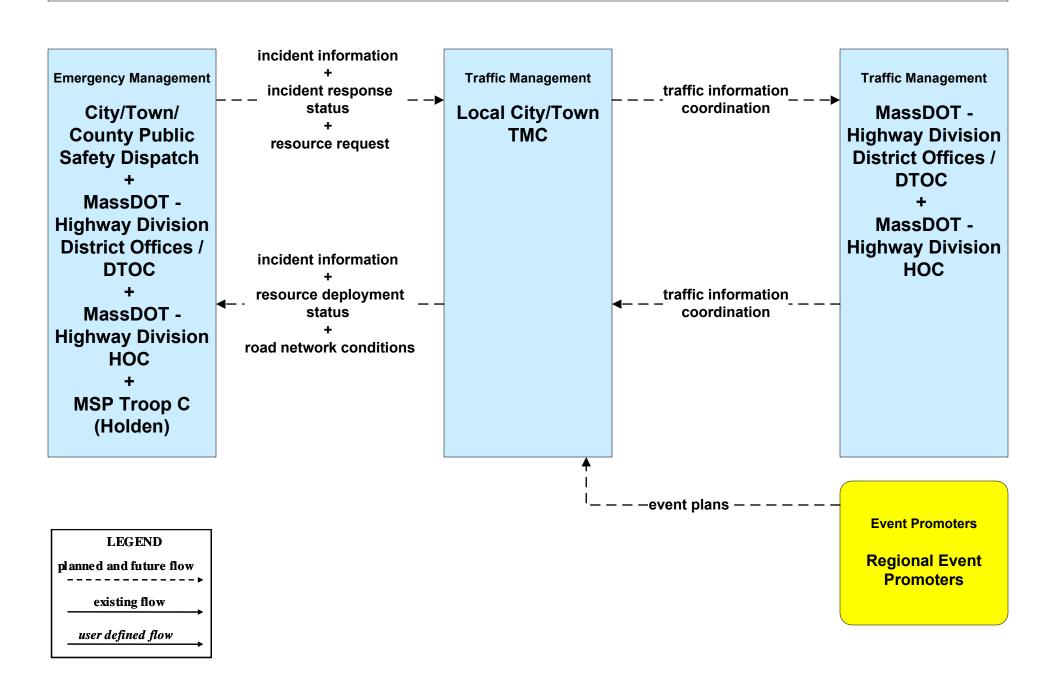
ATMS08 - Incident Management City of Fitchburg (TM to EM)



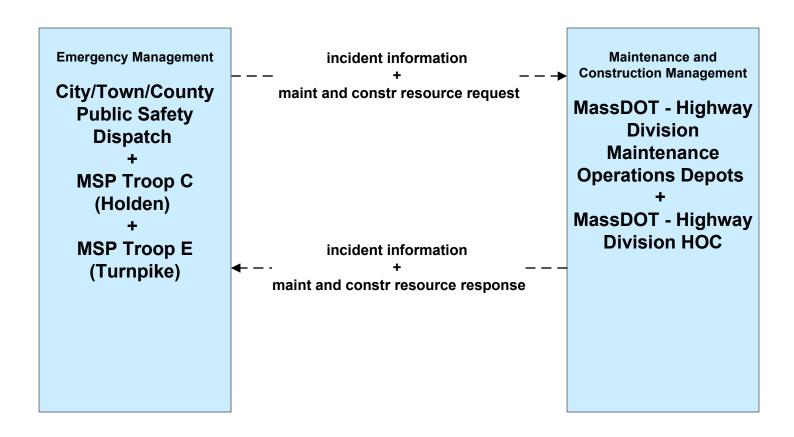
ATMS08 - Incident Management City of Leominster (TM to EM)

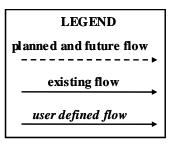


ATMS08 - Incident Management Local City/Town (TM to EM)

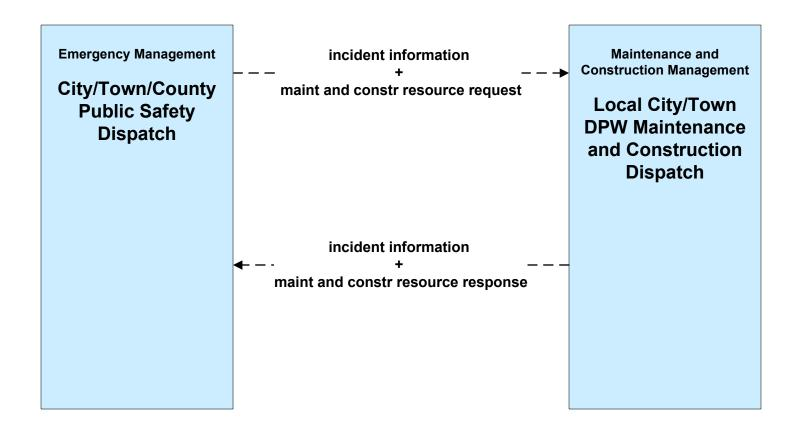


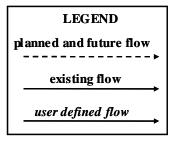
ATMS08 - Incident Management MassDOT - Highway Division (EM to MCM)



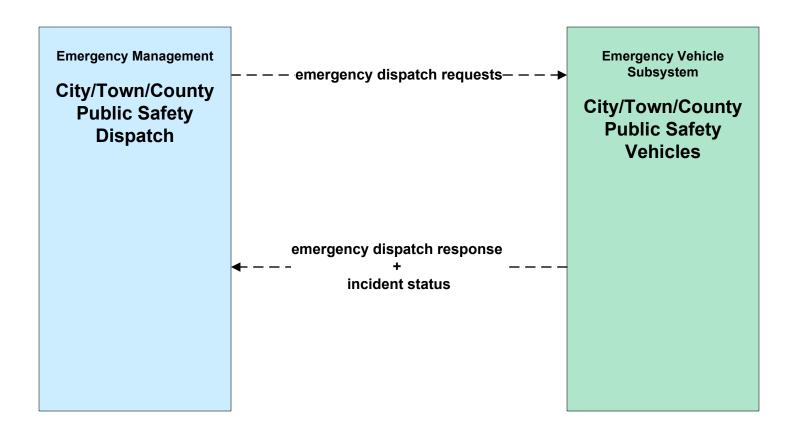


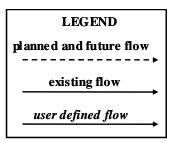
ATMS08 - Incident Management Local City/Town (EM to MCM)



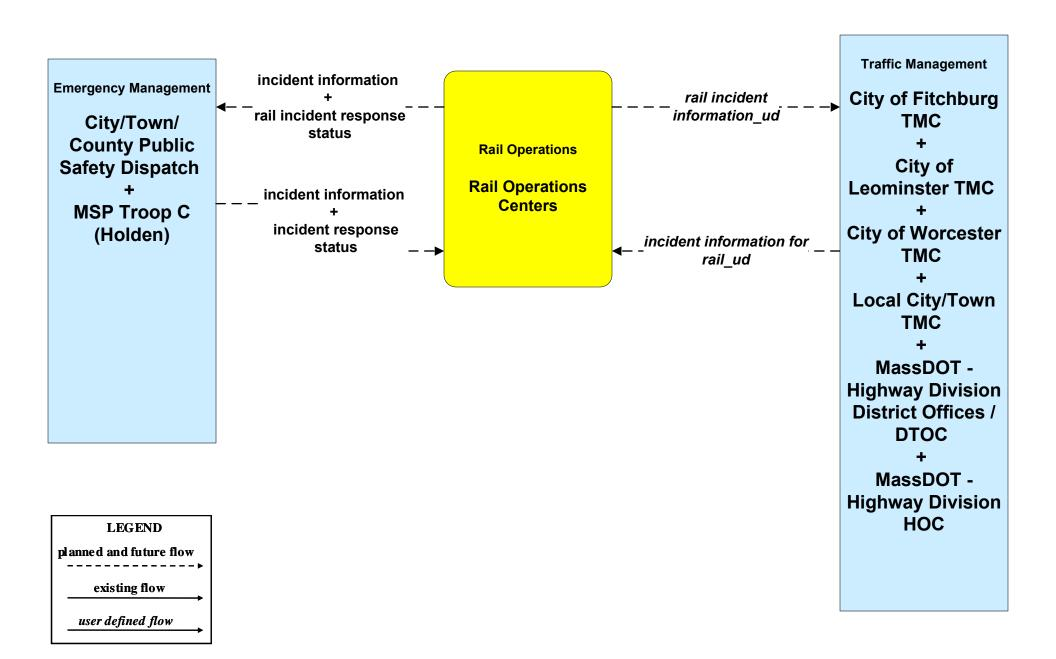


ATMS08 - Incident Management City/Town/County (EM to EV)

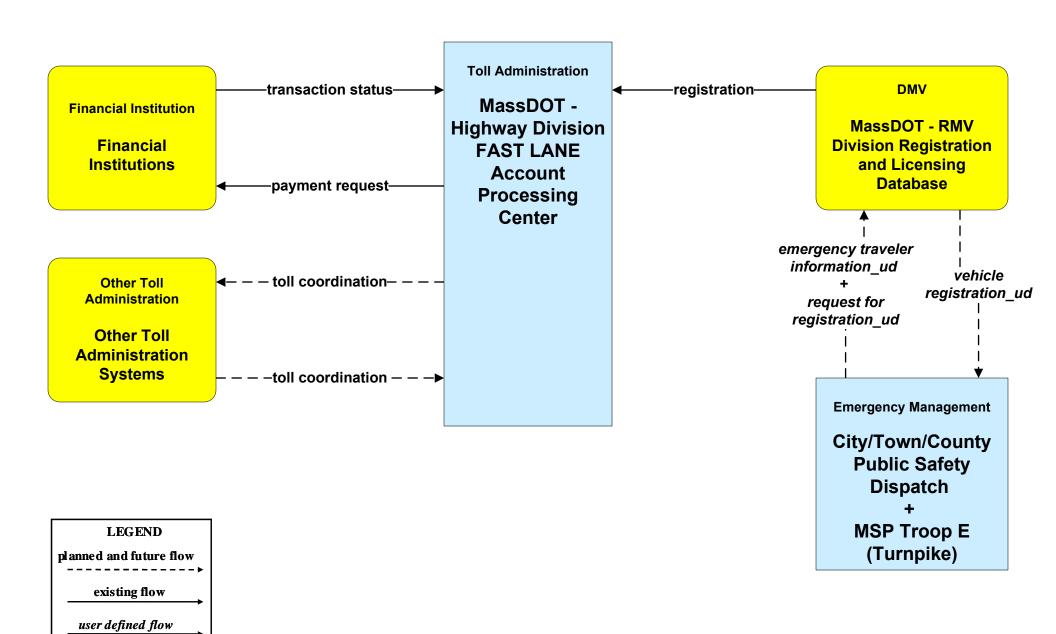




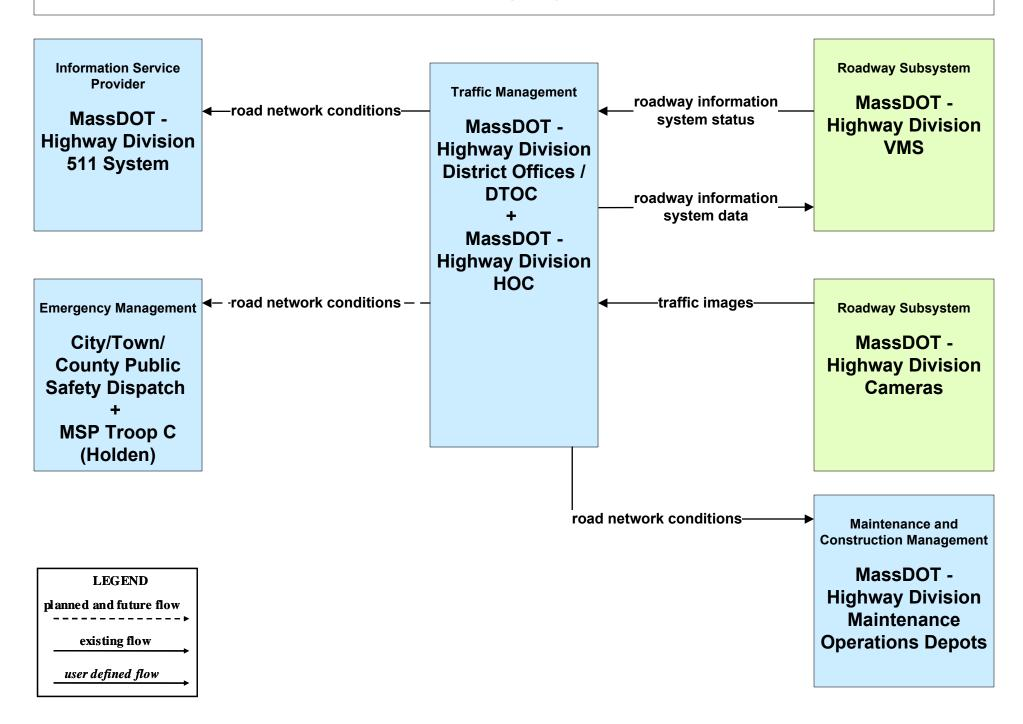
ATMS08 - Incident Management Rail Operations Coordination



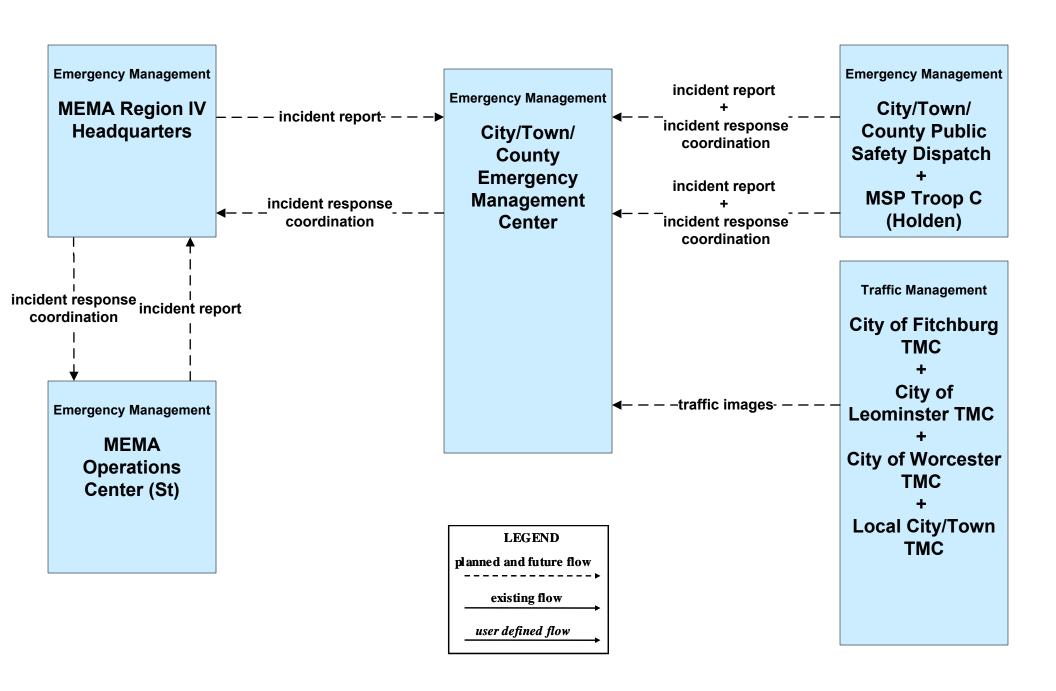
ATMS10 - Electronic Toll Collection MassDOT - Highway Division (2 of 2)



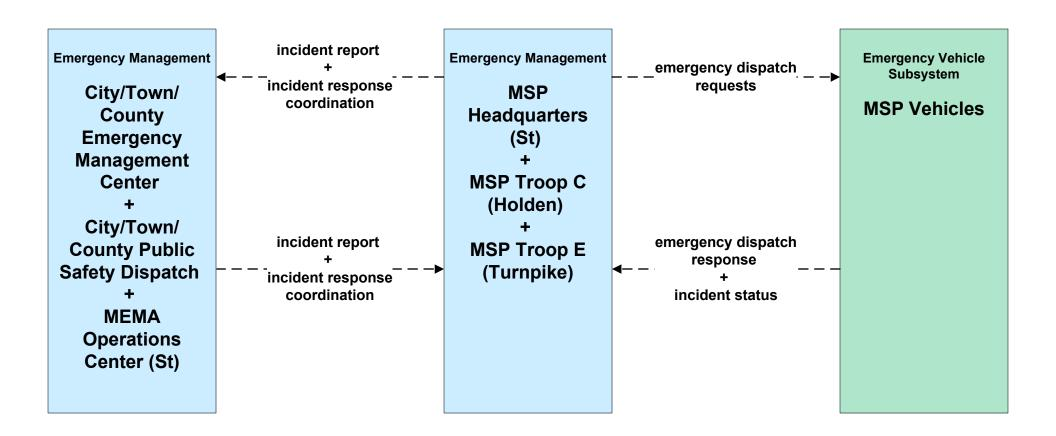
ATMS21 - Roadway Closure Management MassDOT - Highway Division

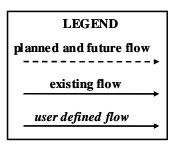


EM01 - Emergency Response Coordination City/Town/County

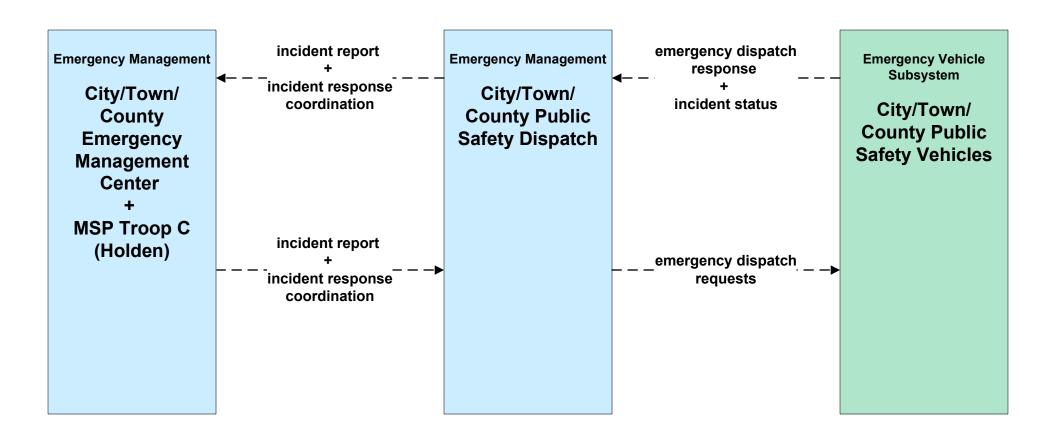


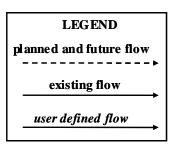
EM01 - Emergency Response Coordination MSP



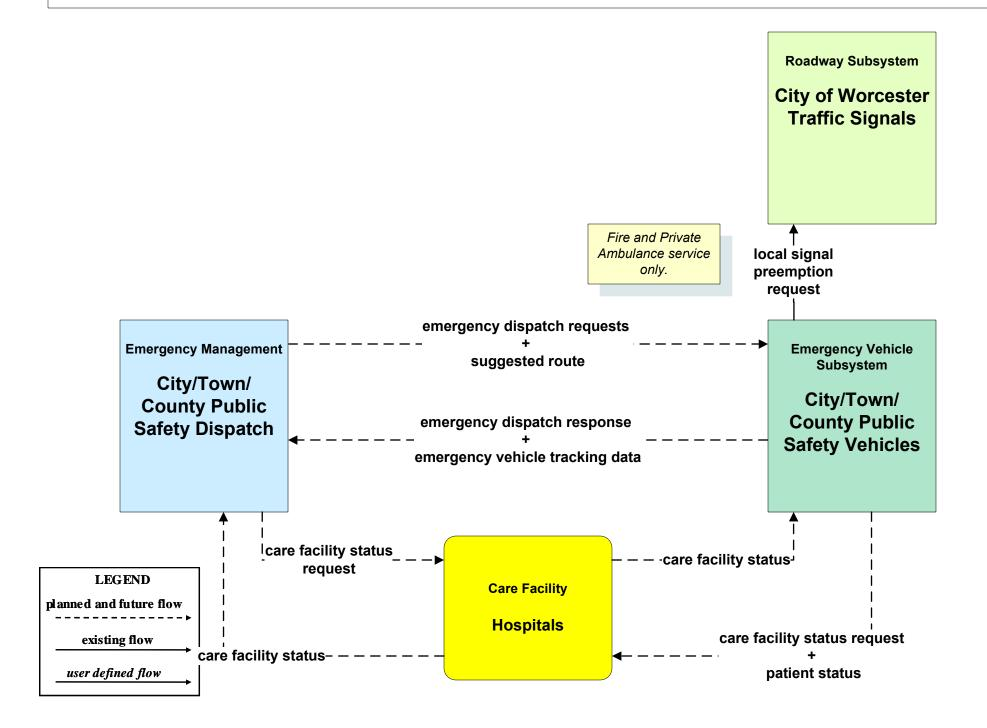


EM01 - Emergency Response Coordination City/Town/County

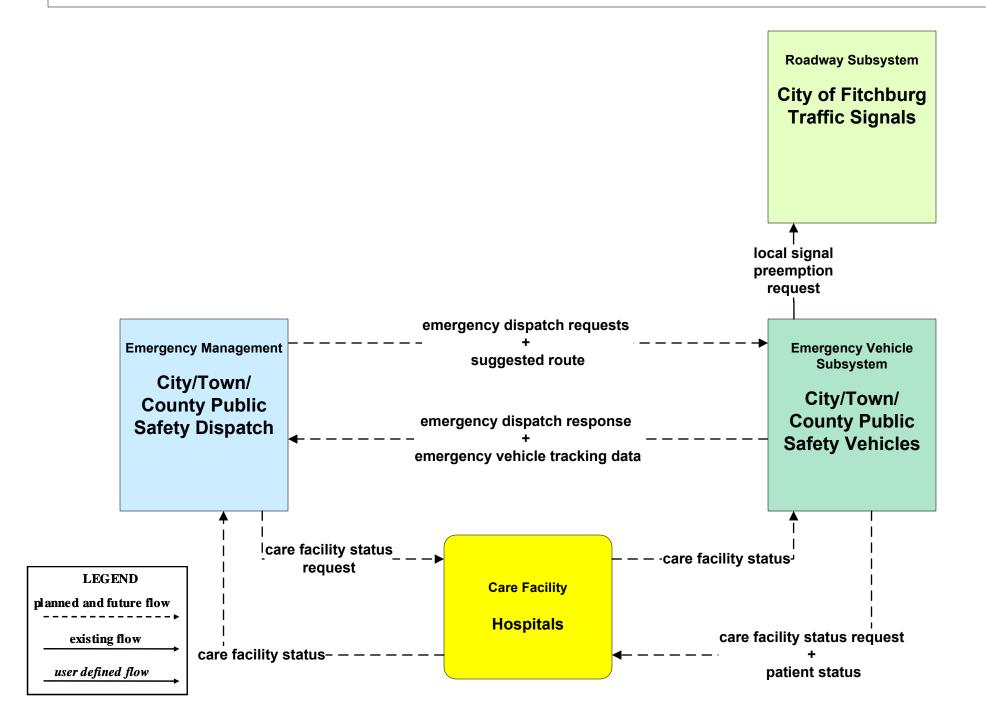




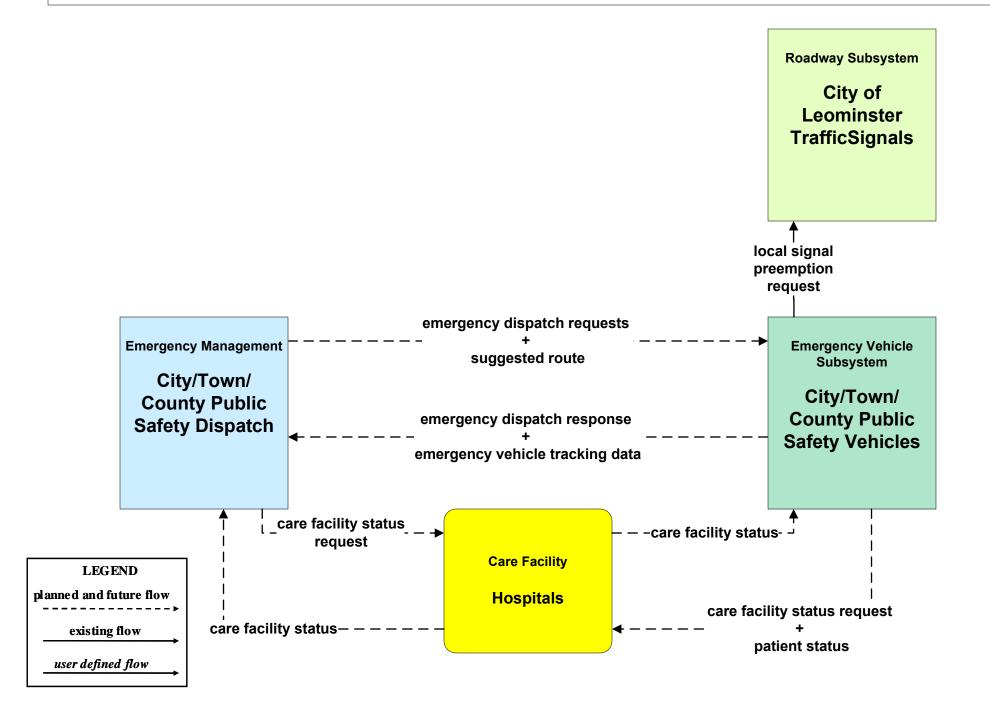
EM02 - Emergency Routing City/Town/County Public Safety Vehicles/City of Worcester



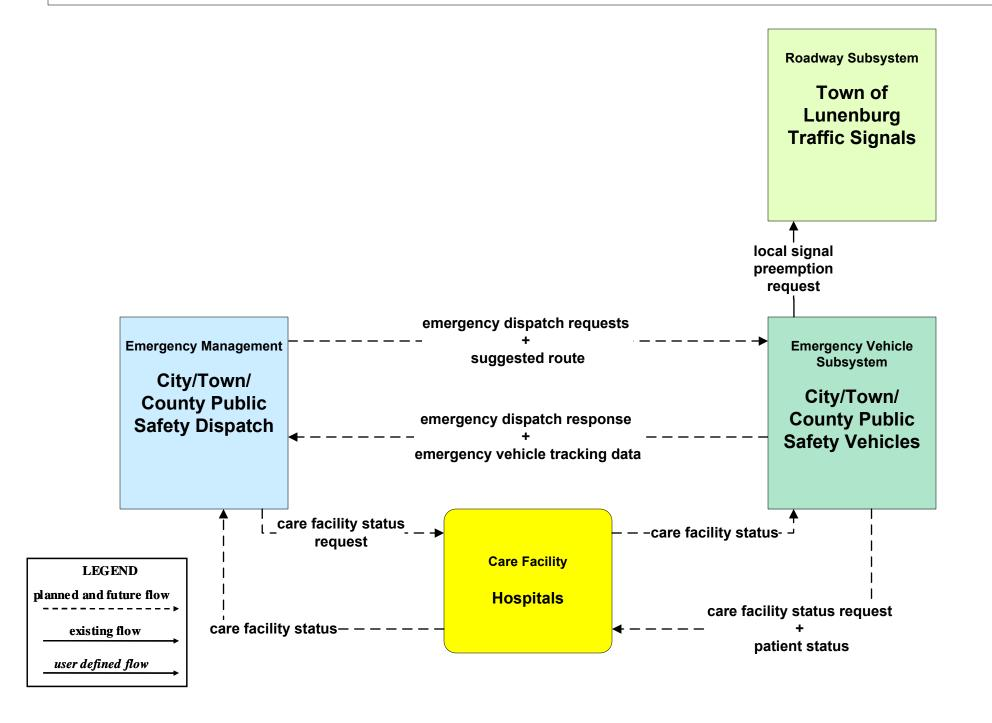
EM02 - Emergency Routing City/Town/County Public Safety Vehicles/City of Fitchburg



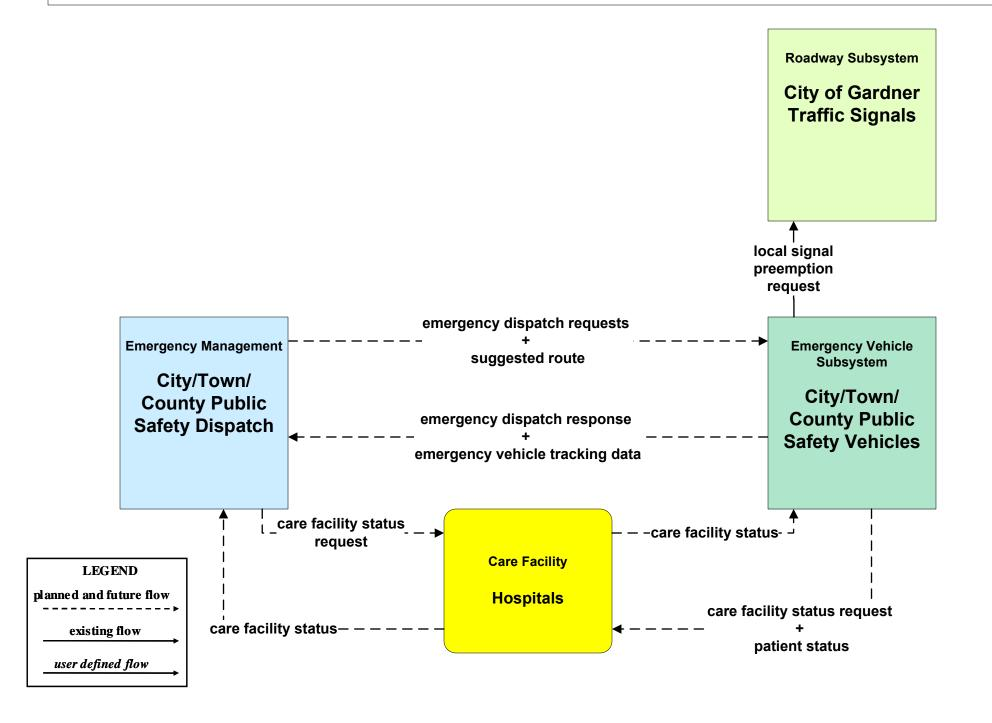
EM02 - Emergency Routing City/Town/County Public Safety Vehicles/City of Leominster



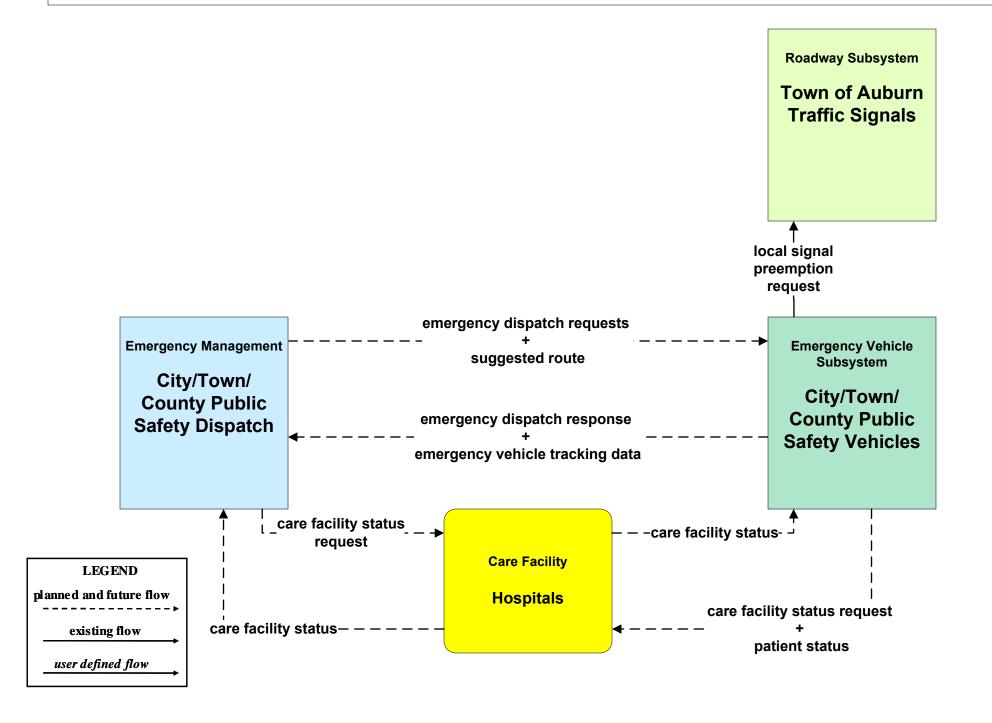
EM02 - Emergency Routing City/Town/County Public Safety Vehicles/Town of Lunenberg



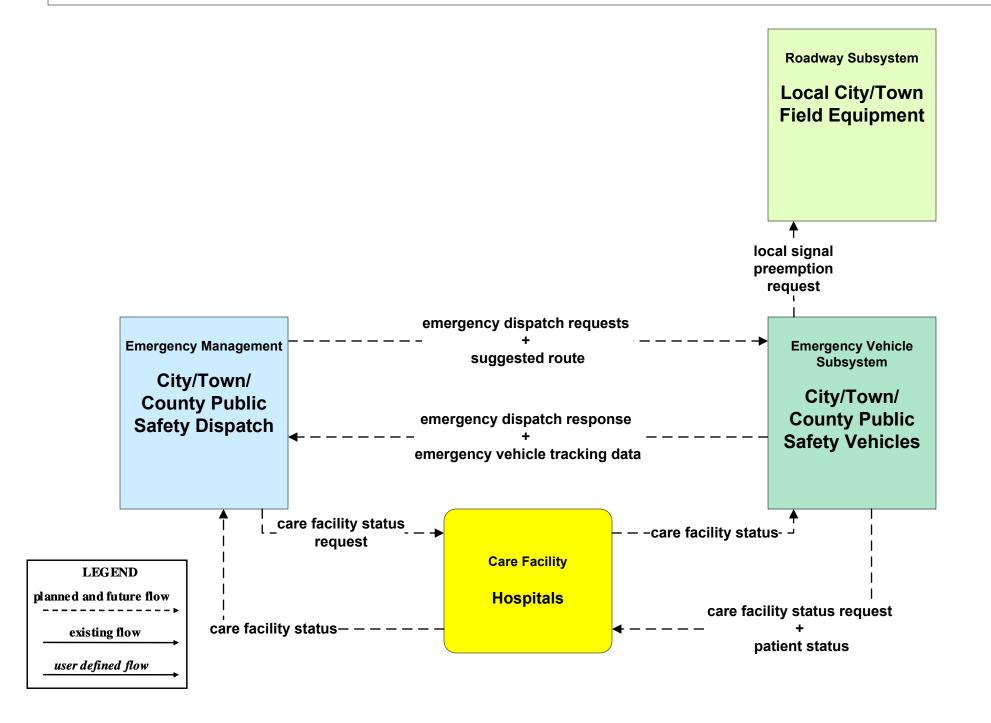
EM02 - Emergency Routing City/Town/County Public Safety Vehicles/City of Gardner



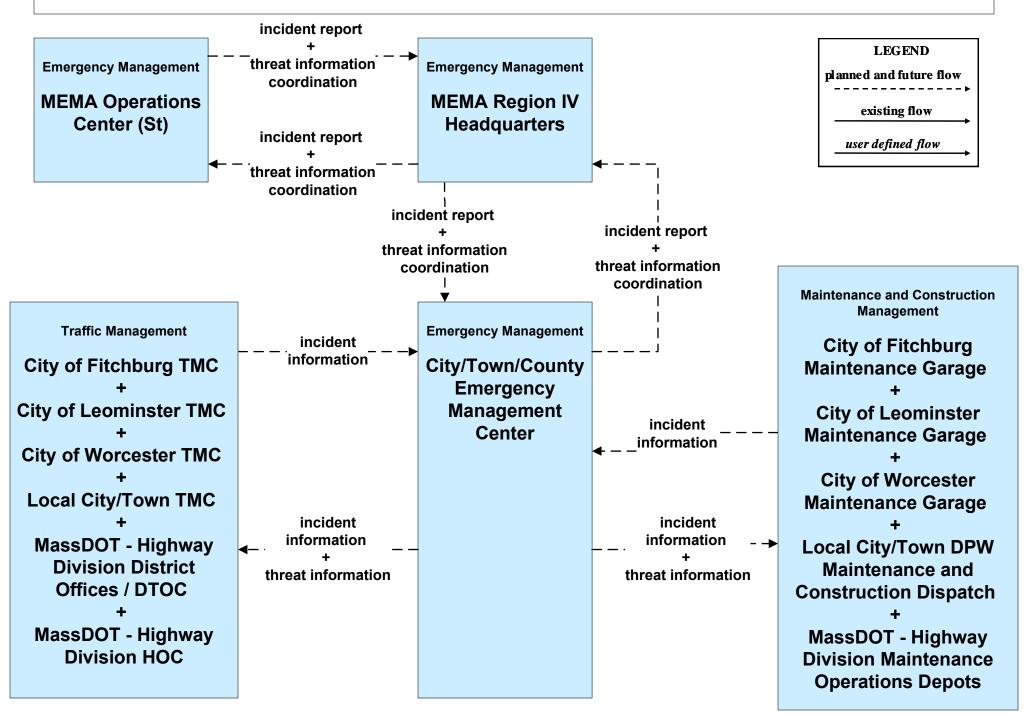
EM02 - Emergency Routing City/Town/County Public Safety Vehicles/Town of Auburn



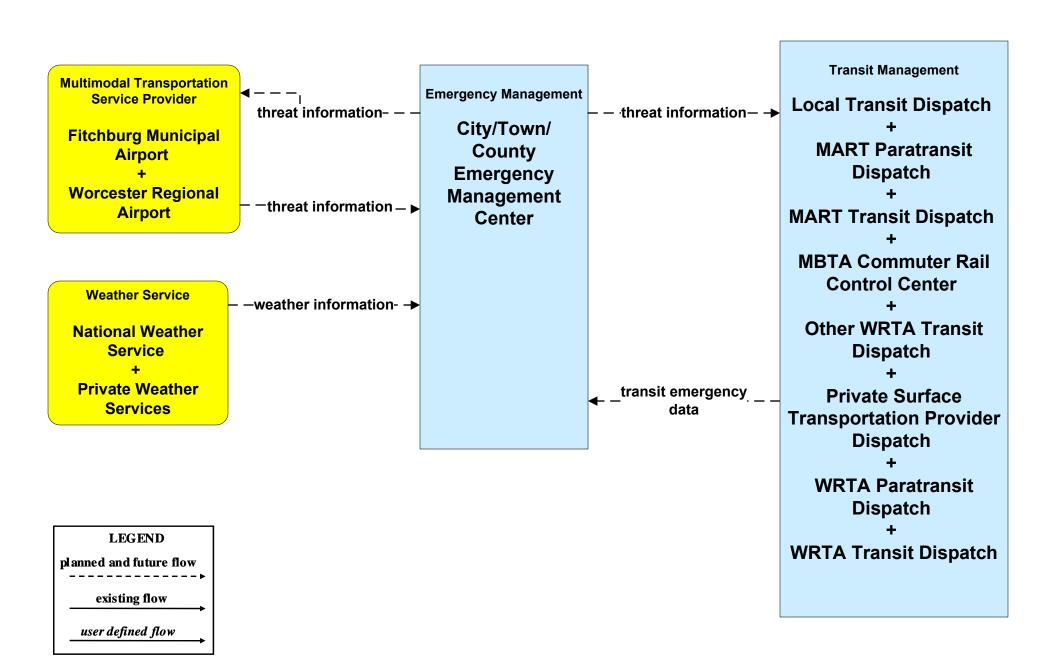
EM02 - Emergency Routing City/Town/County



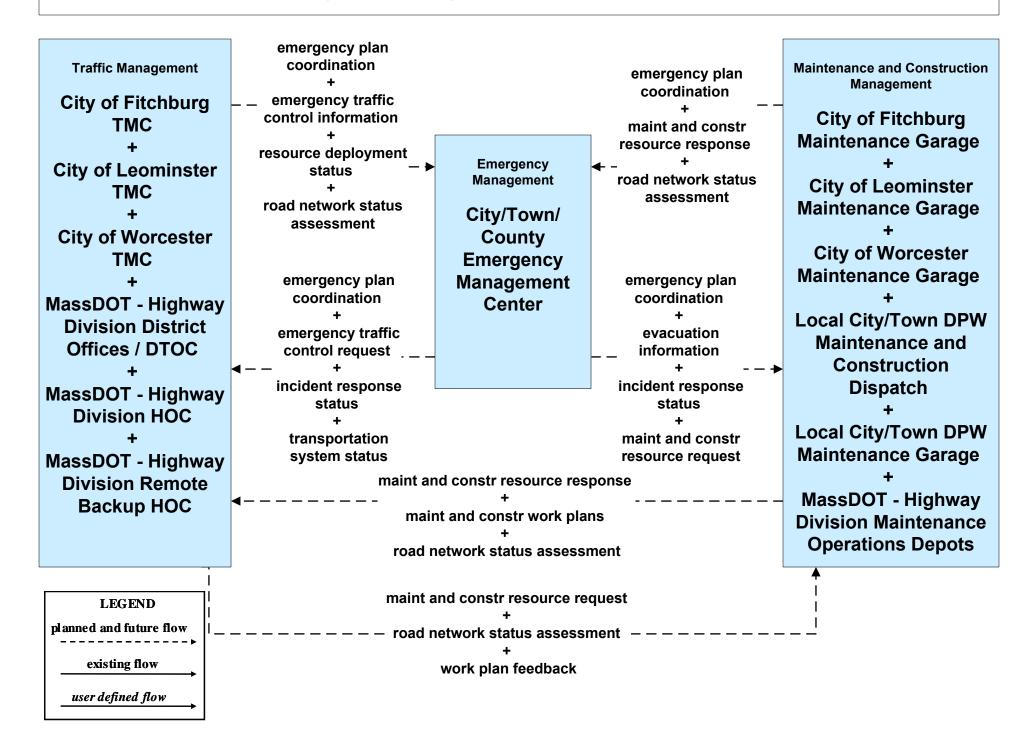
EM07 - Early Warning System City/Town/County Emergency Management Center (1 of 2)



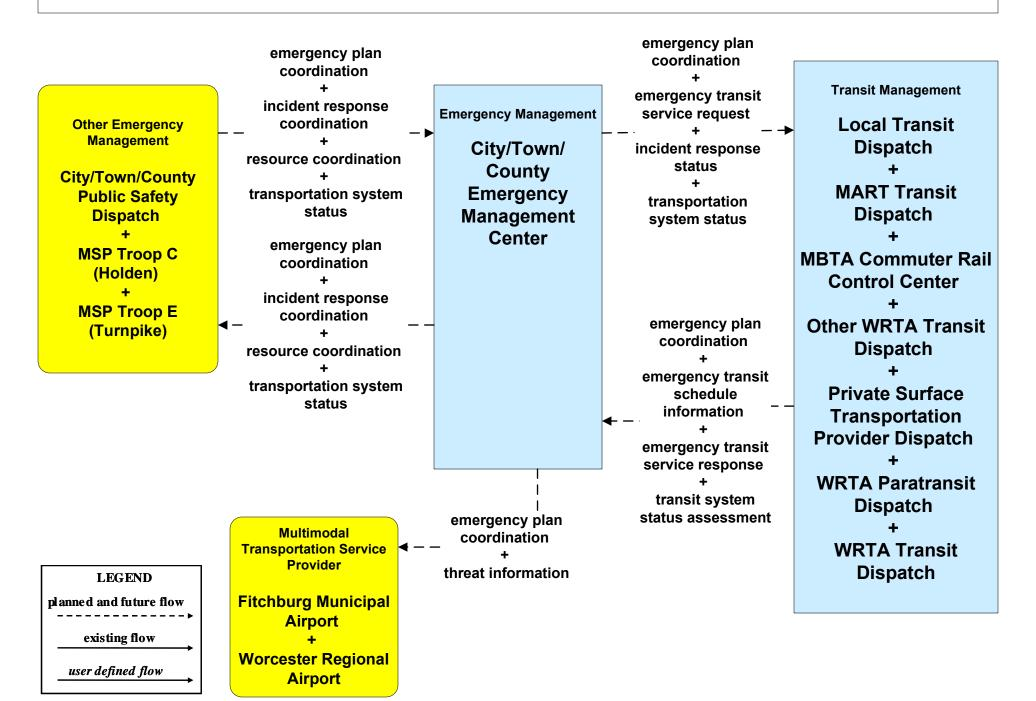
EM07 - Early Warning System City/Town/County Emergency Management Center (2 of 2)



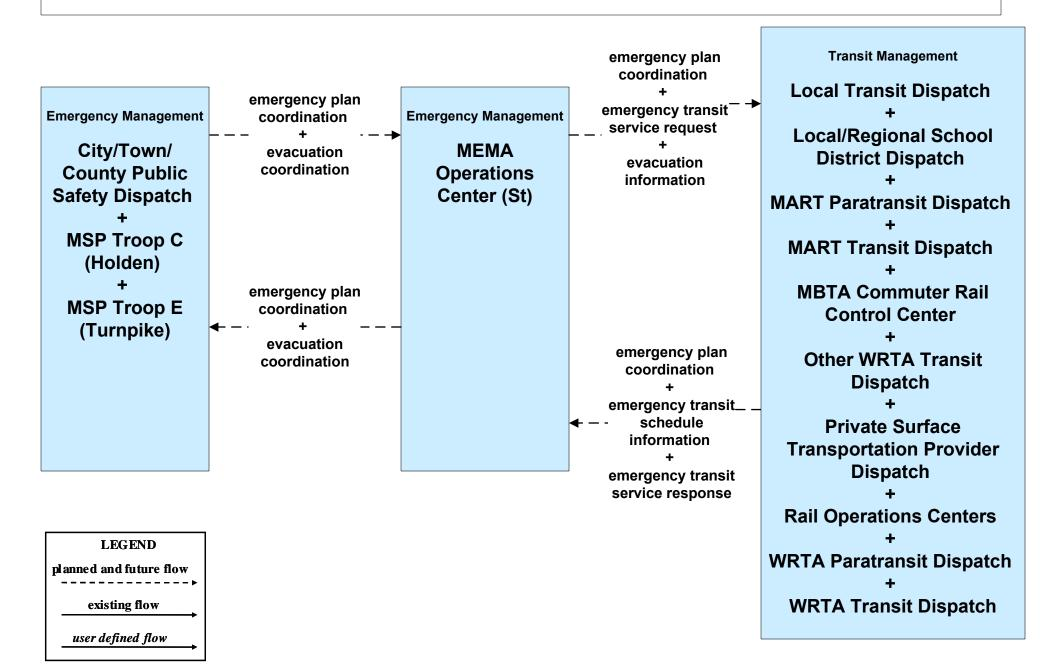
EM08 - Disaster Response City/Town/County (1 of 2) (EM to TM, EM to MCM)



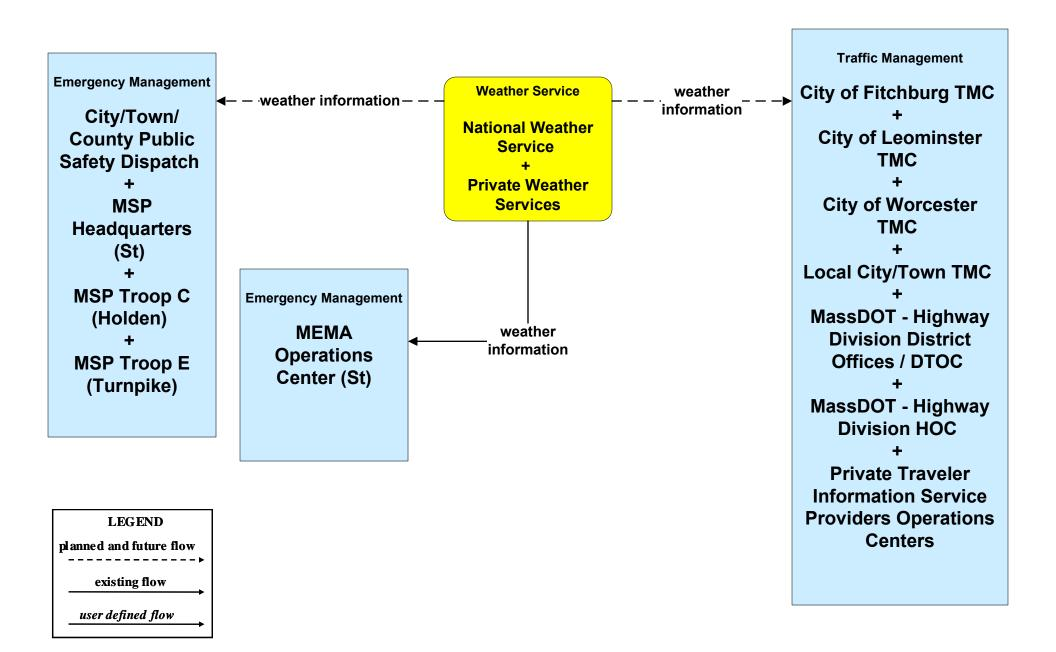
EM08 - Disaster Response City/Town/County (2 of 2) (EM to Other EM, EM to TRMS)



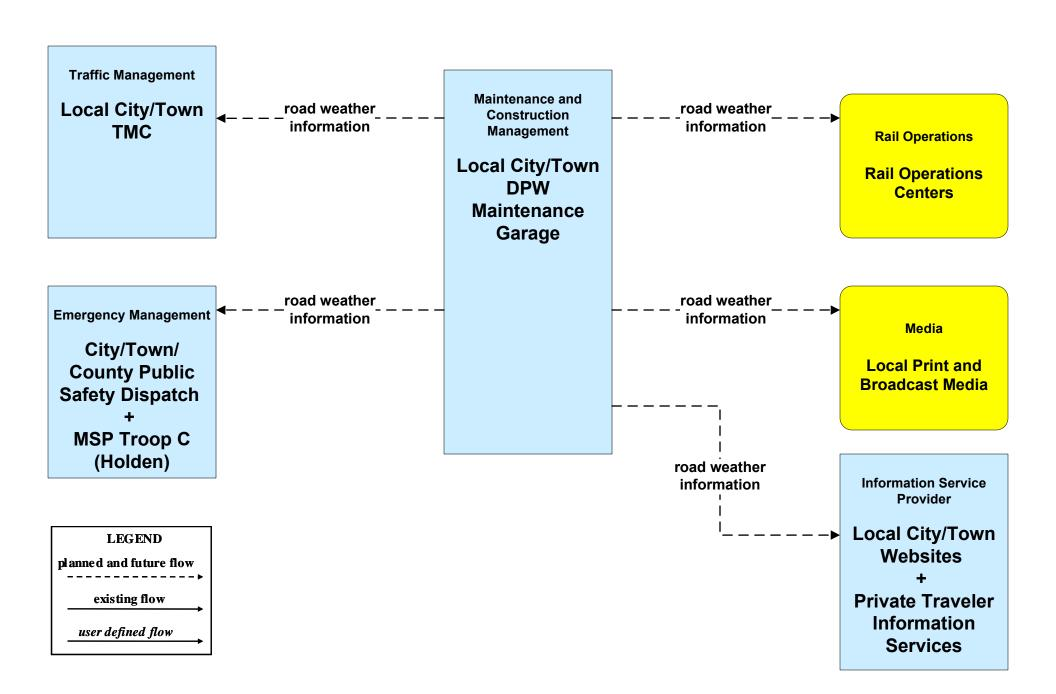
EM09 - Evacuation and Reentry Management MEMA (2 of 2) (EM to EM, EM to TRMS)



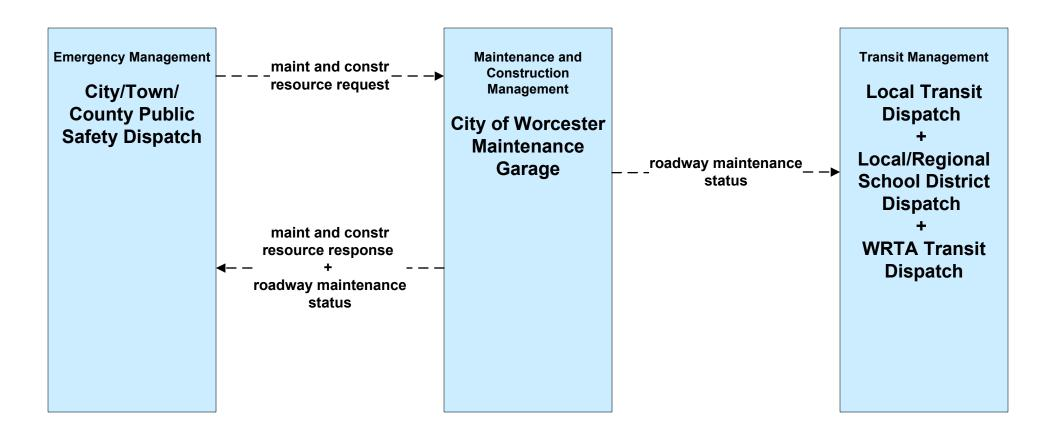
MC04 - Weather Information Processing and Distribution National Weather Service (2 of 2)

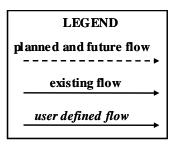


MC04 - Weather Information Processing and Distribution Local City/Town

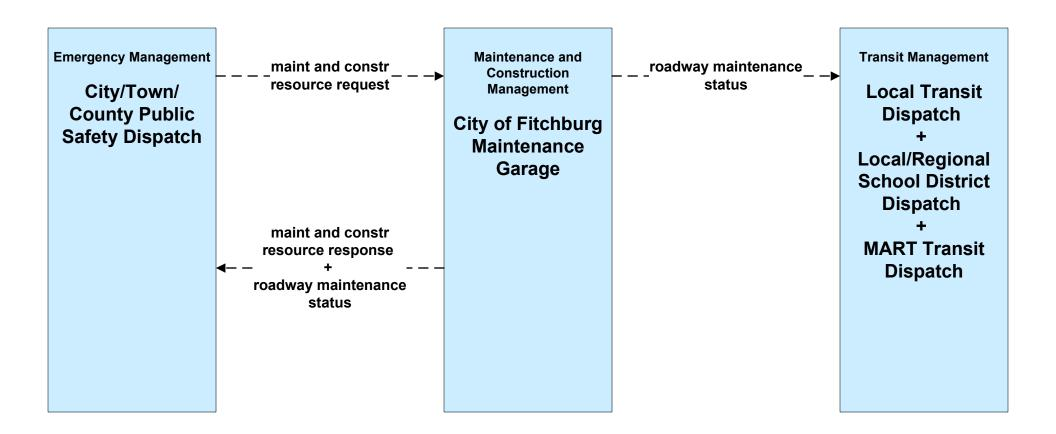


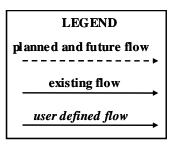
MC06 - Winter Maintenance City of Worcester (2 of 2)



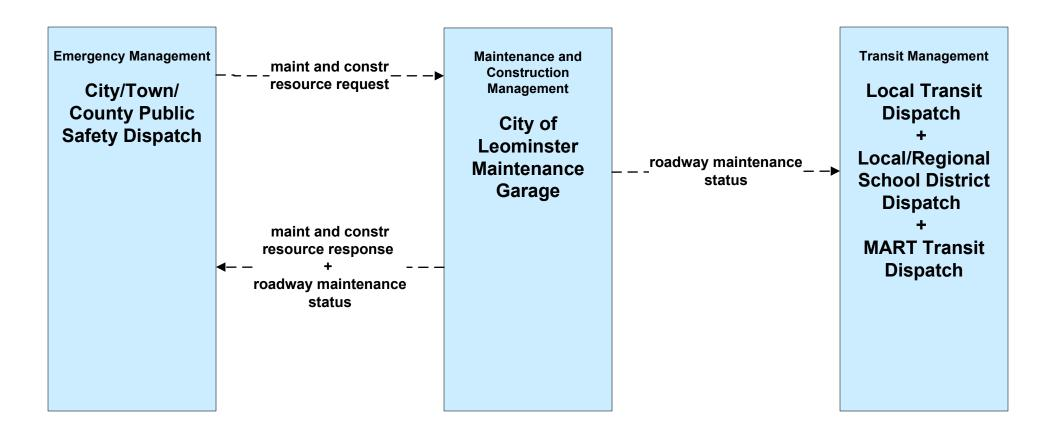



MC06 - Winter Maintenance City of Fitchburg (2 of 2)





MC06 - Winter Maintenance City of Leominster (2 of 2)





MC06 - Winter Maintenance Local City/Town (2 of 2)

